# 

# Registration Document

# for

# Bayside Post-smolt Production Facility-Bayside, NB

Charlotte County Province of New Brunswick

May 13, 2022

Prepared for: Kelly Cove Salmon Ltd. 93 Oak Haven Road Oak Haven, NB E3L 3S7

Prepared by: Sweeney International Marine Corp. 46 Milltown Blvd. St. Stephen, NB E3L 1G3 Tel: (506) 467-9014 Fax: (506) 467-9503

www.simcorp.ca

New Brunswick

Newfoundland

Nova Scotia



Sweeney International Marine Corp. SIMCorp Environmental Sciences Lab 46 Milltown Blvd. St. Stephen, NB Canada E3L 1G3 Tel: (506) 467-9014 Fax: (506) 467-9503 www.simcorp.ca

May 13, 2022 SIMCorp File #SW2017-128

Mr. Justin Chase EIA Specialist Environmental Impact Assessment Environment and Local Government PO Box 6000 Fredericton, NB E5B 5H1

Dear Mr. Chase:

### RE: Project Registration: Bayside Post-smolt Facility-Bayside, NB

Sweeney International Marine Corp. (SIMCorp) was retained by Kelly Cove Salmon Limited (KCS), a Division of Cooke Aquaculture Incorporated (CAI), to submit a registration document for the Bayside Post-smolt Facility (the Project) as required by Section 5(1) of the EIA Regulation.

Closely associated with this submitted Environmental Impact Assessment Registration (EIA #4561-3-1481) is a Water Supply Source Assessment (WSSA) that was registered with the Province in October of 2017. The WSSA EIA registration was undertaken independently from this EIA submission to determine if required groundwater resources exist on or near the proposed facility location. The determination will be addended to this document in Appendix A when completed.

The proposed project would see the construction of a state-of-the-art recirculating aquaculture system (RAS) post-smolt facility. Associated with this proposed post-smolt production facility would be two water pipeline corridors and a marine loading facility with associated infrastructure.



Eco Canada

The proposed project would allow CAI to manage a 5-year growth plan that would see the Company's harvest from its east coast marine farms rise to 65,000 MT annually.

Once you have had the opportunity to review the attached registration document, please do not hesitate to contact us to address any questions/concerns you may have.

Sincerely,

R.H. Sweeney Sr. Project Manager Sweeney International Marine Corp. SIMCorp Environmental Sciences Lab 46 Milltown Blvd. St. Stephen NB, E3L 1G3 Phone: (506) 467-9014 Fax: (506) 467-9053 Email: bsweeney@simcorp.ca



Eco Canada



#### TABLE OF CONTENTS

1.	THE PROPONENT	
	Proponent and Consultant Information	1
2.	THE UNDERTAKING	3
	2.1 Name of the Undertaking	3
	2.2 Project Overview	3
	2.3 Purpose/Need/Rationale for the Undertaking	3
	2.4 Project Location	
	2.5 Siting Considerations	
	2.6 Bayside Post-smolt Facility	6
	2.6.1 Land-based Rearing Facility and Associated Infrastructure	6
	2.6.2 Fresh and Brackish Groundwater Pipelines and Associated Infrastructure	.15
	2.6.3 Marine Fish Transfer System and Associated Infrastructure	. 16
	2.6.4 Marine Pipelines and Associated Infrastructure	
	2.7 Operation and Maintenance	
	2.8 Future Modifications, Extensions, or Abandonment	21
	2.9 Accidents and Malfunctions	
	2.10 Project Related Reports	
3.	DESCRIPTION OF EXISTING ENVIRONMENT	. 22
	3.1 Atmospheric Environment	
	3.1.1 Weather and Climate	
	3.1.2 Air Quality	
	3.1.3 Ambient Sound	
	3.2 Aquatic Environment	
	3.2.1 Wetlands	
	3.2.2 Watercourses/Surface Water – Freshwater Fish Habitat	
	3.2.3 Groundwater Resources/Wellfield Description	
	3.2.4 Marine Description - Fish and Fish Habitat	
	3.3 Terrestrial Environment	
	3.3.1 Geology/Hydrogeology	
	3.3.2 Environmentally Significant Areas	
	3.3.3 Vegetation	
	3.3.4 Wildlife and Wildlife Habitat	
	3.4 Heritage and Archaeological Resources	
	3.4.1 Summary of Archaeological Fieldwork – 2019	
	3.4.2 Summary of Archaeological Fieldwork – 2021	
	3.4.3 Summary of Archaeological Field Work 2022	
	3.4.4 Scope of Work for Archaeological work for 2022 – Colbr	
	3.5 Socio-Economic Environment	
	3.5.1 Population and Labour Force	
	3.5.2 Existing and Historic Land Use	.35



	3.5.3 Proximal Project Receptors	36
	3.5.4 First Nations	
	3.5.5 Recreation and Tourism	36
	3.5.6 Commercial, Recreational and Aboriginal Fisheries	37
4.		
	4.1 Valued Environmental Components (VECs)/Valued Socio-Economic Components (VSCs)	38
	4.2 Project Activities	
	4.3 VECs/VSCs/Project Activity Interactions	
5.		
	5.1 Methodology	41
	5.2 Terrestrial Environment	
	5.2 Atmospheric Environment (Noise and Air Quality)	42
	5.3 Biological Environment	
	5.3 Water Resources	
	5.4 Socio-economic Environment	.48
6.	PUBLIC CONSULTATION	48
7.	APPROVAL OF THE PROJECT	. 51
8.	CONCLUSION	. 52
9.	REFERENCES	. 53
1	). DRAWINGS	56

#### LIST OF FIGURES

Figure 1 Project Location	4
Figure 2 Estimated Facility Feed Rate as a Function of Time	
Figure 3 Example of 150 ft Loading Barge	17
Figure 4 Typical loading barge mooring layout	18
Figure 5 Example concrete pipe weight model	19
Figure 6 Effluent pipeline concept	20

# LIST OF TABLES

Table 1 Property Location Information	5
Table 2 Facility Building Descriptions & GPS Coordinates	6
Table 3 Potable Water Supply Summary	
Table 4 Nature Preserves	27
Table 5 Protected Natural Areas	27
Table 6 Summary of Habitat Types and Percent Cover	29
Table 7 Population in the St. Croix Parish Census Subdivision and Charlotte County	33
Table 8 Age Distribution in the St. Croix Parish Census Subdivision and Charlotte County	
Table 9 Median Dwelling Value and Individual Income	34



Table 10 Labour Force by Industry in St. Croix Parish, Charlotte County and New Brunswick	35
Table 11 Pathway Analysis - VECs and VSCs	40
Table 12 VEC-Topography and Drainage	41
Table 13 VEC- Air Quality and Ambient Noise	42
Table 14 VEC-Migratory Birds	43
Table 15 VEC-Wildlife and Habitat	43
Table 16 VEC-Fish and Fish Habitat	44
Table 17 VEC-Species at Risk	45
Table 18 VEC-Flora	45
Table 19 VEC-Groundwater Resources	46
Table 20 VEC-Surface Water Resources	47
Table 21 VSC- Local Economy	48

#### DRAWINGS/SCHEMATICS/PLANS

Sheet L-1: Map - Project Area Sheet L-2: Map - Project Site Sheet L-3: Map - Wells 9 to 13 Sheet L-4: Map - Initial Dilution Zone Sheet FS-1: Process Flow - New Water Treat. Sheet FS-2: Process Flow - Rearing Systems Sheet FS-3: Process Flow – Shipping Systems Sheet FS-4: Process Flow - Effluent Sheet FS-5: TSS & Nutrient Pathways Sheet SK103: Level 2.0 to 2.3 Sheet SK201: Elevations Sheet SK902: Rendered Building Section Sheet SK905: Rendered Post Smolt Tanks Sheet SK301: EW Sections Sheet SK303: NS Sections Sheet D-30: Building 3 – Plans & Section

### LIST OF APPENDICES

- Appendix A: Water Supply Source Assessment
- Appendix B: EDO Report
- Appendix C: Exemption Application
- Appendix D: Fish Transfer System
- Appendix E: Integrated Contingency Plan and WMP
- Appendix F: Bird, Plant and Wetland Surveys
- Appendix G: Marine Environment Report
- Appendix H: Archaeology Reports





# LIST OF ACRONYMS

DFO	Department of Fisheries and Oceans		
EIA	Environmental Impact Assessment		
NBDAAF	New Brunswick Department of Agriculture, Aquaculture and Fisheries		
NBDELG	New Brunswick Department of Environment and Local Government		
RAS	Recirculating Aquaculture System		
PBS	Performance Based Standards		
PID	Parcel Identifier		
TSS	Total Suspended Solids		
WTS	Wastewater Treatment System		
SOCI	Species of Conservation Interest		
EC	Environment Canada		
RDC	Regional Development Corporation		
NB NRED	New Brunswick Department of Natural Resources and Energy Development		
SARA	Species at Risk Act		
NB SAR	New Brunswick Species at Risk		
COSEWIC	Committee on the Status of Endangered Wild in Canada		
ACCDC	Atlantic Canada Conservation Data Centre		
S-Rank	Subnational Rank		
KCS	Kelly Cove Salmon Ltd.		
CAI	Cooke Aquaculture Inc.		
WSSA	Water Supply Source Assessment		
WAWA	Watercourse and Wetland Alteration		
BPF	Bayside Post-smolt Facility		
VEC	Valued Environmental Component		
VSC	Valued Socio-economic Component		
FCR	Feed Conversion Ratio		
WMP	Waste Management Plan		
ICP	Integrated Contingency Plan		
MARI	Maritime Archaeological Resource Index		
AIA	Archaeological Impact Assessment		
RoW	Right of Way		
SAP	Site Alteration Permit		
EDO	Effluent Discharge Objectives		
WDO	Water Quality Objectives		



# 1. THE PROPONENT

Cooke Aquaculture Inc. (CAI) is a vertically integrated aquaculture corporation based in Blacks Harbour, New Brunswick, Canada with salmon farming operations in Atlantic Canada, the United States, Chile, and Scotland. The Cooke family group of companies began with Cooke Aquaculture, which was established in 1985 as Kelly Cove Salmon (KCS) by Gifford, Michael, and Glenn Cooke. Through KCS, CAI operates several land-based salmon hatcheries in Charlotte County, NB. CAI plans to construct a "post-smolt" or "large-smolt" production facility in the Champlain Industrial Park in Bayside, New Brunswick. This proposed aquaculture facility will use advanced recirculating aquaculture system (RAS) technology to reduce new water requirements. The proposed system will have a capacity to produce 2,000 MT of "large-smolt" salmon at 300+ grams.

### Proponent and Consultant Information

Contact Information for the proponent and consultants are as follows:

<u>Proponent</u> Kelly Cove Salmon Ltd. a division of Cooke Aquaculture Inc.

Proponent Contact: Mr. Mitchell Dickie Project Manager for Freshwater Systems

Address: 669 Main Street Black Harbour, NB E5K 1K1

Phone: (506) 755-5282

Email: mitchell.dickie@cookeagua.com



Project Consultant Sweeney International Marine Corp. (SIMCorp)

# **Consultant Contact:**

Tara Daggett, M.Sc. Senior Marine Environmental Biologist

## Address:

46 Milltown Blvd. St. Stephen NB E3L 1G3

Phone: (902) 838-5180 Fax: (506) 467-9503

Email: tdaggett@simcorp.ca

Engineering Consultant Sorensen Engineering Limited

# Consultant Contact:

Marc Sorensen, BSc., P.Eng. President

# Address:

134 Carleton Street Saint Andrews NB E5B 1N9

Phone: (506) 529-8907

Email: marc@soreng.ca



# 2. THE UNDERTAKING

# 2.1 Name of the Undertaking

Post-smolt Production Facility - Bayside, NB. (the Project).

# 2.2 Project Overview

Kelly Cove Salmon Limited (KCS) is proposing to construct a post-smolt facility in the Champlain Industrial Park at Bayside, NB. The plans include the construction of low water change, brackish, state-of-the-art Recirculating Aquaculture Systems (RAS) and associated infrastructure, to rear postsmolt salmon on land. Along with this proposed post-smolt production facility and included in the scope of this environmental assessment are two proposed water pipeline corridors, a marine fish transfer system with associated infrastructure and marine pipelines and associated infrastructure. A water supply source assessment (WSSA), whose EIA (EIA #4561-3-1481) was registered in 2017 and is currently being completed, the EIA determination will be addended to this submission under Appendix A.

It is proposed that smolt will enter this facility where they will remain until they are 300+ grams. When fish are ready for stocking, the large smolts will be loaded directly on well boats and taken to saltwater farming pens.

### 2.3 Purpose/Need/Rationale for the Undertaking

The rationale for the Project is the need for CAI to manage a 5-year growth plan that would see the Company's harvest from its east coast marine farms rise to 65,000 MT annually. To achieve this objective, CAI is looking to increase the average smolt size and implement a managed sustainable increase in numbers. With the need to increase annual production, there is a requirement to increase the land-based capacity and production, which can only be achieved by increasing the Company's physical capacity through the development of new and additional facilities.

To increase the average smolt size, CAI's plan is to establish new, large post-smolt units in New Brunswick (Bayside) to complement the facility currently in development in Nova Scotia. These units, such as at the proposed Bayside facility, are best situated close to saltwater access for improved shipping and logistics. These new purpose-built units will use modern RAS technology, which requires low volumes of new water, large tanks, and intensive effluent treatment (including sludge de-watering).

Fish will be required to grow to 300-g+ smolt. In turn, the grow-out period in these post-smolt units will significantly shorten the time fish spend in sea cages before harvest and allow the company to achieve its harvest production targets. This reduced time in salt water will also allow a much easier way to manage biological and environmental challenges like sea lice, severe environmental conditions, and disease.



The Project was initially conceived in 2017 as a freshwater facility that would produce large smolts. Since then, the proponent has determined producing large post-smolts in brackish systems, is more favorable. The Project has therefore evolved from a freshwater facility to a brackish one, which will be primarily supplied water from non-potable sources.

### 2.4 Project Location

The proposed Bayside Post-smolt Facility (BPF) will be located on Champlain Drive off Route 127 in Bayside, Charlotte County, NB. The proposed facility location is within Champlain Industrial Park

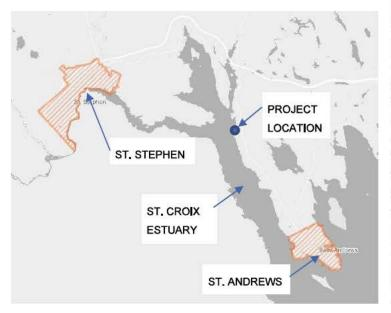


Figure 1 Project Location

located 12 km northeast of St. Andrews, NB (see Drawings: Sheet L-1 and Figure 1). The proposed facility will be located on PID 15166184. Some groundwater sources will be located on the same PID as the facility, while other sources will be located nearby on PID's as indicated in Table 1. The water from the off-site PID's will be transferred to the facility via pipelines (see Section 2.6.2). Also associated with the facility will be a marine fish transfer system located in front of PID 15166184. Domestic wastewater will be transferred by a new pipeline to the existing industrial park treatment facility at PID 15177496. Domestic water will be supplied from the Champlain Industrial Park, which currently passes the entrance to the property.



Table 1 Property Location Informat	tion
------------------------------------	------

Site Name	Bayside Post-smolt Facility
Civic Address	Champlain Drive, Champlain Industrial Park (facility), Chamcook No.
	3 Rd. (groundwater infrastructure)
PID(s)	15166184 (facility) – CAI Owned
	01235522 (fresh groundwater infrastructure) - owned by RDC
	01235118 (fresh groundwater infrastructure) - privately owned
	01235100 (fresh groundwater infrastructure) - owned by RDC
	15211949 (fresh groundwater infrastructure) - owned by RDC
	15068919 (brackish groundwater infrastructure) - privately owned
	15177496 (domestic wastewater) - owned by RDC
Community	Bayside, NB
County	Charlotte County
1:50 000 Topographic Map #	21G03 Edition 3 UTM Zone 19T
	45.151897, -67.135418 (facility),
GPS Coordinate Reference	45.156936, -67.119456 (fresh groundwater infrastructure),
	45.152287, -67.137078 (brackish groundwater infrastructure)

#### 2.5 Siting Considerations

There are limited opportunities for new land-based facilities in Atlantic Canada and particularly New Brunswick. Many factors were considered to choose an appropriate and strategic location for the proposed facility including:

- The proximity to a source of smolt (Johnson Lake Facility is approximately 45 km away).
- The proximity to Cooke Aquaculture owned saltwater grow-out sites
- The proximity to saltwater access for transport of fish to the saltwater grow-out sites
- Adequate local source of groundwater for the facility (determined by a WSSA registered in 2017, EIA #4561-3-1481)
- Availability of land in a designated industrial park (Champlain Industrial Park) with its associated amenities such as the availability of potable water for domestic use and a sewage treatment facility.
- · Proximity to a workforce familiar with aquaculture operations.



# 2.6 Bayside Post-smolt Facility

The proposed Bayside post-smolt project includes four main components: (1) the land-based rearing facility and associated infrastructure, (2) the fresh and brackish groundwater pipelines and associated infrastructure, (3) the marine fish transfer system and associated infrastructure, and (4) the marine pipelines and associated infrastructure.

# 2.6.1 Land-based Rearing Facility and Associated Infrastructure

As discussed in Section 2.4 and summarized in Table 1, the location for the proposed facility is in the Champlain Industrial Park. The facility includes new water-treatment systems, land-based rearing systems, fish shipping systems, and effluent treatment system. The buildings included in the facility are summarized in Table 2.

### Table 2 Facility Building Descriptions & GPS Coordinates

Building No.	Description	GPS Coordinates
1	Main Facility	45.15201876, -67.13529455
2	Salt & Brackish Water Treatments and Storages, Temperature Recovery & Discharge Filtration	45.15157208, -67.13604447
3	Saltwater In-take Building	45.15140108, -67.13692361
4	Fresh Water Treatment and Storage	45.15186651, -67.13437886

# Building 1

This is the main building of the facility and will house the RAS systems, shipping systems, electrical distribution, temperature control, oxygen generation, ozone generation, feed storage and distribution, chemical storage and distribution, and the staff areas. It will be approximately 112.3 m long x 80 m wide, 8,984 m<sup>2</sup>. At the east end, close to 4 m of material is planned to be excavated. The depth of excavation will reduce across the length of the building towards the estuary, creating a building pad. This is illustrated in Drawings: Sheet L-2.

The building will be an insulated steel structure with metal cladding and roofing.

Conceptual architecture drawings illustrate the building in Drawings: Sheets SK103, SK201, SK902, SK905, SK301 and SK303.

### **Building 2**

This building will house the saltwater and brackish-water treatment systems and storage. Raw, salt water from the estuary and brackish water from wells 1A, 1B, and 1C will be pumped to this building. The building will also house a reverse osmosis process that will produce deionized fresh water from treated salt water and store it.



The polishing filtration component of the effluent treatment system will be in Building 2. All RAS effluent from the facility will pass through final microscreen drum filtration. After drum filtration, there will be take-offs for temperature recovery heat exchangers, providing operators the option of recovering heat/cooling from the discharge water to minimize heating and cooling requirements. The building will be approximately 29 m long and 13.5 m wide, 392 m<sup>2</sup>. The saltwater storage tank may require an excavation of up to 3.5 m.

It will be an insulated steel structure with metal cladding and roofing.

### Building 3

This building will house the saltwater in-take pumps, the priming system for the saltwater in-take pipelines, and the associated monitoring and controls. The building is expected to have an overall footprint of less than 6.5 m x 9.5 m, 62 m<sup>2</sup>. This is illustrated in Drawings: Sheet L-2.

The building will be an insulated steel structure with metal cladding and roofing. A preliminary layout of the building is included in Drawings: D-30.

Inside Building 3 will be a drywell for the saltwater in-take pumps. At high tide, the pumps will be below the estuary water level. At low tide, the pumps will be approximately 4 m above the estuary water level. The elevation of the pumps is dictated by their finite ability to draw water above their source.

Installing the pumps at this elevation will require excavation of the foreshore. The excavation is expected to have a footprint of approximately 7 m x 7 m, 49 m<sup>2</sup> and be approximately 4 m deep. Following construction, outside of the drywell would be backfilled as part of the rock-infill structure.

Since the suction pipes will be installed below the existing foreshore surface, a channel will be excavated from Building 3 to the breakout point, starting at approximately 4 m deep and tapering to existing grade. The channel will be approximately 2 m wide.

### Building 4

This building will house the freshwater storage tank. Water from wells 3, 5, 9, and 12 will be pumped to this tank for storage. The footprint of the building will be approximately 17 m x 12.7 m, 216 m<sup>2</sup>. This is illustrated in Drawings: Sheet L-2.

The building will be an insulated steel structure with metal cladding and roofing.

### Below Grade Corridor

Several services will pass from Buildings 1, 2, and 3 down to the fish loading barge. This includes power and communications from Building 1 to Buildings 2 and 3 and the fish loading barge. It will include the (4) pipelines associated with the fish transfer system, the raw saltwater pipeline, the discharge pipeline and the natural material return pipeline. Finally, efficient access is required for staff from the fish loading barge to the shipping systems.

To accommodate this, a below grade corridor, or passageway, will be constructed between Buildings 1, 2, and 3. The intent is to install a ceiling over the corridor and back-fill the route after construction, restoring the conditions at grade. The corridor will be approximately 2.5 m wide. The depth from grade



to floor level will vary. The corridor will be horizontal from Building 1 to 2, then will continuously slope down to Building 3. The corridor will pass below the access road to Well 1A north of Wells 2 and 2A. This is illustrated in Drawings: sheet L-2.

### 2.6.1.1 New Water Treatment

The facility requires a combination of brackish water, salt water, and fresh water for operation; each source requires treatment to ensure constant, disinfected new water for the facility. A process flow schematic of the treatment processes is shown in Drawing: Sheet FS-1.

#### Brackish Water

Brackish water is sourced from wells on the project site (PID 15166184) and the adjacent property (PID 15068919), which is privately owned. Sustainable groundwater withdrawal rates are currently being established through Water Supply Source Assessments in EIA Registration #4561-3-1481, however, the treatment process will remain the same regardless of flow rate.

Brackish water will enter Building 2 and undergo sand filtration to remove particulates including TOC prior to disinfection and storage. The water used for backwashing the sand-filtration units will be sourced from the treated brackish-water storage tank. Natural materials captured through the filtration processes will be returned to the St. Croix Estuary below the low-water mark as shown in Drawings: Sheet L-2.

#### Salt Water

Salt water is sourced from the adjacent St. Croix Estuary via two saltwater intakes as shown in Drawings: Sheet L-2. The saltwater intakes, described in more detail in section 2.6.4, will include exclusion screens, sized to prevent fish impingement, and will be covered by 9 m of water at low tide. They are a similar design to those used at the Saint Andrews Biological Station (SABS) and the Huntsman Marine Science Center (HMSC).

Pumps will be installed in the saltwater pumphouse (Building 3) and will pump seawater into Building 2 for treatment. Two levels of filtration are required to ensure optimal water quality for disinfection prior to use in the facility. Natural materials captured through the filtration processes will be returned to the St. Croix Estuary below the low-water mark as shown in drawing L-2 (Drawings: Sheet L-2).

Following disinfection, the incoming water will have the option to pass through a temperature recovery heat exchanger with the effluent water to minimize temperature differences between the effluent water and receiving water and reduce overall heating and cooling requirements of the facility's temperature control system. The heat exchanger will feature chemical cleaning in place (CIP) to minimize the frequency of offline cleaning.

A reverse osmosis system will be installed to desalinate salt water from the St. Croix Estuary to provide fresh water for the facility, stored in an RO water storage tank, this water will be used to manipulate the salinity of the rearing system.

The secondary filtration process and the reverse osmosis system are membrane filtration processes which will use a combination of backflushing and backflushing with chemical cleaning in place (CIP) to ensure optimal performance. Frequency of backwashes and CIP will be regulated based on transmembrane pressure (TMP).



CIP backwash methods will include cycling through the membrane a strong base (sodium hydroxide, NaOH) followed by a strong acid (hydrochloric acid, HCI). The backwash from the two steps will be collected in a common neutralization tank and the pH will be neutralized using HCI and NaOH prior to discharge.

# Fresh Water

Fresh water is sourced from wells on the project site (PID 15166184) and a nearby property (PID 1235522), owned by the Regional Development Corporation (RDC). Groundwater sourced from these wells is expected to be of good quality and will only require disinfection prior to use in the facility. Sustainable water withdrawal is currently being established through Water Supply Source Assessments as part of EIA Registration #4561-3-1481.

Fresh water will be disinfected with UV and stored in a holding tank within Building 4.

# 2.6.1.2 Recirculating Aquaculture Systems (RAS) Description

Various water treatment technologies have been implemented in land-based aquaculture over the past several decades. This has taken the industry from flow-through, or single-pass, systems to modern recirculating aquaculture systems (RAS); reducing the new water required per kilogram of feed offered from greater than 10,000 L to 300 L. While these land-based systems have historically been used for early life stages of Atlantic salmon, from egg to 50 - 60 g, the advancements in technology have allowed extended growing periods on land to greater than 150 g.

Kelly Cove Salmon (KCS) has continually adopted and implemented new technologies and strategies to produce Atlantic salmon in sustainable ways. Given the local climate, KCS is expanding their landbased sector with the Bayside Post Smolt Facility to grow fish larger on land, reducing the time they spend at sea.

The proposed post smolt facility will rear Atlantic salmon to > 300 g in brackish water in 4 post smolt RAS. The facility will also include 2 Shipping RAS, for holding fish prior to transfer, and a Fish Transfer System (Section 2.6.3), for transferring the fish onto well boats. The RAS will all be within Building 1.

### Post-Smolt RAS Description

The RAS, as illustrated in drawing FS-2 (Drawings: Sheet FS-2), include primary solids removal, carbon dioxide stripping, ammonia conversion (metabolic by-product removal), ozone treatment, and oxygen transfer. This is the most common form of RAS and can be found through-out the aquaculture industry. In these systems, the new water (added at 300 L new water/kg<sub>FEED</sub>) is added to dilute the concentration of nitrate, which typically reaches concentrations of up to 150 mg/L. Following is a description of each component:

**Primary Solids removal** in the RAS systems will be completed using microscreen drum filters with 60  $\mu$ m screen openings. The drum filters will be automated based on a pre-defined pressure drop across the filter. The waste stream of captured solids that is generated, will be sent to solids treatment (see section 2.6.1.3).

**Ammonia-nitrogen**, excreted by the salmon, will be converted to nitrate through nitrification in static biofilters. The static bio-filters will also capture fine solids, which pass through drum filtration. Periodically, the static filters will be backwashed, sending the captured solids to solids treatment.



**Ozone** will be continuously dosed, based on feed rate, to control the accumulation of dissolved constituents and fine solids and to maintain water clarity.

**Carbon Dioxide Stripping** will be attained by crossflow aeration of the recirculating flow. This energy-efficient process will ensure gases such as carbon dioxide, oxygen, and nitrogen are returned to their natural saturated concentrations.

**Oxygenation** will be completed as the recirculated water travels back to the rearing tanks, ensuring there is sufficient oxygen in the stream to maintain oxygen saturation in the rearing tanks.

**pH** will be controlled using sodium hydroxide (NaOH) which will be automatically dosed to maintain a consistent pH in the rearing tanks.

#### Shipping RAS Description

The shipping systems are simplified RAS, designed to hold fish prior to transfer and include primary solids removal, ammonia conversion (metabolic by-product removal), carbon dioxide stripping, and oxygen transfer. In emergency situations, such as a delay in shipping, the fish held in the shipping system may require maintenance feeding. New water will be added to maintain water quality. Following is a description of each component:

**Primary Solids removal** in the RAS systems will be completed using microscreen drum filters with 60  $\mu$ m screen openings. The drum filters will be automated based on a pre-defined pressure drop across the filter. The waste stream of captured solids that is generated, will be sent to solids treatment (see section 2.6.1.3).

**Ammonia-nitrogen**, excreted by the salmon, will be converted to nitrate through nitrification in moving bed biofilters.

**Carbon Dioxide Stripping** will be attained by crossflow aeration of the recirculating flow. This energy-efficient process will ensure gases such as carbon dioxide, oxygen and nitrogen are returned to their natural, saturated concentrations.

**Oxygenation** will be completed as the recirculated water travels back to the rearing tanks, ensuring there is sufficient oxygen in the stream to maintain oxygen saturation in the rearing tanks.

**pH** will be controlled using sodium hydroxide (NaOH), which will be automatically dosed to maintain a consistent pH in the rearing tanks.

### 2.6.1.3 Effluent Treatment System Description

This facility will be equipped with a modern effluent-treatment system, which will treat effluent from the 4 Post-Smolt RAS and 2 Shipping RAS described above. The facility produces two effluent streams: (1) a solids stream, which contains over 99% of the solids from the facility, and (2) an overflow stream which is equivalent to the water quality supplied to the rearing tanks.



### Nutrient Pathway

The water usage of RAS is based on the feed offered to the system. This means the nutrient concentrations of the effluent are relatively stable, while the flow rate varies over a production cycle. As previously mentioned, the facility is planned to complete two production cycles annually. The annual variation in feed offered is illustrated in Figure 2. The figure illustrates the facility will be close to peak feed offering twice a year, for periods close to 5 weeks during spring and fall. These are the periods modelled when establishing the Effluent Discharge Objectives (EDOs). The annual average feed offered is 6,800 kg/day or 57% of the peak.

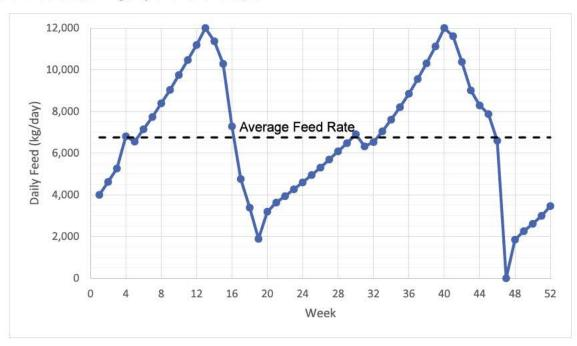


Figure 2 Estimated Facility Feed Rate as a Function of Time

The nutrient-flow schematic (Drawings: FS-5) illustrates the nutrient pathway for the facility. The schematic illustrates how the phosphorous and nitrogen are removed from the systems and how much of each nutrient is retained by the fish, sent for disposal, and discharged to the receiving waters. The percentages shown are percentages of the nutrients initially present in the feed.

The RAS operate in pseudo-steady state in which equilibrium is reached for a given constant feeding rate. Any nutrients entering the system in the feed must be either retained by the fish or removed from the system through mechanical, biological, or chemical means. The fish retain 24% of the phosphorous and 23% of the nitrogen in the feed. The rest is excreted as particulate matter or dissolved nutrients. The majority of these excreted nutrients are captured in the effluent treatment processes and the remainder is discharged.



# Effluent Discharge Objectives (EDOs)

As part of the new Environmental Management Plan under development by the staff at DELG, facilities with discharge to marine or estuarine waters are instructed to establish Water Quality Objectives (WQOs) which will then be used to create site-specific Effluent Discharge Objectives (EDOs). The establishment of these EDOs is described in detail in Appendix B.

To ensure EDOs are met, the facility effluent treatment system will highlight solids capture, wherein a large portion of the nutrients are concentrated. The overall process is shown on drawing FS-4 (Drawings: Sheet FS-4) and includes two major components: (1) solids treatment and (2) polishing treatment.

# Solids Treatment

The solids stream, originating from drum-filter backwash and static biofilter cleanings in the RAS systems, will be pumped to a waste buffer tank (e.g., equalization tank) located in the east end of Building 1. This tank will homogenize the effluent and allow for a consistent treatment rate. From the buffer tank, effluent will undergo chemical coagulation and flocculation, to precipitate phosphorous and conglomerate the solids. The solids will then be separated from the stream and thickened. This will result in a clarified water stream low in TSS and phosphorus.

The thickened solids will be sent to a separate storage tank from which solids will be pumped through a dewatering centrifuge and thickened to 25% solids content. Dewatering supernatant will be returned to the waste buffer tank for retreatment. The dewatered solids will be conveyed to a roll-off container.

The rate at which roll-off containers are filled will vary with production. When the facility is initially stocked, it will produce a roll-off container of dewatered solids approximately weekly. This frequency will increase over the production cycle to several roll-off containers a week.

The solids will be disposed of in an approved manner to either a composting facility or landfill.

### Polishing Treatment

The clarified water stream from solids treatment will combine with the overflow water stream from the facility's RAS and pass-through polishing filters, with 60 µm mesh screen, located in Building 2. Backwash from the polishing filters will be returned to the waste buffer tank of the solids treatment system in Building 1 for retreatment.

Treated effluent will be discharged to the receiving water via effluent pipelines, which is described in more detail in Section 2.6.4.2.

A summary of the nutrient pathways which show nutrients captured by the effluent treatment system is shown in drawing FS-5 (Drawings: Sheet FS-5).

# 2.6.1.4 Chemical Storage

Chemicals used on site will be limited to those required in the RAS, water treatment, and effluent.



The RAS will use caustic soda (NaOH) to control pH in the systems. KCS has health and safety protocols developed for mixing and storing NaOH which include appropriate PPE and 100% containment around each liquid storage container. In the event of a spill, caustic will be neutralized, and the neutralized fluid will be sent to the floor drain holding tank.

Biosecurity is a crucial aspect of land-based aquaculture systems, including disinfection of equipment that enters the facility and foot baths at key junctures within the facility. This disinfection will be accomplished using Virkon Aquatic. Spent Virkon will be held in the floor drain storage tank and disposed of periodically.

Effluent treatment will use a multivalent metal salt coagulant (poly-aluminum chloride, PAC) and an emulsion polymer flocculant to effectively remove solids from the effluent stream and thicken into a high solids content sludge for disposal. These chemicals are commonly used in water-treatment facilities across many industries.

Water treatment will use a strong base (caustic soda, NaOH) and a strong acid (HCI).

### 2.6.1.5 Domestic Services

The facility's domestic services will include a potable water supply, floor drain storage, and domestic sewerage.

#### Potable Water Supply

The facility will use the potable water supply available from the industrial park for domestic water supply, preparation of sodium hydroxide solution for pH control in the systems, and preparation of flocculant for the effluent treatment system. A summary of expected usage is shown below:

#### **Table 3 Potable Water Supply Summary**

Expected Potable Water Use (m <sup>3</sup> /day)	Comments
1.13 m³/day	Based on 75 LPD per employee @ 15 employees*
N/A	4.5 m <sup>3</sup> /h (20 gpm) per emergency shower
13.6 m³/day	At Peak
108 m³/day	At Peak
	(m³/day) 1.13 m³/day N/A 13.6 m³/day

TOTAL 122.7 m<sup>3</sup>/day

\*Appendix D, New Brunswick Technical Guideline for On-site Sewage Disposal Systems

### Floor Drain Storage

Floor drains from the facility will be collected in a floor-drain storage tank on site, which will be emptied periodically.



# Domestic Sewerage

Domestic sewerage generated on site will flow by gravity to Lifting Station 1, which will be adjacent to the west end of Building 1 and will have duplex grinder pumps installed. Only domestic sewerage will be plumbed to Lifting Station 1. From Lifting Station 1, the sewerage, will be pumped up to Man Hole 1, which will be located within the DTI right-of-way for Champlain Drive. From Man Hole 1, the sewerage will gravity flow to Lifting Station 2, which will be within the DTI right-of-way for Champlain Drive and adjacent to PID 15177496. From Lifting Station 2, the sewerage will be pumped into the existing industrial park treatment facility. This is illustrated on drawing L-1.

# 2.6.1.6 Liquid Oxygen, Oxygen Generation and Ozone Generation

The oxygen demand of the facility will steadily increase over the duration of each production cycle. Oxygen will be transferred into the RAS water, to replenish that used by the post-smolts, and will be used in the production of ozone gas.

Two types of oxygen will be used on site, liquid oxygen (LOX) and generated oxygen. LOX will be used for approximately half of the overall demand. Since LOX can be used during a total power outage, a minimum amount of LOX will always be maintained on-site. To accommodate the resultant usage and risk management, the proponent will install (2) 6,000 gal LOX storage tanks. Air Liquide will supply and install the LOX infrastructure.

Additionally, there will be modular oxygen generation within Building 1 to supplement the LOX. Generated oxygen can contain a higher concentration of nitrogen, compared to LOX, which makes it more suitable for ozone generation. Therefore, the generated oxygen will primarily be used for ozone generation, while supplementing the RAS during peak production.

Ozone is used in RAS systems to optimize the water quality, which helps maintain good fish health and stable RAS conditions. The ozone demand of the facility will increase over the duration of each production cycle, similar to oxygen. The ozone used within the facility will be generated within Building 1, by modular ozone generators with redundancy. The generators will be stored in a well-ventilated room with appropriate ozone in air monitors for health and safety. Ozone will not be stored as it is a highly reactive compound with a relatively short half-life.

In each RAS, a side stream will be utilized to dose at least 14 g of ozone per kg of feed offered, to maintain water quality. The generated ozone will be up to 13 wt%. The side-stream ozone system will be engineered to ensure no residual leaves the contactor and there will be monitoring in place for verification. Any off gas will be vented outside the building. Air monitoring equipment will be in place adjacent to the ozone generators, throughout the distribution system, and adjacent to injectors to pre-emptively alert staff to elevated ozone levels and to deactivate the ozone generators. Ozone compatible materials will be used through the ozone system.

# 2.6.1.7 Emergency Generators & Fuel Storage

Four 1,500 kW generators are planned to be installed, each with a dedicated 28,400 L subbase fuel tank. Three generators will be required during an outage, the fourth installed unit is to provide redundancy, for servicing and failures. Additionally, connections will be installed to allow a fifth mobile generator to be connected if a unit is offline. All subbase fuel tanks will be installed by a licenced



installer and will be anchored to a concrete pad. The generators and fuel tanks will be installed in a secure area that is set back more than 50 m from the top of bank.

# 2.6.1.8 Storm Water

Storm water from the site will be collected and channelled to Watercourse C. Watercourse C currently discharges to the intertidal zone. The Project will result in Watercourse C discharging onto the rock infill structure, to ensure there is no scouring of the intertidal zone.

# 2.6.2 Fresh and Brackish Groundwater Pipelines and Associated Infrastructure

The pipelines required for transporting the groundwater to the facility are: (1) fresh groundwater from the RDC wellfield (01235522) to Building 4 and (2) brackish groundwater from the adjacent private property (PID 15068919) to Building 2.

### 2.6.2.1 Fresh Groundwater from RDC Wellfield

Fresh groundwater from the RDC wellfield will be transported via two (2) 1.5 km pipelines over the following PIDs (see Drawings: Sheet L-1):

- 1. PID 01235522 (owned by Regional Development Corporation)
- 2. PID 01235118 (privately owned)
- 3. PID 01235100 (owned by Regional Development Corporation)
- 4. PID 15211949 (owned by Regional Development Corporation)

The Water Supply Source Assessment (WSSA) associated with this wellfield is part of EIA Registration #4561-3-1481, once the final, approved water-withdrawal rates are determined, an agreement will be drawn up between the proponent and the RDC for the pipeline corridor. Similarly, an easement over the private land (PID 01235118) will be finalized following the completion of EIA #4561-3-1481.

The pipeline will cross three watercourses (identified as Watercourse A, Watercourse B and Watercourse C), and two roads (Chamcook No. 3 and Route 127), as well as wetlands along the Chamcook No. 3. A portion of this pipeline will be located within the Chamcook Lake Protected Watershed, requiring an exemption from DELG. The application for this exemption is included in Appendix C and includes a detailed description of the pipeline route and installation. Two pipelines are being installed in the same trench to provide redundancy.

### 2.6.2.2 Brackish groundwater from the adjacent private property

On private property PID 15068919, there are two (2) brackish production wells, Well 1B and Well 1C. These are illustrated on drawing L-2. The construction of these wells and the access road were approved in EIA# 4561-3-1481.

From each Well 1B and 1C, a pipeline and two (2) electrical conduits, for power and monitoring, will be installed to Building 2. Monitoring will include level, temperature, and conductivity of each well.



At the well heads of Wells 1B and 1C, the proponent would install a concrete manhole section no more than 1.2 m in diameter and no more than 1.2 m high above grade with a concrete cover containing a lockable access door. This will serve as security containment for the wells.

# 2.6.3 Marine Fish Transfer System and Associated Infrastructure

The facility will include a fish transfer system for (1) moving fish within Building 1 and (2) transporting fish onto well boats.

Fish transfer within Building 1 will include fish transfer pipes to:

- Transfer incoming fish from live-fish transfer trucks into rearing tank systems
- Transfer incoming fish from live-fish transfer trucks directly onto well boats
- Transfer fish from the rearing tanks to the shipping system located in the west end of Building 1, described in more detail below.

Four depletion tanks (750 m<sup>3</sup> each) will be constructed, designed to reduce the loss of RAS water while moving fish, which will each be capable of storing half the volume of one rearing tank. The water stored in depletion tanks can be sent back to the originating RAS, used in the shipping system, or discharged.

The system for transporting fish onto well boats is shown in FS-3 (Drawings: Sheet FS-3), includes:

- 1. Main smolt transfer pipelines to a moored barge
- 2. A walkway system from shore to a moored barge
- 3. Floating loading barge with mooring system sufficient for one (1) well boat.
- 4. Fish dewatering, water collection tank, pumps and water return pipelines
- 5. Rock infill structure

The main objective of this system is to transfer post-smolts from Post-Smolt RAS or Shipping RAS tanks in Building 1 directly to a docked well boat through pipelines. The post-smolts will then be carried in well boats to offshore cages sites where they will be unloaded for rearing to market size.

Within Building 1, post-smolts will be moved from the Post-Smolt RAS to the Shipping RAS at the west end, where they will be dewatered and counted. The post-smolts will then either be held in a Shipping RAS, staged for shipping, or transferred directly to a well boat.

When post-smolts are transferred to a well boat, they are dewatered from RAS water and then enter a "rewatering" transfer box in the marine fish transfer system, in Building 1. In the transfer box, they are entrained in a transfer water loop and enter one of two pipelines travelling down and outwards towards the estuary. The pipelines will travel underground from the shipping room, in Building 1, to a constructed rock infill structure on the shoreline, then across a walkway to a loading barge. The infill structure will stabilize the bank and provide both an elevated surface for the pipelines and an anchor



point for the connected walk-way. The walkway from the rock infill structure to the loading barge will be approximately 85 m.

# 2.6.3.1 Loading Barge

A loading barge will be moored at approximately the 9-m water-depth mark, as shown in Drawings: L-2. The barge will be positioned approximately 80 m from the high-water mark and will be used to dock well boats for the purpose of loading post-smolts for transfer to saltwater sites.

A platform barge of approximately 30.5 - 45.7 m (100 - 150 ft) length will be used, as it provides enough stability to securely dock large well boats and provides a large enough usable deck area for equipment. An example of a 45.7 m (150 ft) platform barge is shown in Figure 3.

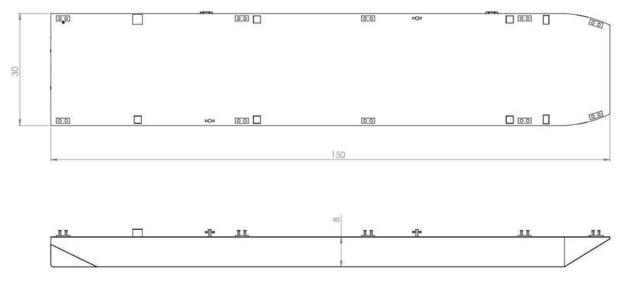


Figure 3 Example of 150 ft Loading Barge

The loading barge will be moored with 8 mooring lines, with each mooring line extending out from a submerged connector plate down to the seabed. The connector plates will be positioned away from the ends of the barge and connected to the barge in a bridle configuration. A typical mooring line will be made up of a 1,000 kg plow anchor dug into the seabed, connected to 30 ft of 1-1/2" stud-link chain, an 8 MT concrete block, and 3 shots (270 ft) of 1-1/2" stud-link chain attached to a connector plate below the water surface. The mooring system for the barge will be designed according to relevant offshore-mooring engineering standards. A drawing of a typical barge mooring is presented in Figure 4.

Moorings will be designed to have a service life of 20 years. All mooring components will be replaced in 20-year intervals.

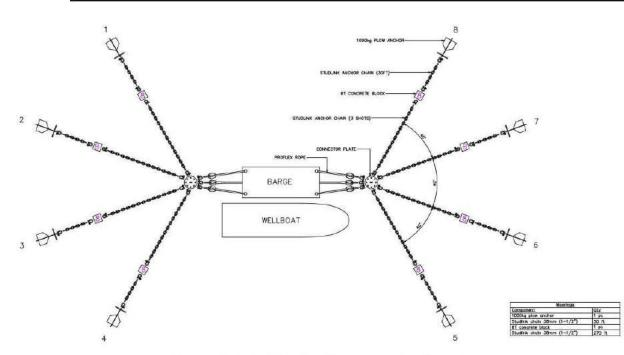


Figure 4 Typical loading barge mooring layout

At the loading barge, the fish will be separated from the transfer water loop and left within the holds of the well boat. The transfer-loop water will be collected in a pump chamber and pumped through two pipelines back to the shipping room for treatment and re-use.

There will be two (2) redundant pumps installed on the pump chamber, each with the capacity to maintain the entire transfer-water-loop flow. The pump chamber will have an emergency overflow and valved drain that will discharge overboard of the barge. Both will have a 3 mm exclusion screen. After a batch of post-smolts have been transferred, the pipelines will be drained from the pump chamber overboard.

The fish transfer system and associated Infrastructure is described in detail in Appendix D.

# 2.6.3.2 Rock infill structure

A rock infill structure will be constructed to stabilize the shoreline bank, protect Building 3, and provide access from the facility to the loading barge.

Post-smolt transfer, return water, saltwater in-take, natural material return, and discharge pipelines will be routed along and within the structure towards their respective destinations. Watercourse C will discharge onto the structure. The elevation of the infill structure will vary from approximately 10.8 m adjacent Well 1A to 6.6 m at the walk-way to the loading barge. The footprint of the infilled area is expected to be approximately 5,500 m<sup>2</sup>.

The infill structure will be constructed such that it is an impermeable structure and resistant to erosion. It will be largely constructed from rock generated from the excavation required for the facility and



outbuildings. A top layer of riprap will protect the structure. The upper surface of the structure will be paved or compacted to ensure a smooth, erosion-proof accessway for the pipelines and foot traffic. The structure is conceptually illustrated in Drawings: Sheet L-2.

# 2.6.4 Marine Pipelines and Associated Infrastructure

There are four marine pipelines required for the project: two saltwater intake pipelines, one treated effluent discharge pipeline, and one natural materials return pipeline.

# 2.6.4.1 Saltwater Intake Pipelines

Two saltwater HDPE intake pipelines will be installed to supply the facility. Each pipeline will be routed from a dedicated intake structure placed in the vicinity of the loading barge, around 9 - 10 m chart depth, shown on Drawings: Sheet L-2 and Details 4 & 5 on Sheet D-30. From the structures, the pipelines will run along the seabed, up through the rock infill structure, and into Building 3. One pipeline will be used as duty, while the other fallows. After a fallow period, the fallowed pipeline will be cleaned with a pig from Building 3 out to its inlet structure. Following this procedure, the cover of the intake structure will be removed, and a diver will retrieve the pig and clear accumulated debris. The cover will then be replaced, and the clean pipeline will be used as duty. This common practice is employed at SABS, HMSC and throughout the lobster holding industry around the Bay of Fundy.

The saltwater requirement of the facility will vary based on production and daily activities. The saltwater treatment system is being engineered for a peak demand of 385 m<sup>3</sup>/hr of raw, salt water.

To safely anchor the intake pipelines to the seabed, concrete pipe weights are required to overcome the buoyant force of the HDPE pipeline as well as any other hydrodynamic forces from bottom currents and waves. Concrete pipe weights will be designed to allow the pipeline to float during installation with air sealed inside the pipeline, and for the pipeline to be fully sunken when the pipe is filled with seawater. Additional removable floatation devices may be required during installation. An example model of a pipe weight attached to a pipe is shown in Figure 5. The footprint of the pipeline and weights is not expected to exceed 1.5 m in width for the length of the pipeline, resulting in 113 m<sup>2</sup>.

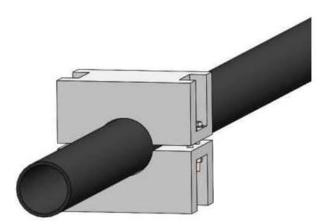


Figure 5 Example concrete pipe weight model



Building 3 will be constructed to house centrifugal pumps and other required equipment for pumping intake water from the river to the facility. The building is illustrated in Drawings: Sheet D-30. Building 3 will be constructed on the rock infill structure. Inside the pumping building, there will be a dry well for the pumps, with inside dimensions approximately  $5.5 \text{ m} \times 5.5 \text{ m}$ . The base of the dry well will be close to geodetic elevation 0.0 m. At grade, there will be an additional area beside the dry well, approximately  $5.5 \text{ m} \times 3.7 \text{ m}$ , for controls and other required equipment. Inside dimensions of the building will be approximately  $5.5 \text{ m} \times 3.7 \text{ m}$ .

# 2.6.4.2 Treated Effluent Discharge Pipeline

An effluent pipeline will be used to discharge treated wastewater into the St. Croix River. A 14" DR17 HDPE pipe will be run from Building 2, through the rock infill structure, and along the seabed out a depth of 9 m at low tide, as shown on drawing L-2 (Drawings: Sheet L-2). Total pipeline length is estimated to be 375 m from inlet to discharge, 265 m from the toe of the rock infill structure.

Discharge water will be expelled through the pipeline by gravity. Normal RAS system operation will have an expected water output of 155.0 m<sup>3</sup>/h through the discharge pipeline. Expected peak water output during maintenance operations is expected to be no greater than 400 m<sup>3</sup>/h.

#### Table 4 Effluent discharge pipeline flow characteristics

Operation	Flow rate (m <sup>3</sup> /h)
Normal	155
Maintenance (peak)	400

Concrete pipe weights will be designed to allow the pipeline to float during installation with air sealed inside the pipeline, and for the pipeline to be fully sunken when the pipe is filled with water (see Figure 6). Additional, removable floatation devices may be required during installation. The footprint of the pipeline and weights is not expected to exceed 1.5 m in width, corresponding to a footprint of 400 m<sup>2</sup> from the toe of the rock infill structure to the outfall.

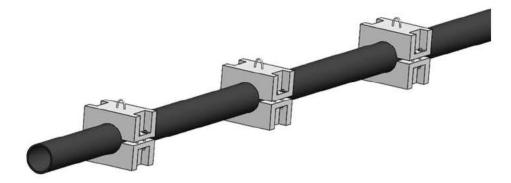


Figure 6 Effluent pipeline concept



# 2.6.4.3 Natural Materials Return Pipeline

As previously mentioned in section 2.6.1.1, natural materials will be filtered out of the incoming water as part of the new water-treatment system. These natural materials (sand, silt, shells, etc.) will be returned to the St. Croix estuary below the low-water mark as shown in drawing L-2 (Drawings: Sheet L-2). The flow rate will be 145 m<sup>3</sup>/h (528 igpm) on average and the water quality is expected to be:

Salinity: Variable from ambient salinity up to double ambient salinity periodically due to the reverse osmosis brine.

Oxygen: Equivalent to ambient oxygen concentration

Nutrients (TN and TP): Equivalent to ambient nutrient concentrations.

Temperature: Equivalent to ambient temperature

**TSS:** Variable depending on conditions of the St. Croix Estuary. During inclement weather, frequency and volume of discharge would be expected to increase. Operation will be comparable to the operation of the St. Andrews Biological Station.

pH: Equivalent to ambient pH

The pipeline will be 12" DR17 HDPE pipe, or smaller, and will be run from Building 2, down through the rock infill structure, and along the seabed out below the 6-m chart-depth mark, as shown on drawing L-2 (Drawings: Sheet L-2). The pipeline discharge will be fitted with a duckbill check valve.

Concrete pipe weights will be designed to allow the pipeline to float during installation with air sealed inside the pipeline, and for the pipeline to be fully sunken when the pipe is filled with water. Additional removable floatation devices may be required during installation. The footprint of the pipeline and weights is not expected to exceed 1.5 m in width from the rock infill structure, resulting in 45 m<sup>2</sup>.

### 2.7 Operation and Maintenance

The Bayside Facility will operate in compliance with the *Water Quality Regulation – Clean Environment Act* as well as adheres to any municipal bylaws, other provincial acts and regulations, and federal acts and regulations. The facility will also adhere to its Approval to Operate that will be issued by NBDELG prior to the facility's operation.

Maintenance of the facility will routinely be carried out and mechanical repairs done as required.

### 2.8 Future Modifications, Extensions, or Abandonment

Future modifications, extensions, or abandonment of the development are not anticipated at this time. In the terms and conditions of the Approval to Operate for similar facilities, it typically states that: "The Approval Holder shall apply in writing to the Director and receive approval for an amendment of this Approval before making any changes, including fish species, to the currently Approved Facility". If



there ever is requirement for a modification, extension or even abandonment of the facility the proponent will make application the Director of the Impact Management Branch of NBDELG.

# 2.9 Accidents and Malfunctions

The Project and its components will be designed and implemented in accordance with applicable Acts, regulations, guidelines, codes, and standards. Accidental events may occur whether they are related to activities described in the EIA or in the daily operations of the facility. KCS has an Integrated Contingency Plan (ICP) (Appendix E) which includes an Oil Spill Prevention Control and Countermeasures (SPCC) Plan, a Hazardous Matter Spill Prevention Control and Cleanup Plan, and a Facility Emergency Response Plan.

### 2.10 Project Related Reports

Any project-related reports are referenced throughout the EIA Report and are attached in the Appendices A thru H.

- Appendix A: Water Supply Source Assessment
- Appendix B: EDO Report
- Appendix C: Exemption Application
- Appendix D: Fish Transfer System
- Appendix E: Integrated Contingency Plan and WMP
- Appendix F: Bird, Plant and Wetland Surveys
- Appendix G: Marine Environment Report
- Appendix H: Archaeology Reports

### 3. DESCRIPTION OF EXISTING ENVIRONMENT

### 3.1 Atmospheric Environment

### 3.1.1 Weather and Climate

The proposed project is located in the Magaguadavic Ecodistrict of the Valley Lowlands Ecoregion. This ecoregion has a continental climate that is sheltered from the maritime influences of the Northumberland and Fundy coasts. The Highlands and Northern Uplands ecoregions also have continental climates, but the Valley Lowlands Ecoregion receives less precipitation than either of these because of its lower elevation. It also receives somewhat less summer precipitation than either the Fundy Coast or Central Uplands ecoregions, especially in a small, rain-shadow area around Woodstock. The undulating landscape causes cold air to drain nightly into the valleys to form frost pockets (NBDNR, 2007).



Local temperature and precipitation data were obtained from the Pennfield meteorological station (45°06'00.00N, 66°44'00.00W) located approximately 43 km east of the proposed project site. For the period from 1981 - 2010, the mean annual temperature was 5.2°C, with a mean daily high of 10.4°C and a mean daily low of -0.1°C (EC, 2015a). January and February were the coldest months (-7.1°C and -5.5°C, respectively), while the warmest months were July and August (15.6 °C and 15.6°C, respectively) (EC, 2018a).

From 1981 - 2010, mean annual snowfall was 192.0 cm and rainfall was 1,237.7 mm (EC, 2018a). Most snowfall is received in January and March (53.5 cm and 45.2 cm, respectively), while the rainiest months are May and November (130.2 mm and 132.2 mm, respectively) (EC, 2018a).

# 3.1.2 Air Quality

NBDELG monitors air quality at seven stations throughout the province. Measured parameters include ground-level ozone ( $O_3$ ), particulate matter (PM2.5), and nitrogen dioxide ( $NO_2$ ), and these values are used to calculate a score on the Air Quality Health Index (AQHI) (EC, 2018b). The AQHI is a scale from 1 - 10+, for which scores represent the following health risk categories: Low (1-3), Moderate (4-6), High (7-10), and Very High (10+). The closest AQHI monitoring stations are in Saint John and Fredericton, approximately 90 km east and 120 km north of the site, respectively. The AQHI at this site is usually low (1-3) at all times of the year (EC, 2018b).

The proposed facility will be part of the Champlain Industrial Park. There are a number of near sources of industrial emissions such as Skretting (fish feed production), Kloosterboer (warehouse and distribution center), Port of Bayside, Jamer Materials Ltd. (active quarry), etc. There will also be emissions associated with automobile traffic and by shipping vessel traffic at the Port of Bayside.

# 3.1.3 Ambient Sound

Any changes to ambient sound quality will be limited to construction activities, which are anticipated to be short term. Blasting activities are anticipated prior to the facility's construction on PID 15166184. The blasting contractor will carry out a pre-blast survey and implement appropriate mitigations associated with blasting activities (pers. comm. Robert Cyr, Conquest Engineering).

Existing, sound-quality conditions in the study area were not measured for this assessment.

# 3.2 Aquatic Environment

# 3.2.1 Wetlands

Boreal Environmental conducted a field survey in June 2021; the study area included the facility site and two well locations, and a proposed pipeline route (PID 01235118 and PID 01235522). The entire study area was reported to have 0.9 ha (or 10% of the study area) of wetland habitat. This wetland





habitat observed was in the area of the originally proposed pipeline route and two well locations (Appendix F - Boreal 2021, Breeding Bird and Bird Habitat Report – Post-Smolt Production Facility).

# 3.2.1.1 Facility Site (PID 15166184)

A review of the GeoNB Database and the regulated wetlands map (<u>http://geonb.snb.ca/wetlands/</u>) indicated there are no provincially significant wetlands (PSW) and no wetland areas that are regulated under the under the Watercourse and Wetland Alteration Program on the proposed site where the facility will be located.

# 3.2.1.2 Fresh Water Pipeline (PID 012355220)

A wetland delineation will take place in the Spring of 2022 for PID 01235522, which is the area where a pipeline will be installed to transport fresh water to the facility. This report will be submitted when the fieldwork is completed.

# 3.2.1.3 Brackish Water Pipeline (PID 15068919)

As an addendum of the WSSA (EIA #4561-3-1481), two additional wells on PID 15068919 were added. Boreal Environmental conducted a survey of the property. The intent of the survey was to verify the presence and/or absence of regulated features such as wetlands and watercourses or species at risk (SAR) that may be impacted by the development of the proposed wells and access trail. No wetlands or watercourses were found within the proposed access trail right-of-way (RoW) or test well location. The coastline was also surveyed for coastal wetlands – no coastal wetland was identified (See Appendix F: Boreal, March 2022 – letter report).

### 3.2.2 Watercourses/Surface Water – Freshwater Fish Habitat

Surface drainage and inferred groundwater flow is towards the west and in the general direction of the St. Croix River. There is no defined surface-water stream on the site. Chamcook Lake is located approximately 3 km east of the facility site and the western boundary of the site is the bank of the St. Croix River.

There is an existing ephemeral watercourse across the property which appears to be a manmade storm ditch. It originates from a drainage culvert under Champlain Drive. The storm ditch passes under the existing access roads to Well 4 and Well 1A and discharges to the St. Croix estuary. Flow in the watercourse has only been apparent following precipitation and during the spring melt. Freshwater fish or fish habitat was not identified during site visits or by Boreal Environmental during wetland delineations and habitat surveys.

The project will require the rerouting of the storm ditch outside the footprint of the building and access infrastructure. A section of the route may be through a culvert, to accommodate the required laydown area.



When access to the Well 1A location was constructed during the Water Supply Source Assessment (WSSA) EIA, WAWA permit 59810'21 was obtained for the installation of culverts below the road for the same watercourse (see Drawings: Sheet L-2)

# 3.2.3 Groundwater Resources/Wellfield Description

A WSSA is currently being undertaken as part of the WSSA EIA.

# 3.2.4 Marine Description - Fish and Fish Habitat

Sweeney International Marine Corp. (SIMCorp) prepared a report in September 2019 describing the marine environment adjacent to the proposed post-smolt facility location in the Champlain Industrial Park, Bayside, NB (Appendix G – Revised Bayside Environmental Report May2\_22)

The scope of data collection in the report is as follows:

Part I of this report includes temperature and salinity data. Data were collected between the dates February 16, 2018 and July 26, 2019, approximately 17 months. The data were collected to acquire a better understanding of the environmental conditions of the water adjacent to the proposed post-smolt facility. Data was collected from three locations along the shore next to the proposed facility.

Part II of this report displays results of a bathymetric survey. Bathymetric data were collected by SIMCorp on February 21, 2018.

Part III of this report is a current data report. Data was collected between the dates of February 16, 2018 and March 21, 2018, approximately 33 days.

Part IV of this report includes a fish and fish habitat benthic survey, which was conducted by video. Observations from the survey were used to construct a habitat map.

In summary, the seafloor appeared to be largely composed of featureless mud. The sediment often appeared quite sticky, and clods of sediment were visible passing in front of the camera. This can be indicative of organic matter in or on the sediment.

Sediment within the survey area consisted mainly of mud/silt/clay. Only 4 of the 33 stations (i.e., 12%) were characterized as having hard seafloor; these were all near shore. Stations classified as hard bottom were characterized by seafloor containing a mixture of larger grain sizes, such as boulder, cobble, and gravel.

Crustose algae were recorded at 1 station only (transect 3 - 0 m). The only other macroalgae noted were bladderwrack, rockweed, an unidentified alga (transect 1 - 0 m), and one plant of kelp (transect 1 - 50 m). Other species noted within the survey area included a total of 10 sea urchins, 10 unidentified



sponges, 2 sea stars, several barnacles, and a periwinkle. All of these animals were from transects 1 and 3. No species identified as at risk by Canada's *Species at Risk Act* were noted during the survey. Further details are available in Appendix G – Revised Bayside Environmental Report May2\_22.

# 3.3 Terrestrial Environment

The description of the terrestrial environment considers topography, geology, flora, and fauna (including species at risk) habitat/populations within 500 m of the project site.

# 3.3.1 Geology/Hydrogeology

The overburden in the general area is a brown clay till. According to the well logs in the area the till ranges from 1.2 to 19.8 m (4 to 65 feet) in thickness. The bedrock in the area is mapped as Late Silurian age sedimentary and intrusive rocks, which form a complex geology. Directly beneath the site is found volcanic tuff of the Eastport Formation. Test drilling at the site to depths of 137.5 m (450 feet) has not intersected different bedrock. South and east of the proposed site, the bedrock is comprised of sandstones, siltstones, and minor conglomerate with associated volcanic tuff of the Eastport Formation. To the north of the site, the bedrock is composed of intrusive granodiorite and diorite of the Bocabec Gabbro. See WSSA – EIA #4561-3-1481, to be addended to this document, for a description on hydrogeology and geology.

### 3.3.2 Environmentally Significant Areas

### Important Bird Areas

Important Bird Areas (IBAs) are discrete sites that support specific groups of birds: threatened birds, large groups of birds, and birds restricted by range or by habitat (https://www.ibacanada.org). The nearest IBA is the Quoddy Region IBA (NB037), which is more than 18 km southeast of the project site (Latitude 44.9444°N, Longitude 66.935°W).

The Quoddy region IBA is a body of seawater, primarily in Canadian waters, found in southern coastal New Brunswick. The IBA encompasses all the waters in an area roughly bounded by: Eastport, Maine, the west side of Campobello Island to East Quoddy Head, White Horse Island, and the east side of Deer Island to Deer Island Point. This includes an area called Head Harbour Passage. Upwellings and areas of high productivity occur here because of strong currents created by the narrow passages that lead through to Passamaquoddy Bay (https://www.ibacanada.org/site.jsp?siteID=NB037).

### Nature Preserves

Established in 1987, the Nature Trust of New Brunswick is a charitable land conservation organization that is responsible for conserving over 6000 acres (2400 ha) in more than 40 beautiful and diverse nature preserves throughout the province. Table 4 identifies the Nature Preserves that are located in vicinity of the proposed project (<u>http://www.naturetrust.nb.ca/wp/</u>).



#### Table 4 Nature Preserves

Nature Preserve	Distance/Location from Project
MacNichol-Orser	30 km NW
Clarke's Point	28 km NW
Caughey-Taylor	6 km E
Dick's Island	9 km E
Navy Island	12 km SE
Pagan Point	12.5 km SE

#### Protected Natural Areas

The New Brunswick Department of Energy and Resource Development considers Protected Natural Areas to be sanctuaries that allow nature to exist with minimal human interference. They host a diversity of wildlife and plants across a range of forests, lakes, rivers, streams, and wetlands. Forests in Protected Natural Areas are allowed to grow old and maintain primeval characteristics such as standing dead trees or large decaying trunks on the forest floor. These are important to many wildlife species, ranging from butterflies to the American marten. Rich in biodiversity, Protected Natural Areas are linked to people and communities. They have cultural, spiritual, and aesthetic value. They also provide benefits such as flood control, production of clean air and water, and assist in the maintenance of rare species (NB DERD, 2018a).

The nearest Protected Natural Area is the Class 2 Protected Natural Area of Caughey-Taylor, which is approximately 7 km northeast of the project site. Class II sites are less restrictive and allow low-impact recreational activities. Class II Protected Natural Areas near the proposed project location are listed in Table 5.

#### Table 5 Protected Natural Areas

Class II Protected Natural Area	Distance/Location from Project	
Caughey-Taylor	7 km NE	
Ovenhead	16 km NE	
Magaguadavic	28 km NE	
Cowlily Pond Brook	31 km NW	
Canoose Flowage	35 km NW	
Pocologan	39 km E	

#### AC CDC Identified Areas (Special Areas)

The AC CDC GIS scan identified one managed area and three biologically significant areas in the vicinity of the proposed project location. The managed area was identified as Marshall's Cove, which



was established in 1987 and owned by Ducks Unlimited. Marshall's Cove is a freshwater marsh of Chamcook Lake, approximately 3 km east of the proposed project location.

The three environmentally significant areas (ESA's) identified by AC CDC are Limeburners Lake ESA, Chamcook Lake ESA, and St. Croix River Estuary ESA. Limeburners Lake ESA is located approximately 4 km northeast of the proposed project location and its environmental significance is due to the areas to the west and northwest of the lake supporting several pair of breeding Osprey. The Chamcook Lake ESA is located approximately 3 km to the east of the proposed project location and is the third deepest lake in New Brunswick and supports a population of land-locked salmon. The St. Croix River is designated a Canadian Heritage River and is the major freshwater contributor to the Passamaquoddy Bay system. The upper estuary is highly stratified, becoming partially mixed as it widens into Oak Bay. The proposed project is approximately 3 km north of St. Croix Island (also see Appendix F - Boreal 2021, Breeding Bird and Bird Habitat Report – Post-Smolt Production Facility).

### 3.3.3 Vegetation

#### Forest Habitat/Flora

The proposed project location is in the eastern and coastal part of the Valley Lowlands EcoRegion. The Valley Lowlands is the largest of New Brunswick's ecoregions. It stretches from Edmundston down to Passamaquoddy Bay, and from the Maine border across almost to the Petitcodiac River. The region generally flanks the upper and middle Saint John River valley, but also includes three sinuous 'arms' that stretch north-easterly away from the valley. The defining characteristic of this region is diversity. Its geographic breadth has led to a corresponding variety of plants and animals, many with southern affinities (NBDNR, 2007).

The forest cover in the Valley Lowlands Ecoregion is composed mainly of southern species such as tolerant hardwoods and red spruce rather than the more northerly species of balsam fir and white spruce. About thirty provincial tree species are represented here, including those with a strong southern affinity such as basswood, butternut, ironwood, silver maple, green ash, and white ash. The vegetation pattern generally reveals valleys and lower slopes covered with red spruce and other coniferous species that can withstand the cool night conditions caused by frost pockets. Cedar may occur in low-lying areas of water seepage, especially on calcareous soils. Silver maple is restricted to moist bottomlands or floodplains. The lower mid-slopes are covered with mixed forests of red spruce, sugar maple, yellow birch, and white ash, which are joined farther upslope by beech and ironwood. Mid-slopes on coarse acidic soils may support various mixed-wood communities of red pine, white pine, red oak, aspen, yellow birch, red spruce, balsam fir, and hemlock. Typically, the medium to higher elevation hilltops feature tolerant hardwoods: sugar maple, yellow birch, beech, and white ash. The rockier ridges, however, may support red oak and ironwood: on very rocky sites white pine, red spruce, or white spruce predominate. Tree harvesting and agriculture have significantly altered the original forests of this ecoregion since the 1700s. Mixed stands of white pine, tolerant hardwoods, spruce, and hemlock likely were more abundant in the distant past and to some degree, have been replaced by forest communities of aspen, red maple, white spruce, and balsam fir. White spruce and tamarack tend to occupy abandoned farmlands, whereas trembling aspen, balsam fir, red maple, and white birch



occur in areas that have been clear cut or burned repeatedly. The prominence of tolerant hardwoods through much of the region suggests that, in most places, fire has been relatively infrequent in the last several hundred years. Over most of the ecoregion, understorey species are characteristic of the predominant mixed-wood environments. They include the dogtooth violet, hay-scented fern, sensitive fern, and Christmas fern. Alternate-leaved dogwood and riverbank grape are often found at the lowest elevations (NBDNR, 2007).

Site-specific habitat types were assessed by Boreal Environmental during field studies carried out in June 2021 for the proposed project and are summarized in Table 6 and further discussed in the *Breeding Bird and Bird Habitat Report – Post-Smolt Production Facility* in Appendix F. Additional field studies for the freshwater pipeline route will be undertaken by Boreal Environmental in the Spring of 2022 and submitted as s separate document. The habitat associated with the two additional wells (PID 15068919) and RoW are presented in Appendix F (Boreal, March 2022 – letter report).

Stand Type	Area (ha)	Percentage of Study Area (%)
Mature Coniferous (MC)	2.5	29
Young Deciduous (YD)	3.2	37
Unmaintained field/disturbed (UFD)	2.0	23
Wetland (WL)	0.9	10
Total	8.6	100

# Table 6 Summary of Habitat Types and Percent Cover

AC CDC has identified fourteen species of concern within 5 km of the proposed project location, and they are listed in order of concern in the *Breeding Bird and Bird Habitat Report – Post-Smolt Production Facility* in Appendix F.

# 3.3.4 Wildlife and Wildlife Habitat

The immediate area of the project area may provide suitable habitat for small mammals, including muskrat (*Ondatra zibethicus*), red fox (*Vulpes vulpes*), skunk (*Mephitis mephitis*), raccoon (*Procyon lotor*), American mink (*Neovison vison*), squirrels (*Sciurus vulgaris*), chipmunk (*Tamias striatus*), as well as others. The habitat in this area may also provide occasional foraging and migration pathways for other larger species such as white-tailed deer (*Odocoileus virginianus*), moose (*Alces alces*), and coyote (*Canis latrans*), etc.

During site visits, evidence of white-tailed deer (*Odocoileus virginianus*) was observed (scat and tracks) within the project area. No other wildlife was observed during those visits. Given the limited availability of forest habitat and the level of development in the area, there is limited potential for diverse wildlife habitat.



# 3.3.5 Birds and Bird Habitat - Boreal Environmental

In compliance with the *Migratory Bird Convention Act (MBCA)*, *Species at Risk Act (SARA)*, and the *New Brunswick Species at Risk Act* (NB SAR), Boreal Environmental (Boreal) was engaged by SIMCorp on behalf of KCS to conduct a breeding bird survey at the location of the proposed Bayside Post-smolt Facility. The work was undertaken in June of 2021 to partially fulfill the requirements of the EIA for the WSSA (EIA #4561-3-1481) and to fulfill EIA requirements associated with the proposed facility location. The scope therefore encompasses the location of the drilled wells, the proposed water pipeline route to the facility, and the location where the facility will be located.

The New Brunswick "Guide to Environmental Impact Assessment in New Brunswick" (EIA Guide; NBDELG 2018) as well as other environmental permitting in both Canada and the U.S.A. requires that physical and natural features be described and assessed to support assessment of environmental effects and permitting including, where appropriate, the collection of field data during appropriate seasonal windows. This information typically includes the following:

• The type, extent, and significance of any wildlife populations and/or habitat.

• Presence of, or potential for, wildlife species of conservation concern (SOCC) and species at risk (SAR) or their habitat.

• The presence of other environmentally significant areas, including National Wildlife Areas, migratory bird sanctuaries, game reserves, RAMSAR sites (i.e., wetlands of international significance), Important Bird Areas (IBAs), Western Hemisphere Shorebird Reserve Network (WHSHRN) sites, and designated critical habitats for SAR.

Boreal's terrestrial ecologist conducted field surveys for birds in June of 2021. The scope of work for the surveys is based upon an understanding of the nature of the Project, the extent of the study area, as well as Boreal's experience in assessing similar landscapes/natural systems. The information gathered from the field surveys by Boreal Environmental is presented in Appendix F.

# 3.4 Heritage and Archaeological Resources

The objectives of an archaeological impact assessment (AIA) are to identify, inventory, and evaluate the project footprint area for archaeological, historical, and architectural significance and to assess the potential effects that the Project may have on these heritage and archaeological resources.

The majority of the project development area (PDA) has been evaluated for archaeological and heritage resources but, there remains areas that will require further evaluation. The sections below summarize what archaeology work has been conducted to date and the work proposed for 2022. Details of the archaeological assessments completed to date are provided in Appendix H.



# 3.4.1 Summary of Archaeological Fieldwork – 2019

In May of 2019, Colbr Consulting Inc. (Colbr) was contracted to conduct a pedestrian AIA for the proposed facility and associated WSSA. The purpose of an AIA is to determine if archaeological or heritage resources fell within the PDA and if they will be impacted by construction. The AIA conducted by Colbr in 2019 complied with Archaeological Services Branch (ASB), Department of Tourism Heritage and Culture standards and followed the *Guidelines and Procedure for Conducting Professional Archaeological Assessments in New Brunswick* (Archaeological Services 2012).

The PDA associated with the 2019 pedestrian AIA lies solely on PID 15166184, which is in the Champlain Industrial Park, Bayside, Charlotte County, New Brunswick on the St. Croix River Watershed. The 2019 AIA took into consideration five drill target locations located within the PDA with the ultimate purpose to construct a post-smolt production facility (Drawings: Sheet L-1).

The details and description, conclusions, and recommendations of the 2019 AIA are presented in Appendix H: Archaeological Impact Assessment: *Bayside Post-Smolt Production Facility Archaeological Impact Assessment, Charlotte County, New Brunswick, May 2019*).

In summary of this archaeological preliminary survey, Colbr recommended that an additional AIA be completed prior to construction (i.e., sub-surface testing and excavation) to determine the presence/absence of archaeological resources on the four terraces and to determine the significance of a historic foundation that was identified within the PDA. It was also recommended that only areas impacted by construction/development will require systematic subsurface testing. The historic foundation will require two 1 m by 1 m units to determine its significance, and it will be registered on the Maritime Archaeological Resource Index (MARI). Despite the high archaeological potential of the area, no significant cultural resources were encountered on the surface during the AIA except the foundation and associated quarry.

# 3.4.2 Summary of Archaeological Fieldwork – 2021

Because of the water requirements for the proposed post-smolt facility, it was necessary to drill additional wells on PID 01235522, off Chamcook No. 3 Road (Drawings: Sheets L-1 & L-2). Colbr Consulting Inc. (Colbr) was contracted to do an AIA preliminary survey on PID 01235522 on June 29, 2021. The purpose of the AIA was to assess the potential for archaeological resources associated with the new well heads and the infrastructure that may be associated with them in order to supply the proposed post-smolt facility located approximately 1 km southeast, in the Champlain Industrial Park (PID 15166184).

The scope of archaeological work increased after the preliminary AIA survey was completed on June 29, 2021. Colbr broke the work into three testing "blocks" (Appendix H: Archaeological Impact Assessment: Bayside Post-Smolt New Well Project Archaeological Impact Assessment, Charlotte County, New Brunswick):





# **Testing Block 1**

Based on the preliminary AIA performed on June 29, 2021, archaeological testing was recommended prior to the installation of five of the seven well heads and well access roads on PID 01235522 (off Chamcook No. 2 Road). Colbr performed the archaeological testing in block 1 on July 31, 2021, which resulted in no significant archaeological resources encountered within the 65 excavated test pits.

### **Testing Block 2**

Additional well heads were proposed for the PDA identified in 2019 (PID 15166184), and archaeological testing was performed by Colbr on September 1, 2021. Based on the findings from previous archaeological investigations by Colbr in May 2019 on PID 15166184, further archaeological impact assessments were recommended for all construction footprints within the project area as significant archaeological resources could be impacted. A total of 29 test pits were excavated on the western half of previously identified Terrace 2 on September 1, 2021. No significant cultural material was observed or recovered during the AIA.

### **Testing Block 3**

Colbr was requested to complete the archaeological testing for the remainder of Terrace 2 and all of Terrace 1 on PID 15166184. A total of 15 test pits were completed on October 14, 2021, and nothing significant was observed or recorded. AHB stated a Site Alteration Permit (SAP) was not required for the historic foundation so long as the construction remained in the tested and cleared areas of Terrace 1 and 2.

# 3.4.3 Summary of Archaeological Field Work 2022

On April 8, 2022, Colbr was able to complete a pedestrian survey for the site of the two new brackish wells on the neighbouring property (PID 15068919). The area was identified as gently sloped, dry, and testable. Colbr recommended archaeological work that would include test pits at 5-m intervals down the centerline.

#### 3.4.4 Scope of Work for Archaeological work for 2022 - Colbr

- 1. Flagging and archaeological testing of Terraces 3 & 4 at the proposed facility site 130 test pits on 10-m grid
- 2. Two 1 m x 1 m units at the historic foundation to establish significance value
- 3. 25 50 test pits along new brackish well areas (PID 15058919)
- Additional lines of test pits along already tested RoW at RDC property approx. 65 test pits. Pipeline alignment originally believed to be under the roadway – alignment (plans) and scope of work (walkover/testing) is yet to be determined.



\* A Site Alteration Permit (SAP) has been approved from AHB. Results of the subsurface testing and additional test pits will be submitted when the work has been completed this summer.

# 3.5 Socio-Economic Environment

# 3.5.1 Population and Labour Force

The Project is located at Bayside, Charlotte County, NB. Charlotte County is in Southwestern New Brunswick and borders the state of Maine, which makes it the closest entry point to markets in New England and the eastern seaboard of the United States. Charlotte County is a rural area with six municipalities: the town of St. Stephen, the town of Saint Andrews, the town of St. George, the village of Grand Manan, the village of Blacks Harbour, and the community of Campobello. The largest communities in Charlotte County include the town of St. Stephen (pop. 4,510), the village of Grand Manan (pop. 2,595), and the town of Saint Andrews (pop. 2,048) (Census Profile, 2021 Census). The area immediately surrounding the project site is sparsely populated.

Population statistics for St. Croix Parish Census Subdivision (includes the project area), Charlotte County, and New Brunswick are derived from the 2021 census and are summarized in Table 7. At the time of preparation of this report, census profiles for population data were the only data released, so 2016 profile data was used to complete Table 8 to Table 10.

Population Statistics	St. Croix Parish Census Subdivision	Charlotte County	New Brunswick	
Population in 2021	648	26,015	775,610	
Population in 2016	657	25,428	747,101	
Population changes from 2016-2021 (%)	-1.4	2.3	3.8 366,146	
Total private dwellings in 2021	346	13,449		
Land area (square km)	78.60	3,418.24	71,248.50	
Population density per square kilometre	8.2	7.6	10.9	

Table 7 Population in the St. Croix Parish Census Subdivision and Charlotte County

Source: http://www12.statcan.gc.ca (Census Profile - 2021)

The age distribution of St. Croix Parish and Charlotte County reveals a median age of 48.1 years and 47.9 years, respectively, which are both higher than the provincial median age of 45.7 years and the Canadian median age of 41.2 years (<u>https://www12.statcan.gc.ca</u>, Census Profile-2016 Census). An overview of age distribution for 2016 for St. Croix Parish, Charlotte County, and the province is outlined in Table 8 below.



Age Statistics	St. Croix Parish Census Subdivision	Charlotte County	New Brunswick
0 - 14 years	105 (15.9%)	3,755 (14.8%)	110, 495 (14.79%)
15 - 64 years	420 (63.6%)	16,260 (63.9%)	487,820 (65.29%)
65+ years	135 (20.5%)	5,420 (21.3%)	148,785 (19.81%)
Total Population	660 (100%)	25,430 (100%)	747,105 (100%)

#### Table 8 Age Distribution in the St. Croix Parish Census Subdivision and Charlotte County

Source: http://www12.statcan.gc.ca (Census Profile - 2016 Census)

The median total income for recipients in St. Croix Parish and Charlotte County was \$28,608 and \$29,064 a year, respectively, compared with the median income of \$30,961 for New Brunswick (Census Profile, 2016 Census). The median income for St. Croix Parish was lower than the Canadian median of \$34,204. The median value of dwellings in St. Croix Parish and Charlotte County are \$139,933 and \$129,557, respectively. In comparison, the median values of dwellings in New Brunswick and in Canada were \$150,010 and \$341,556, respectively (<u>http://www12.statcan.gc.ca</u>, Census Canada-2016 Census) (Table 9).

#### Table 9 Median Dwelling Value and Individual Income

Jurisdictions	Median Dwelling Value	Median Individual Income in 2015 Among Recipients
St. Croix Census Subdivision	\$139,933	\$28,608
Charlotte County	\$129,557	\$29,064
Province of New Brunswick	\$150,010	\$30,961
Canada	\$341,556	\$34,204

Source: http://www12.statcan.gc.ca (Census Profile - 2016 Census)

St. Croix Parish falls within the region of Madawaska-Charlotte and the current unemployment rate in this region is 7.2% effective from February 6, 2019 to March 12, 2022 (https://www150.statcan.gc.ca). This can be compared to the other regions of New Brunswick such as the Fredericton-Moncton-Saint John Region having an unemployment rate of 6.7% and Restigouche-Albert Region having a rate of 13.7%. Canada has an unemployment rate of 6.5% 2022 as of January (https://www150.statcan.gc.ca).

A breakdown of the labor force within St. Croix Parish, Charlotte County, and New Brunswick is provided in Table 10. The highest proportion of workers in the St. Croix Parish are in the sales and service sector which is similar to Charlotte County and the Province.



Total	St. Croix Parish	Charlotte County	New Brunswick
Total labour force population aged 15 years + (NOC-2016) All occupations	335	12,810	374,470
Management Occupations	45	1,125	34,015
Business Finance and Admin.	20	1,335	52,695
Natural and applied science and related occupations	25	525	20,705
Health Occupations	25	825	30,730
Occupations in education, law and social, community and gov. services	25	1,225	45,640
Occupations in art, culture, recreation and sport	0	105	6,610
Sales and service occupations	70	2,445	91,035
Trades Transport and equipment operators and related occupations	65	2,030	59,925
Natural resources, agriculture, and related production occupations	25	1,435	14,485
Occupations in manufacturing and utilities	25	1,480	18,620

#### Table 10 Labour Force by Industry in St. Croix Parish, Charlotte County and New Brunswick

Source: https://www12.statcan.gc.ca/census

# 3.5.2 Existing and Historic Land Use

The proposed facility location is within the provincially owned Champlain Industrial Park which is located along Route 127 in Bayside, NB. The industrial park exists within the Bayside Planning Area Rural Plan Regulation. The policy of this regulation is to only permit the continued development of an aesthetic, functional, and environmentally safe industrial park upon those lands zoned for an industrial park.

It is a policy of the regulation to only permit industrial uses within the industrial park. On December 11, 2017, an application for an aquaculture operation (i.e., the proposed Bayside Post-smolt Facility) as being similar to or compatible with other uses permitted in the Industrial Park "I" zone was considered by the Planning Review and Adjustment Committee (PRAC) of the Southwest New Brunswick Service Commission. The motion carried at the meeting on December 11, 2017 was as follows:

**MOTION**: The Planning Review and Adjustment Committee of the Southwest New Brunswick Service Commission approves an aquaculture operation as being similar to or compatible with an industrial use, which are currently permitted in the Industrial Park "I" zone under the Bayside Planning Area



Rural Plan Regulation – Community Planning Act subject to a five (5) meter buffer of vegetation being maintained along the southern boundary of PID 15166184 and the removal of trees being limited within thirty (30) meters of Ordinary Mean High-Water Mark of the St. Croix River to those purposes necessary for maintaining well sites and a beach access.

# 3.5.3 Proximal Project Receptors

The project facility will be located in the Champlain Industrial Park. Receptors to the north of the proposed facility would include the industries established in the park (i.e., Skretting, Kloosterboer, Port of Bayside, Jamer Materials Ltd., etc.). To the west is the St. Croix Estuary, and receptors could include shipping traffic through the area and to the Port of Bayside. To the east and south of the proposed facility are private landowners (see Drawings: Sheet L-1).

The proposed freshwater pipeline is bounded by Chamcook No. 3 Road and Champlain Drive to the north and south, unpopulated areas (wetland, fields), and private lands. To the west, it ends at the proposed facility location and to the east is the Chamcook Lake protected watershed area.

The brackish water pipeline has relatively the same receptors as the location proposed for the facility.

The marine loading facility is located in the St, Croix estuary and is bounded by the shoreline of the proposed facility location to the east. Possible receptors include, but are not limited to, shipping traffic to the Port of Bayside, recreational boaters, and fishers.

#### 3.5.4 First Nations

The closest aboriginal community is the Oromocto First Nation located along the approximately 82 km north of the project site. The Peskotomuhkati Nation (Passamaquoddy Nation), though it does not yet have legal status as a First Nation, has an office in St. Stephen NB located approximately 14 km east of the project site. Consultations will be carried out with First Nations in accordance with the requirements for all registered projects submitted to NBDELG.

#### 3.5.5 Recreation and Tourism

Towns in the vicinity of the Project include that of Saint Andrews and St. Stephen. Saint Andrew's, which sits on the scenic Passamaquoddy Bay, is located 11 km southeast of the proposed project. Saint Andrews is a well-known tourist hub which boasts itself as Canada's Premier Historic Seaside Resort. Recreational activities include such things as seaside signature golf, kayaking, sailing, swimming, tennis, hiking, and scuba diving. Art galleries, museums, interactive walking tours, national historic sites, the Huntsman Marine Science Centre, and the Kingsbrae Garden (an 11-ha horticultural masterpiece) are very popular tourist attractions.

St. Stephen is located 10 km (21 km driving distance) northwest of the project site and is known as *Canada's Chocolate Town*, home of Ganong Bros Ltd., Canada's oldest family-owned candy



company. This small-town community, which is also one of the busiest Canadian/U.S. border crossings in the province, offers a variety of recreational activities such as golfing, canoeing, kayaking, hiking/walking, swimming, and ice skating. Tourist attractions include the Chocolate Museum, the Charlotte County Museum, walking tours, the David Alison Ganong Park summer concert series, and summertime festivals. It also boasts a variety of shops and restaurants.

The Ganong Nature Park is approximately 2.5 km northwest of the proposed project site. The 350acre property is open year round for visitors. The nature park has woods, hiking trails, fields, and 180 acres of intertidal area for visitors to enjoy. The park is a charitable, not-for-profit community organization.

The Ganong Nature Park overlooks the "cross" of the St. Croix River and Saint Croix Island, which was designated the first international historic site for both Canada and the United States. The island is located approximately 1 km southwest of the proposed project location and was the 1604 site of the first French attempt to colonize the territory they called l'Acadie and the location of one of the earliest European settlements in North America. Members of a French expedition led by Pierre Dugua, intending to colonize North America, settled the island in 1604. Seventy-nine members of the expedition, including Samuel Champlain, passed the severe winter of 1604-1605 on the island. Thirty-five settlers died, apparently of scurvy, and were buried in a small cemetery on Saint Croix Island. In spring 1605, the survivors left the island and founded the settlement of Port Royal, Nova Scotia.

# 3.5.6 Commercial, Recreational and Aboriginal Fisheries

# **Commercial Fisheries**

There are very limited commercial fisheries in the area (i.e., scallop, lobster, crab, and sea urchin) (J. Lomax, DFO – Pers. Comm.). Bivalve harvest is prohibited in the area.

# **Recreational Fisheries**

Recreational fisheries for scallops or flounder would be the only to occur in the area (J. Lomax, DFO – Pers. Comm.).

# Aboriginal Fisheries

The registration of the Project will require public consultations and will include communications with First Nations. Public consultations will allow First Nations to become familiar with the proposed project and enable them to make comments or raise concerns.

# 4. ASSESSMENT OF POTENTIAL ENVIRONMENTAL IMPACTS

To adequately assess Valued Environmental Components (VECs), their temporal and spatial boundaries should be taken into consideration. Temporal bounds delineate period of time over which



project-related impacts can be expected while spatial bounds delineate physical areas in which VEC's may be affected by project activities.

The temporal bounds for the Project are the construction and operation of the facility and its decommissioning and abandonment. Decommissioning and abandonment were not considered as it is an unknown factor that can't be quantified.

The spatial boundary for many of the VECs is the immediate footprint of the Project, but some may be bounded by areas outside of the project footprint due to the down-gradient movement of water and air.

For this project, valued socio-economic components (VSCs) are extended to the communities that have stake in the construction and operation of the facility such as the community of Saint Andrews.

The assessment of potential environmental impacts was conducted using the following step-by-step process:

- description of project activities
- identification and description of the environmental components that will be affected
- description of impacts (if any) between the environment and the Project
- description of the mitigative measures
- identification of any residual effects after mitigative measures are applied; and
- the determination of the importance of effects after mitigative measures are implemented.

# 4.1 Valued Environmental Components (VECs)/Valued Socio-economic Components (VSCs)

Valued Environmental Components (VECs) typically represent major components or aspects of the physical and biological environment that may be altered by the project and are recognized as important for ecological reasons. VSCs are components of the socio-economic environment that are important to an individual's well-being and quality of life.

The VECs/VSCs were assessed based on their intrinsic value to the environment, heritage and culture, legislation, and on professional judgment.

In summary the following have been identified as VECs/VSCs for the Project:

- 1. Topography and drainage
- 2. Air quality and ambient noise
- 3. Groundwater resources
- 4. Surface water resources
- 5. Wildlife and habitat
- 6. Fish and fish habitat
- 7. Migratory birds



- 8. Flora
- 9. Species at risk
- 10. Local economy

Protected areas/wetlands delineations and archaeological resources could not be identified as VECs at this time. Further field studies will be carried out to determine if these components will significantly be altered by the Project.

# 4.2 Project Activities

There are three main project activities/phases associated with the components within the EIA:

- **Construction Phase:** includes site-preparation/civil-works activities and construction activities for the post-smolt building and associated systems
- Operation/Maintenance: includes the day-to-day operations and maintenance of the completed facility
- Accidents and Malfunctions: includes any incidents that cause spills or leaks and any unplanned events that could occur during project activities

The Bayside Post-smolt facility is expected to operate into the foreseeable future, so the decommissioning of the facility was not considered in this document. If the facility were to be decommissioned it would be subject to any applicable legislation or regulation of the day.

# 4.3 VECs/VSCs/Project Activity Interactions

Table 11 Pathway Analysis - VECs and VSCs describes the potential project impacts, identifies possible pathways of concern and the rationale for the inclusion or exclusion as a VEC or VSC for the project activities of construction and operation of the facility. Mitigations associated with VECs/VSCs and project activities are further discussed in Section 5.



# Table 11 Pathway Analysis - VECs and VSCs

Environmenta	Environmental Components of	Pathy Con			VEC/VSC Determination		Project Activity		Rationale
Resources "	Concern	Yes	No	Identified Pathways		Construction	Operation	Accidents/ Malfunctions	
[	Topography and Drainage	x		1 excavation activities 2 accidents/matructions	Yes	x		x	Potential impacts related to excavation activities, etc.
ſ	Surficial and Bedrock Geology		x	None Identified	No				No pathway identified
Terrestrial Environment	Land Use		x	None identified	No				RSC 10 approves similar to or compatible with existing industrial uses within rural plan
	Road Transportation	x		increase in traffic	No	x	x		Increase in traffic for construction is short- term and marginal effect on local traffic expected during operation.
	Protected Areas/Wetlands		?	construction activities accidents/malfunctions	?	x	x	x	Wetland delineations not completed to date (for freshwater pipeline)
T	Climate		x	None Identified	No				No pathway Identified
Atmospheric Environment	Air Quality	x		disturbance of material     equipment operation     blasting operations	Yes	x		x	Grubbing and clearing will be short term. Potential impacts with blasting activities
	Ambient Noise	×		<ul> <li>equipment operation</li> <li>blasting operations</li> </ul>	Yes				Short-term increase in noise levels is limited to construction activities. Potential impacts with blasting activities
	Migratory Birds	x		<ol> <li>construction activities</li> <li>accidents/malfunctions</li> </ol>	Yes	x		x	Protected by regulation
[	Wildlife and Habitat	x		<ol> <li>construction/operation activities</li> <li>accidents/malfunctions</li> </ol>	Yes	x	x	x	Protected by regulation
Biological Environment	Fish and Fish Habitat	x		7. construction/operation 8. accidents/malfunctions	Yes	x	x	x	Protected by regulation
ſ	Species at Risk	x		9. construction activities 10. accidents/malfunctions	Yes	x		x	Protected by regulation
	Flora	x		11. introduction of invasive species	Yes	х			Potential impact from ground-work activities.
	Groundwater Resources	x		12. accidental release of hazardous material	Yes	x	x	x	Protected by regulation
Water Resources	Surface Water Resources	x		<ol> <li>wastewater treatment and release.</li> <li>accidents/malfunctions</li> </ol>	Yes		x	×	Protected by regulation
Socio-economic	Local Economy	x		increase in employment     local economic spin-offs	Yes	x	x		Benefits to local and provincial economy
Heritage Resources	Archeological Resources			construction	?	x			Archaeological studies not completed to date.



# 5. SUMMARY OF PROPOSED MITIGATIONS

# 5.1 Methodology

In Section 4.0, VECs and VSCs for the Project were rationalized and identified for each environmental component of concern (Table 11). The next step is to determine the significance of potential effects prior to mitigative measures and the significance of predicted residual effects after mitigative measures are imposed. The level of significance is typically assigned a numerical value based on the level of significance with 0 = none, 1 = insignificant, 2 = significant, 3 = unknown, and 4 = positive and is determined based on professional judgement. The results of this methodology for each VEC/VSC are presented in the following sections.

During all phases of the Project there is a potential for accidents or malfunctions to occur. KCS has a Waste Management Plan (WMP) and Integrated Contingency Plan (ICP) which includes an Oil Spill Prevention Control and Countermeasures (SPCC) Plan, a Hazardous Matter Spill Prevention Control and Cleanup Plan, and a Facility Emergency Response Plan (Appendix E). The effect of the potential impacts of accidents and other unplanned events prior to mitigation is unknown (= 3) but, with adherence to the WMP and the various components of the ICP, it is reduced to insignificant (= 1).

# 5.2 Terrestrial Environment

Table 12	VEC -	Topography	and Drainage
----------	-------	------------	--------------

	Pathway	Significance Before Mitigation	Mitigation Measures	Significance of Residual Effects	Follow-Up Monitoring
•	Excavation activities	2	As described	1	Not required
•	Accidents/malfunctions	3	WMP, ICP	1	

- Installation of effective erosion and sediment control measures before starting work to prevent sedimentation/siltation.
- Scheduling activities to minimize potential impacts associated with erosion (i.e., avoid activities during intense storm events).
- Regular inspection and maintenance of erosion and sediment control measures and structures during construction activities.
- Repairs to erosion and sediment control measures and structures if damage occurs.
- Removal of non-biodegradable erosion and sediment control materials once construction is completed.



- Minimize ground disturbance to reduce the potential for erosion and sedimentation.
- Preserve natural vegetation on site as much as possible. Re-vegetate disturbed areas with species of plants native to the area or, if not available, ensure plants used are not known to be invasive.

With these mitigation measures in place, the potential environmental residual effects of the excavation associated with construction activities during the Project are reduced from possibly significant (premitigation) to insignificant.

# 5.2 Atmospheric Environment (Noise and Air Quality)

Table 42	VEC AL	Ourslifer and	Amphiant	Maina
I able 13	VEC - AII	Quality and	Amplent	NOISE

Pathway	Significance Before Mitigation	Mitigation Measures	Significance of Residual Effects	Follow-Up Monitoring
Construction activities	2	As described	1	Not required
Accidents/malfunctions	3	WMP, ICP	1	

#### Mitigations:

- Blasting company to comply with all applicable permits and regulations as required by their licencing.
- Use of wet suppression controls as required to minimize dust.
- No excessive idling of construction vehicles.
- Schedule blasting and construction activities to avoid extreme weather events (i.e., wind).
- Avoid construction activities during weekends and statutory holidays.

# Residual Effects:

With these mitigation measures in place, the potential environmental residual effects on ambient noise and air quality at the proposed project area are reduced from possibly significant (premitigation) to insignificant.



### 5.3 Biological Environment

#### Table 14 VEC - Migratory Birds

	Pathway	Significance Before Mitigation	Mitigation Measures	Significance of Residual Effects	Follow-Up Monitoring
•	Construction activities	2	As described	1	Not required
•	Accidents/malfunctions	3	WMP, ICP	1	

#### Mitigations:

- Comply with all applicable permitting and approvals.
- Abide by any relevant timing constraints as identified by regulatory agencies.
- Adhere to Migratory Bird Convention Act stipulations.
- Although clearing of trees is not required for new construction and human activity has been ongoing at the existing facility, if any ground nests are discovered then they will be reported.
- Select outdoor lighting to minimize glare and up-lighting, wherever possible, to avoid attracting birds.

#### Residual Effects:

With these mitigation measures in place, the potential environmental residual effects on migratory birds at the proposed project area are reduced from possibly significant (pre-mitigation) to insignificant.

#### Table 15 VEC - Wildlife and Habitat

	Pathway	Significance Before Mitigation	Mitigation Measures	Significance of Residual Effects	Follow-Up Monitoring
•	Construction/operation activities	2	As described	1	Not required
•	Accidents/malfunctions	3	WMP, ICP	1	

#### Mitigations:

Comply with all applicable permitting and approvals.



- Comply with NB Fish and Wildlife Act.
- Abide by any relevant timing constraints for wildlife as identified by regulatory agencies.
- Enforce speed limits for vehicles and limit vehicle movement.
- Construction equipment and vehicles to yield to wildlife.
- No on-site employees will harass wildlife.

With these mitigation measures in place, the potential environmental residual effects on wildlife and habitat at the proposed project area are reduced from significant (pre-mitigation) to insignificant.

#### Table 16 VEC - Fish and Fish Habitat

	Pathway	Significance Before Mitigation	Mitigation Measures	Significance of Residual Effects	Follow-Up Monitoring
•	Construction/operation activities	2	As described	1	Not required
•	Accidents/malfunctions	3	WMP, ICP	1	

- Comply with all applicable permitting and approvals (i.e., WAWA permitting).
- Apply appropriate sedimentation/siltation procedures during construction.
- Time construction activities to avoid fish migration concerns and reduce siltation/sedimentation (i.e., low tide).
- If blasting is required near Canadian fisheries waters, use appropriate guidelines (i.e., Wright D.G. 1998 GUIDELINES FOR THE USE OF EXPLOSIVES IN OR NEAR CANADIAN FISHERIES WATERS, DFO).



With these mitigation measures in place, the potential environmental residual effects on fish and fish habitat at the proposed project area are reduced from significant (pre-mitigation) to insignificant.

### Table 17 VEC - Species at Risk

	Pathway	Significance Before Mitigation	Mitigation Measures	Significance of Residual Effects	Follow-Up Monitoring	
•	Construction activities	2	As described	1	Not required	
•	Accidents/malfunctions	3	WMP, ICP	1		

### Mitigations:

- Comply with all applicable permitting and approvals.
- Comply with Federal and Provincial Species at Risk Acts.
- Abide by any relevant timing constraints as identified by regulatory agencies.

#### Residual Effects:

With these mitigation measures in place, the potential environmental residual effects on species at risk at the proposed project area are reduced from significant (pre-mitigation) to insignificant.

#### Table 18 VEC - Flora

	Pathway	Significance Before Mitigation	Mitigation Measures	Significance of Residual Effects	Follow-Up Monitoring
•	Construction activities	2	As described	1	Not required
•	Accidents/malfunctions	3	WMP, ICP	1	

- Comply with all applicable permitting and approvals.
- Comply with all relevant legislation or acts.



- If there is a need for re-vegetation in the general project area, then plants native to the area will be used. If seed mixes or herbaceous native species for the area are not available, plants used for re-vegetation will not be invasive.
- Measures to diminish the risk of introducing invasive species such as cleaning and inspection of equipment prior to transport from elsewhere and regularly inspecting equipment prior to, during, and immediately following construction in areas found to support purple loosestrife will be implemented.

With these mitigation measures in place, the potential environmental residual effects associated with flora at the proposed project area are reduced from significant (pre-mitigation) to insignificant.

# 5.3 Water Resources

#### Table 19 VEC - Groundwater Resources

	Pathway	Significance Before Mitigation	Mitigation Measures	Significance of Residual Effects	Follow-Up Monitoring	
٠	Construction/operation	2	As described	1	Not required	
٠	Accidental release of hazardous materials	3		1	2 (2000) 2 (2000) 2 (2000) 2 (2000)	

- Comply with all applicable permitting and approvals.
- Comply with all relevant legislation or acts (*Canadian Environmental Protection Act, Transportation of Dangerous Goods Act, NB Clean Water Act, NB Clean Environment Act*).
- Contain all construction water and solids and recycle where possible.
- Use sedimentation and erosion-control measures as described in mitigations associated with topography and drainage VEC.



- · Conduct routine inspections to ensure accidental spill risks are minimized.
- · Adhere to and implement KCS's WMP, ICP, and its components as appropriate.

With these mitigation measures in place, the potential environmental residual effects on ground water resources at the proposed project area are reduced from significant (pre-mitigation) to insignificant.

	Pathway	Significance Before Mitigation	Mitigation Measures	Significance of Residual Effects	Follow-Up Monitoring
•	Wastewater treatment and release.	2	As described	1	Required under ATO & EMP
•	Accidents/malfunctions	3	WMP, ICP	1	

- Comply with all applicable permits and Approval to Operate.
- Comply with all relevant legislation or acts (i.e., NB Clean Water Act, CEPA, NB Clean Environment Act, etc.).
- Maintain appropriate feed conversion ratios (FCRs) so that no excess feed is released.
- Train staff on feeding techniques.
- Maintain appropriate filter system.
- Use only approved therapeutant products.
- Allow proper dilution of therapeutants prior to discharge.
- Follow Fish Health Management Plan (FHMP) and Best Aquaculture Practices (BAP).
- Adhere to Waste Management Plan.



 Adhere to effluent discharge objectives as established in consultation with regulatory authorities as per the latest version of the Environmental Management Program for Land Based Finfish Aquaculture.

### **Residual Effects:**

With these mitigation measures in place, the potential environmental residual effects on surface water resources at the proposed project area are reduced from significant (pre-mitigation) to insignificant.

### 5.4 Socio-economic Environment

Table 21 VSC - Loca	Economy
---------------------	---------

	Pathway	Significance Before Mitigation	Mitigation Measures	Significance of Residual Effects	Follow-Up Monitoring	
•	Increase in employment	3	Hire Locally	4	Not	
•	Increase in economic spin-offs	3	Hire Locally	4	required	

#### Mitigations:

Although the construction phase will create short-term employment for various trades (electricians, heavy-machine operators, etc.), the operations of the new facility will have the need for 12 - 15 permanent year-round employees. Since the facility will utilize low water exchange technology, some of the positions will require post-secondary education, such as aquaculture technician or engineering technology. Positive economic spin-offs are anticipated as employees and company tend towards buying and hiring locally.

#### **Residual Effects:**

With these mitigation measures in place, the potential environmental residual effects on employment and economic spin-offs associated with the proposed project would be positive.

#### 6. PUBLIC CONSULTATION

Upon submission of this EIA document a comprehensive public consultation strategy will be developed in consultation with NBDELG. At a minimum it will involve:

• Direct communications with elected officials (i.e., the MLA, MP, local mayors), local service districts, community groups, environmental groups, and other key stakeholder groups



(companies, agencies, interest groups etc.) and First Nations as appropriate, enabling them to become familiar with the proposed project and ask questions and/or raise concerns. This will be done by:

- · Organizing one or more meetings or workshops; and/or
- Appearing at a community or group's regular meeting (e.g., a council meeting); and/or
- Sending a letter or information flyer as described in the following bullet.
- The provision of direct, written notification (letter, information flyer, etc.) about the Project and its location to potentially affected area residents, landowners, and individuals (to be determined in consultation with the EIA Branch). The notification will include the following:

# Required Content of Notices

- · A brief description of the proposed undertaking;
- · Information on how to view the registration document
- A description of proposed location (i.e., appropriate mapping);

• The status of the provincial approvals process (i.e., "The undertaking is currently registered for review with the Department of Environment and Local Government under the Environmental Impact Assessment Regulation, *Clean Environment Act*");

• A statement indicating that people can ask questions or raise concerns with the proponent regarding the environmental impacts;

Proponent and/or consultant contact information (name, address, phone number, email); and
The date by which comments must be received (As per Section 6.0 of the A Guide to Environmental Impact Assessment in New Brunswick, January 2018)

- The use of any Crown Land will be made clear as part of the notice.
- The EIA Branch will place notice of the Registration and a copy of the registration document on its internet-based Projects Under Review registry and will make the registration document (and any subsequent submissions in response to issues raised by the Technical Review Committee) available for review at 20 McGloin Street, Fredericton, N.B.
- The proponent will make copies of the registration document and any subsequent submissions in response to issues raised by the Technical Review Committee available to any interested member of the public, stakeholder, or First Nation and deposit a copy of this document, along with any subsequent revision, with the appropriate DELG regional office, where it will be available for review.

For large scale undertakings, and undertakings in sensitive environmental settings the following additional requirements, if required at the discretion of the EIA Project Manager, will be undertaken by the proponent:



• The proponent will place notice(s) in at least one local newspaper having general circulation in the area of the proposal and/or at least one provincial daily newspaper. The notice(s) will include (at minimum) the information outlined in the sample shown in Appendix C of the: A *Guide to Environmental Impact Assessment in New Brunswick*, January 2018.

Concerning the deadline for comments – the minimum requirements are the greater of: 25 days (or more if appropriate\*) from the first appearance of the notice or 25 days from the open house date if one is held.

- \* If the project is large, complex or the public concern over the project heightened, the Project Manager will increase the length of time required for the public to provide comments. The proponent will consider the use of other appropriate media (i.e., radio, television, signs on subject property, etc.) to provide notice of the registration and request comments.
- The proponent will make the registration document, (and any subsequent submissions in response to issues raised by the Technical Review Committee) available in at least two locations local to the location of the undertaking (e.g., the proponent's offices, a public library, a municipal office, another public location).
- The proponent will advertise and host an open house or public meetings as an opportunity for the interested parties to become familiar with the proposed undertaking and ask questions and/or raise concerns pertinent to the environmental impacts.

Documentation requirements will include but are not limited to:

Preparation and submission of a report to DELG documenting public and First Nation involvement activities and will make this report available for review. The report will be circulated to the TRC for review and be approved. Deficiencies will be addressed prior to the Minister's Determination; therefore the proponent will submit the report early to allow plenty of time for the review process. The report will:

- 1. describe the involvement activities (dates and times of any meetings, copies of newspaper notices, flyers, letters etc.);
- 2. identify key public and private stakeholders (local naturalist groups, industry representatives, politicians, etc.) and First Nations directly contacted;
- 3. include copies of all correspondence received from and sent to First Nations, stakeholders and the general public;



- describe (summarize) any issues or concerns received as a result of the involvement program (names and affiliations of persons providing the comments and personal information such as addresses and telephone numbers will be omitted from the report);
- 5. indicate how these issues and concerns were (or will be) considered or addressed;
- 6. describe any proposed future engagement with respect to the undertaking (e.g., on-going public liaison committees, etc.).
- 7. the use of Crown Land and any comments on this aspect of the proposal will be clearly indicated.

The WSSA registered with NBDELG (EIA #4561-3-1481) on October 16, 2017 also required public consultations. The consultation report was submitted to NBDELG on March 15, 2018 and stated the WSSA was being undertaken for a potential future Kelly Cove Salmon Inc. Facility.

Cooke Aquaculture Inc., being proactive, made two public presentations to the Saint Andrews Town Council, one on May 17, 2021 and a second to the newly elected Council on July 5, 2021. The presentations were intended not only to give the Council and the general public information on the groundwater exploration work associated with the WSSA but also to give an overview of the proposed post-smolt facility.

### 7. APPROVAL OF THE PROJECT

In addition to the requirements being met under the EIA Regulation the following list of permits and approvals required for the undertaking may include, but are not limited to:

# Local

Building Permit Application – Southwest New Brunswick Service Commission (for marine offload structure and facility)

Application for Use with Terms and Conditions (for marine offload structure)

# **Provincial**

Water Supply Source Assessment approval under the Water Quality Regulation of the Clean Environment Act.

Petroleum Storage Systems Approvals under the Petroleum Product Storage and Handling Regulation of the Clean Environment Act



Approvals to Construct and Approvals to Operate under the Air Quality Regulation of the Clean Environment Act

Approvals to Construct and Approvals to Operate under the Water Quality Regulation of the Clean Environment Act

Heritage Site Alteration Permit under the Heritage Conservation Act

Application for an Exemption to the Watershed Protected Area Designation Order

Crown Land Lease Application - NBDNRED (marine offload site)

Application for Access Permit /Certificate of Setback (Department of Transportation and Infrastructure)

Highway Usage and Occupancy Permit (Department of Transportation and Infrastructure)

# Federal

Navigation Protection Program Application

### 8. CONCLUSION

This registration document has been prepared on behalf of KCS. The environmental components and potential project effects were assessed and presented with appropriate mitigation measures to minimize and/or eliminate the potential effects. Based on these interactions, it can be concluded that, with the proper mitigations and appropriate follow up monitoring, that the residual effects of the project would be considered not significant for all VECs. The Project will have a positive residual effect for the identified VSC (local economy) as local economic spin-offs associated with the construction and operation of the facility and an increase in gainful employment are anticipated.



# 9. REFERENCES

A GUIDE TO THE NAVIGATION PROTECTION PROGRAM'S APPLICATION AND REVIEW REQUIREMENTS Canadian Navigable Waters Act, 2020

Archaeological Services. 2012. Guidelines and Procedures for Conducting Professional Archaeological Assessments in New Brunswick. Archaeological Services, Heritage Branch, Department of Tourism, Heritage and Culture. July 31, 2012.

Aquaculture Act, SNB 1988, c A-9.2

CEAA (Canadian Environmental Assessment Act) 2012.

Census Profile, 2021 Census of Population extracted from: https://www12.statcan.gc.ca/censusrecensement/2021/dp-pd/prof/index.cfm?Lang=E

Clean Environment Act, RSNB 1973, c C-6

Clean Water Act, SNB 1989, c C-6.1

EC (Environment Canada). 2018a. Canadian Climate Normals 1981-2010 Station Data: Pennfield. Extracted from:

climate.weather.gc.ca/climate\_normals/results\_1981\_2010\_e.html?searchType=stnName&txtStation Name=Pennfield&searchMethod=contains&txtCentralLatMin=0&txtCentralLatSec=0&txtCentralLong Min=0&txtCentral

EC (Environment Canada). 2018b. Air Quality Health Index. Extracted from: https://weather.gc.ca/airquality/pages/provincial\_summary/nb\_e.html

Fyffe, L.R. and J. Riva. 1990. Revised stratigraphy of the Cookson Group of southwestern New Brunswick and adjacent Maine. Atlantic Geology 26, 271-275.

Gov. Canada, 2017. Extracted from: <u>https://www.canada.ca/en/environment-climate-change/services/committee-status-endangered-wildlife.html</u>

NBDELG (New Brunswick Department of Environment and Local Government) 2004b. Additional Information Requirements for Wastewater Treatment Projects. Retrieved from: http://www2.gnb.ca/content/dam/gnb/Departments/env/pdf/EIAEIE/ SectorGuidelines/WastewaterTreatment.pdf

NBDELG (New Brunswick Department of Environment and Local Government) 2005. Additional Information Requirements for Waterworks and Water Supply Projects. Retrieved from:



https://www2.gnb.ca/content/dam/gnb/Departments/env/pdf/EIA-EIE/SectorGuidelines/WaterworksWaterSupply.pdf

NBDELG (New Brunswick Department of Environment and Local Government) 2018. A Guide to Environmental Impact Assessment in New Brunswick. Retrieved from: https://www2.gnb.ca/content/dam/gnb/Departments/env/pdf/EIA-EIE/GuideEnvironmentalImpactAssessment.pdf

NBDELG (New Brunswick Department of Environment and Local Government) 2013. Environmental Management Program for Land Based Finfish Aquaculture Version 1. Retrieved from: http://www2.gnb.ca/content/dam/gnb/Departments/env/pdf/MarineAquaculture-AquacoleMarin/EnvironmentalManagementProgramLandBasedFinfish.pdf

NBDELG (New Brunswick Department of Environment and Local Government) 2022. Environmental Management Program for Land Based Finfish Aquaculture Version 2. Pending Publication.

NBDELG (New Brunswick Department of Environment and Local Government) 2004a. Additional Information Requirements for Aquaculture Facilities. Retrieved from: https://www2.gnb.ca/content/dam/gnb/Departments/env/pdf/EIA-EIE/SectorGuidelines/AquacultureFacilities.pdf

NB DERD, 2018a. Protected Natural Areas. Extracted from: https://www2.gnb.ca/content/gnb/en/departments/erd/natural\_resources/content/ForestsCrownLands /content/ProtectedNaturalAreas/WhatIsAProtectedNaturalArea.html

NBDERD, 2018b, Definition. Extracted from:

https://www2.gnb.ca/content/gnb/en/departments/erd/natural\_resources/content/wildlife/content/Gen eralStatusWildSpecies/definitions.html

NBDNR, 2007. *Our Landscape Heritage: The Story of Ecological Land Classification in New Brunswick*. Extracted from: <u>https://www2.gnb.ca/content/dam/gnb/Departments/nr-</u>rn/pdf/en/ForestsCrownLands/ProtectedNaturalAreas/OurLandscapeHeritage/ForewordIntroductione.pdf

Province of New Brunswick Department of Environment 2012. Watercourse and Wetland Alteration Technical Guidelines

Rampton, V.N. 1984. Generalized surficial geology map of New Brunswick Department of Natural

Resources and Energy, Minerals. Policy and Planning Division. NR-8 (scale 1:500 000)

Service New Brunswick, 2015. GeoNB Database. Retrieved from: http://www.snb.ca/geonb1/e/index-E.asp





Statistics Canada. Census Profile. 2020 Census. Statistics Canada Catalogue Retrieved from http://www12.statcan.gc.ca/census-recensement/2016/dp-pd/prof/details/page.cfm

Statistics Canada. National Household Survey (NHS) Profile2011 National Household Survey. Statistics Canada Catalogue no. 99-004-XWE. Ottawa. Released September 11, 2013. Retrieved from <a href="http://www12.statcan.gc.ca/nhs-enm/2011/">http://www12.statcan.gc.ca/nhs-enm/2011/</a>

Tim's J. & Craig N. 1995. Environmentally Significant Areas in New Brunswick (NBESA). NB Dept of Environment & Nature Trust of New Brunswick Inc.

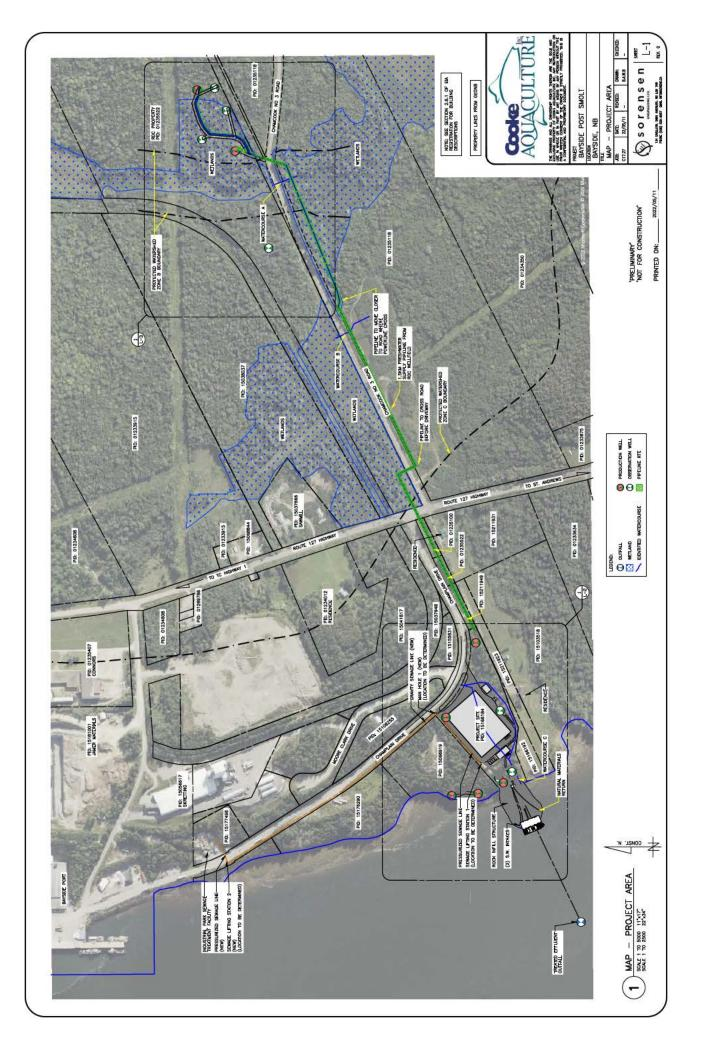
Wright D.G. 1998 GUIDELINES FOR THE USE OF EXPLOSIVES IN OR NEAR CANADIAN FISHERIES WATERS, DFO

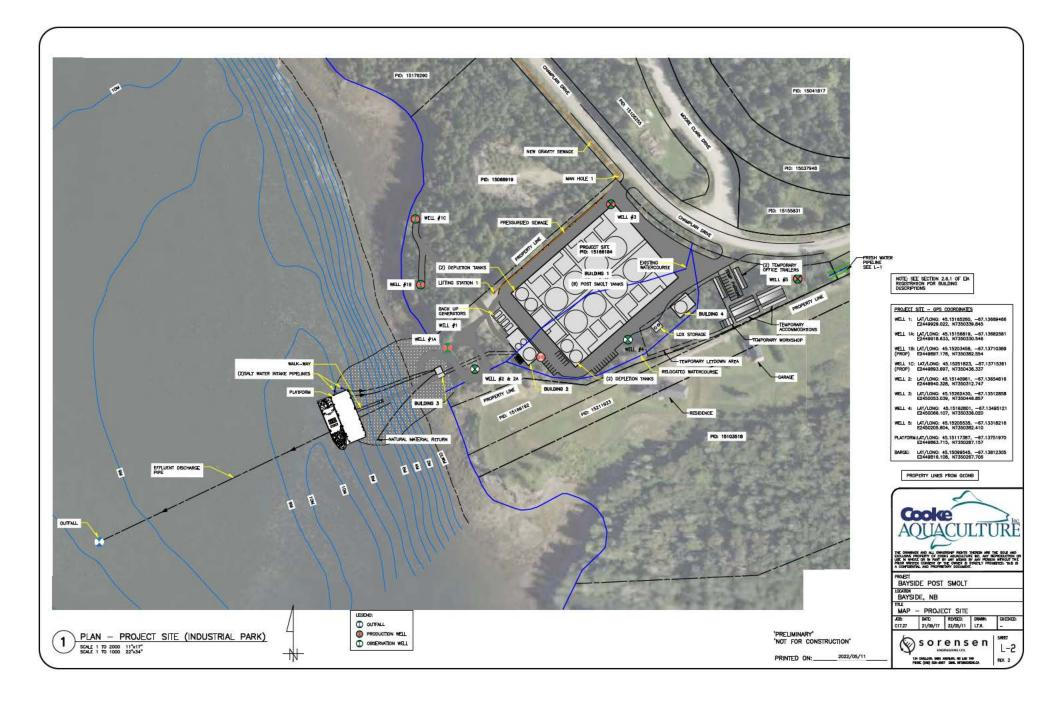


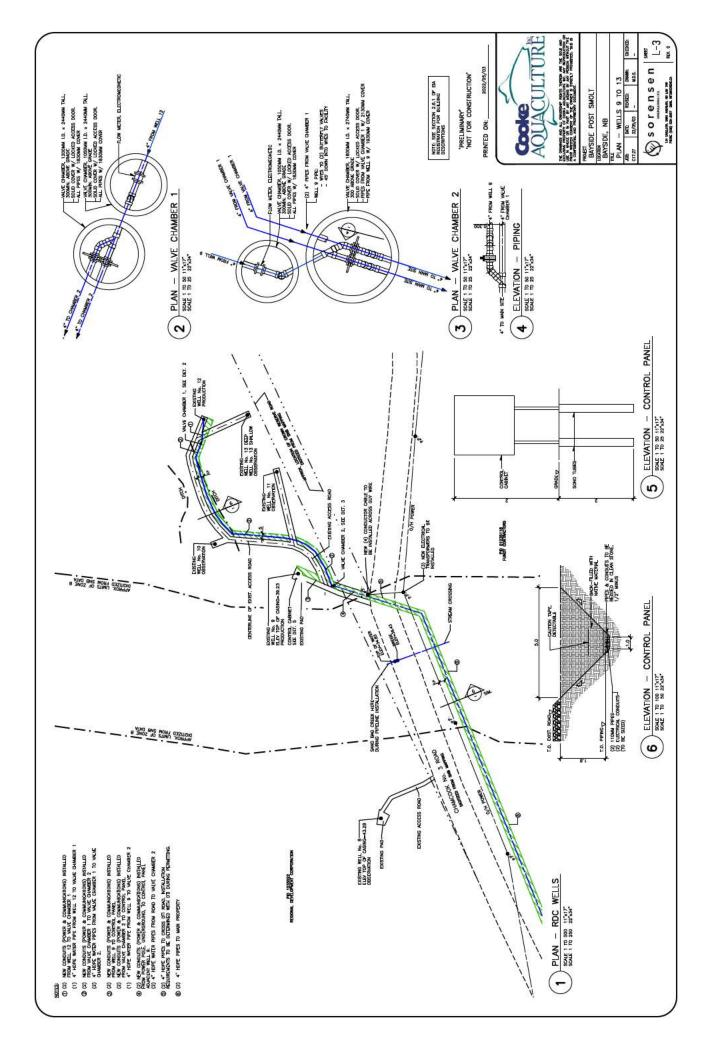


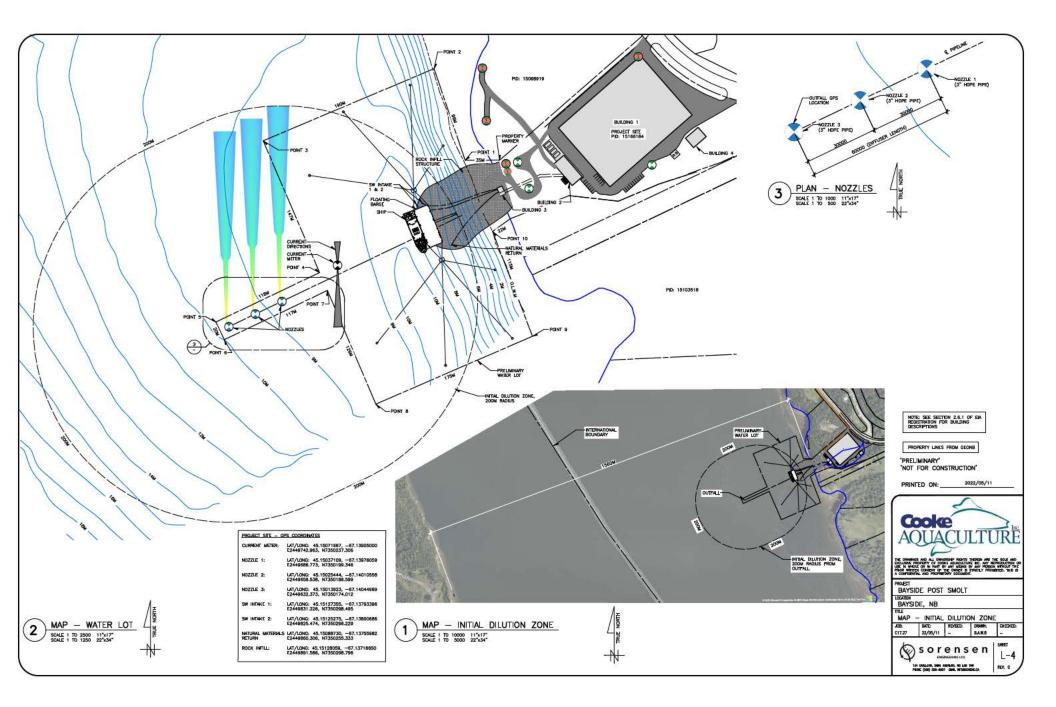
#### 10. DRAWINGS

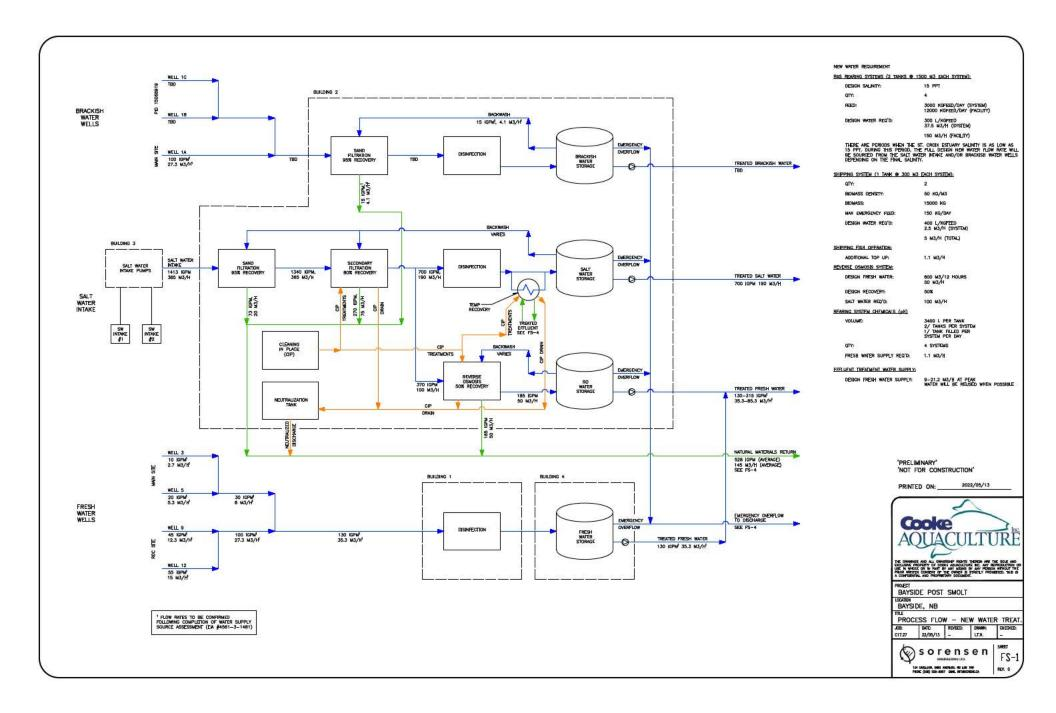
Sheet L-1: Map - Project Area Sheet L-2: Map - Project Site Sheet L-3: Map - Wells 9 to 13 Sheet L-4: Map - Initial Dilution Zone Sheet FS-1: Process Flow – New Water Treat. Sheet FS-2: Process Flow - Rearing Systems Sheet FS-3: Process Flow – Shipping Systems Sheet FS-4: Process Flow - Effluent Sheet FS-5: TSS & Nutrient Pathways Sheet SK103: Level 2.0 to 2.3 Sheet SK201: Elevations Sheet SK902: Rendered Building Section Sheet SK905: Rendered Post Smolt Tanks Sheet SK301: EW Sections Sheet SK303: NS Sections Sheet D-30: Building 3 - Plans & Section

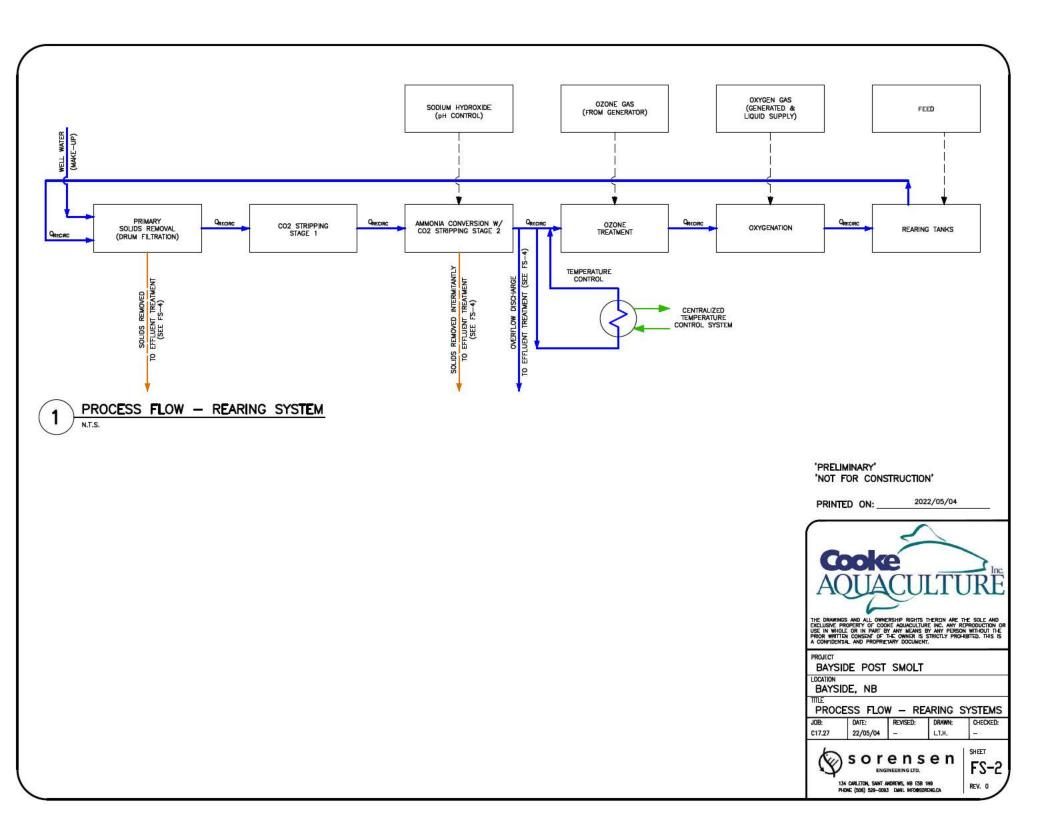


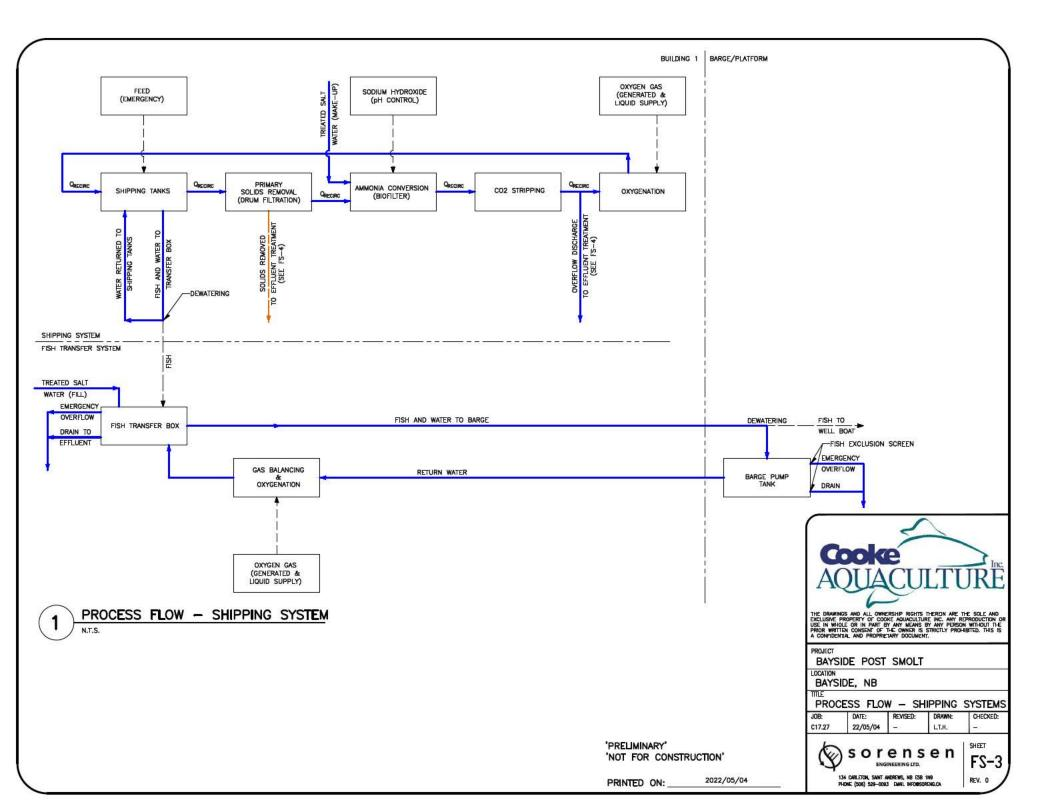


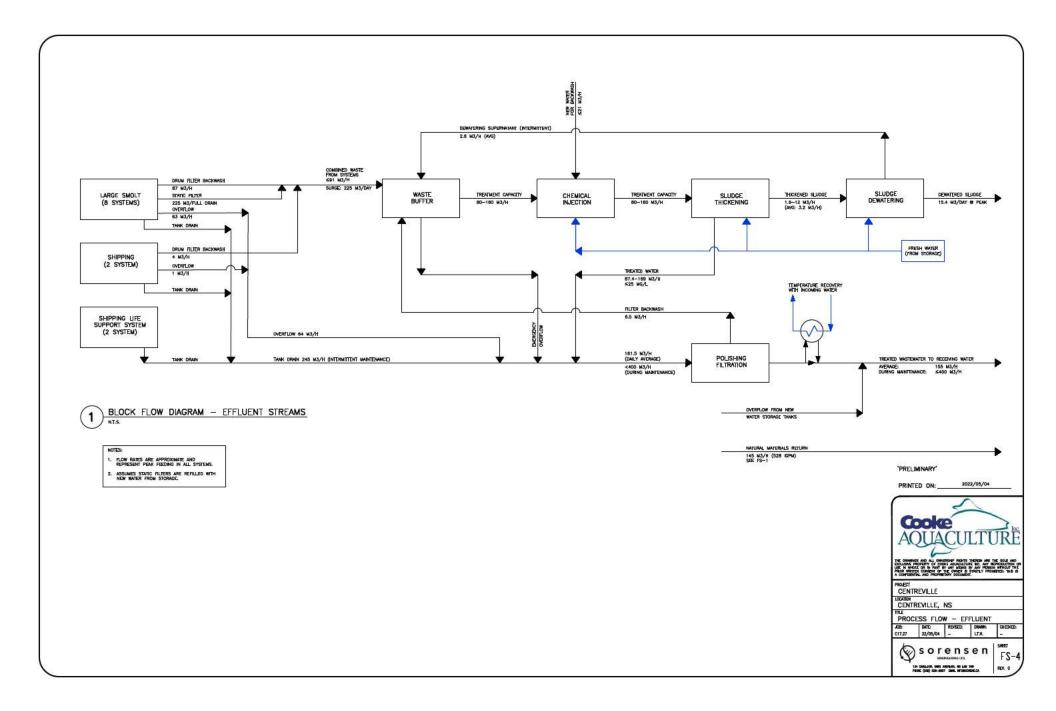


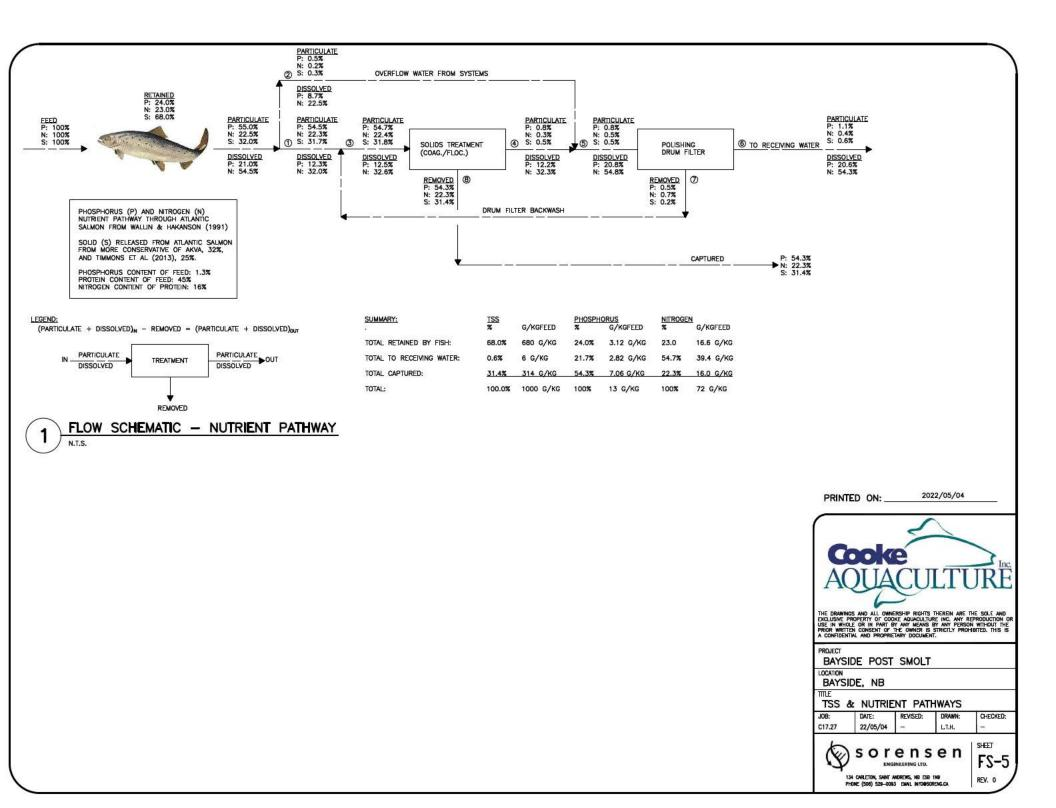


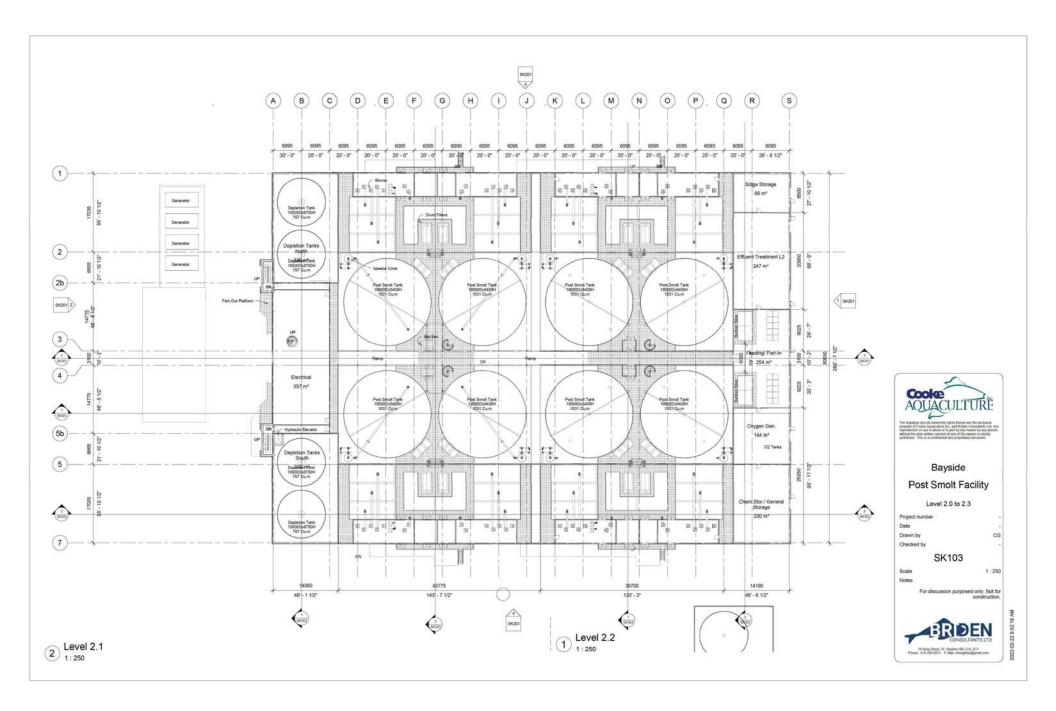


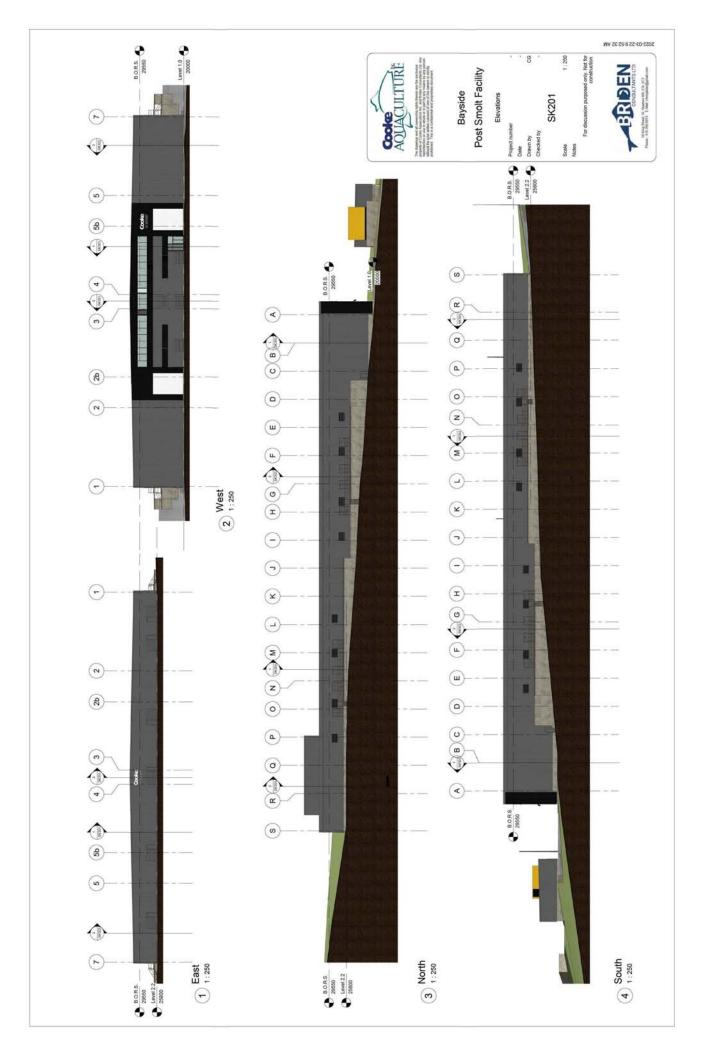







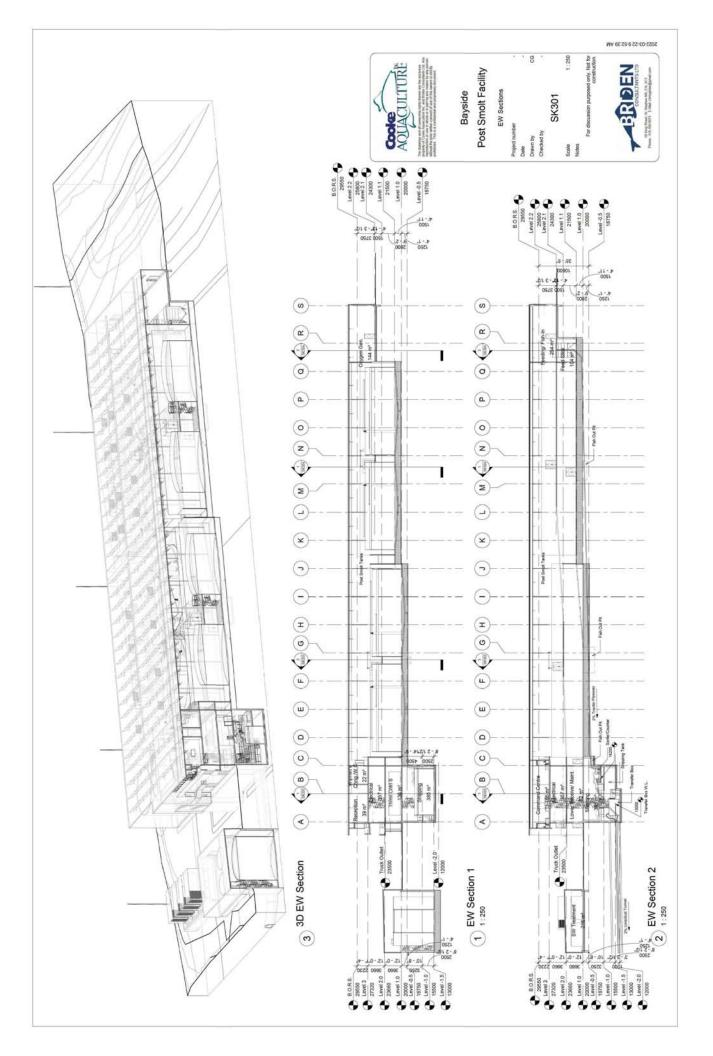


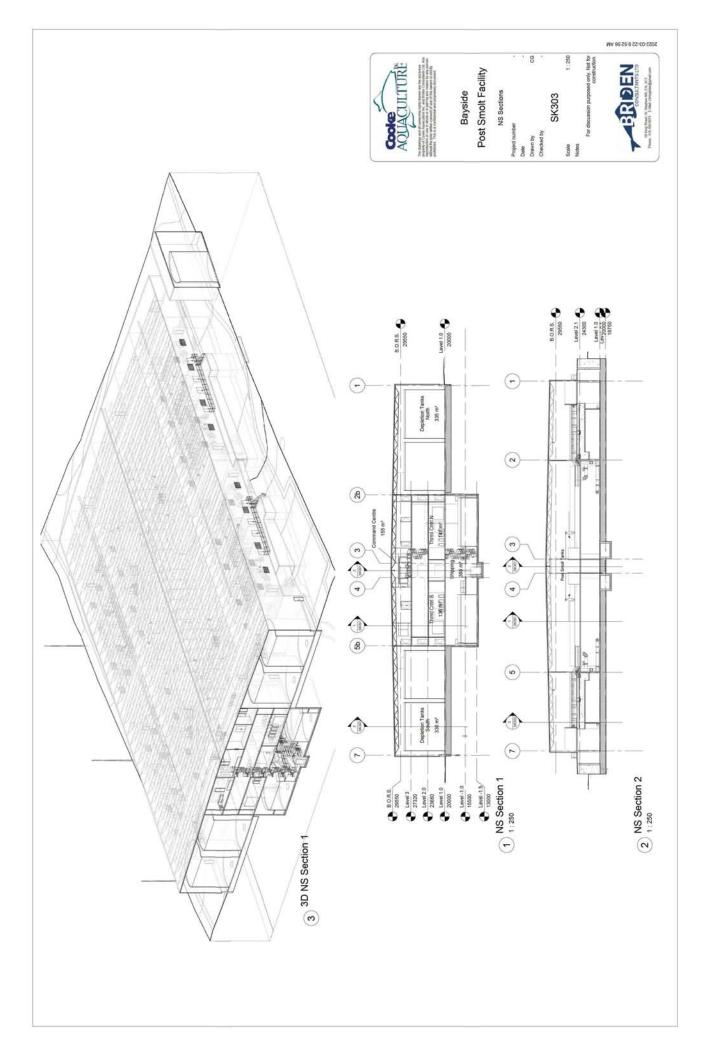


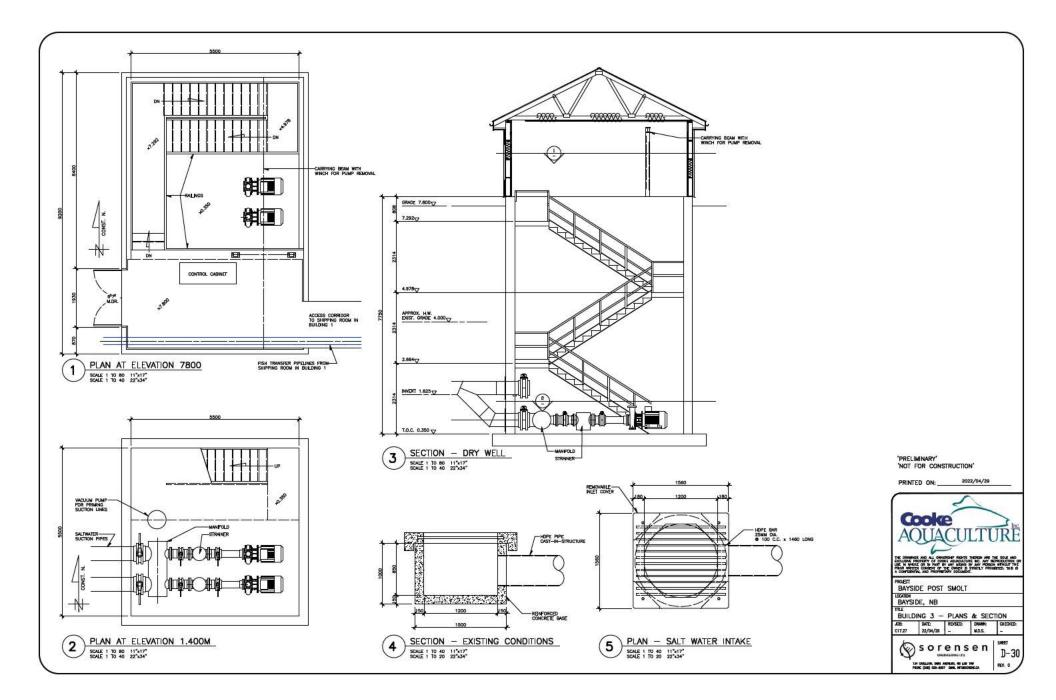












May 2022



### Appendix A Water Supply Source Assessment



Water Supply Source Assessment is ongoing, the determination of WSSA EIA #4561-3-1481 will be addended when complete.



## Appendix B Effluent Discharge Objectives Report

## Establishment of

# Numerical Effluent Discharge Objectives

## For

## The Bayside Post-Smolt Facility

Project: C17.27 Bayside - Post Smolt



KELLY COVE SALMON A DIVISION OF COOKE AQUACULTURE 669 MAIN STREET BLACKS HARBOUR NEW BRUNSWICK, CANADA E5H 1K1



134 CARLETON STREET SAINT ANDREWS NEW BRUNSWICK, CANADA E5B 1N9

PREPARED FOR:

PREPARED BY:

May 4, 2022



## Table of Contents

1.	Intro	oduction3
2.	Rece	eiving Environment3
2	2.1.	Location
2	2.2.	Hydrodynamics
2	2.3.	Water Quality (Historical)
3.	Para	ameters of Potential Concern7
Э	8.1.	Available WQG for Parameters of Potential Concern
З	3.2.	Derivation of Nutrient Water Quality Objectives
4.		Local Nutrient Effects (CORMIX)15
4	1.1.	Outfall Nozzle Design Considerations
4	1.2.	Outfall Depth Considerations
4	1.3.	Effluent Parameters
4	1.4.	Model Parameters
4	4.5.	CORMIX Modeling Results
5.		Estimated Global Effects20
5	5.1.	Flushing Rate
5	5.2.	Flushing Time
5	5.3.	Summary of Global Effects
6.		Discussion on Modelling
7.		Conclusion23
Wo	orks Ci	ted24
Ар	pendix	x25



### 1. Introduction

Cooke Aquaculture Inc is planning a new, state-of-the-art land-based aquaculture facility in Bayside, NB, referred to as the Bayside Post-Smolt Facility. The proposed Bayside Post-Smolt Facility will rear Atlantic Salmon, a species known for its sensitivity to water quality, to >300 g, reducing the time the fish need to spend at sea.

The facility will discharge treated effluent via a discharge pipe extending into the St. Croix Estuary as illustrated in drawing L-4. Waste streams from the facility will include process water originating in the recirculating aquaculture systems (RAS), sewage, and storm water. This report covers the process water discharge associated with fish rearing systems operation only. The sewage and storm water are not a component of the discharge described in this report, those streams are addressed separately.

This report will follow the *Process for Deriving Effluent Quality Limits* using the *Use-Protection Approach*, whereby the receiving water system has some capacity to assimilate anthropogenic waste without adversely affecting designated water uses. Given the receiving environment is a saltwater estuary, designated water uses include: commercial and recreational navigation, public recreational use, and commercial and recreational fishing activities, in addition to aquatic habitat.

Canadian Water Quality Guidelines (WQG) will be used where possible to derive Water Quality Objectives (WQO) directly. British Columbia produced a summary of approved Water Quality Guidelines, hereafter referred to as BC WQG; these guidelines provide additional context for some of the parameters. The majority of the WQOs may be derived directly according to section 5.1 of the Guidance Document *Guidance on the Site-Specific Application of Water Quality Guidelines in Canada: Procedures for Deriving Numerical Water Quality Objectives* (CCME, 2003), hereafter referred to as the Guidance Document. Where no WQGs are available, in this case for nutrients, WQOs are derived based on the assimilative capacity of the estuary.

### 2. Receiving Environment

#### 2.1. Location

The Bayside Post-smolt facility will be located in the Champlain Industrial Park, in Bayside, New Brunswick. The facility's property is on the eastern shore of the St. Croix estuary. The St. Croix estuary will serve as both the facility's source of salt water and the receiving environment for its discharge. The location is illustrated in Figure 1, taken from GeoNB.

#### 2.2. Hydrodynamics

The St. Croix estuary is considered un-steady state on two time-scales: seasonally and daily. Seasonally, freshwater discharge varies from an average of 54.9 m<sup>3</sup>/s in September to 161.8 m<sup>3</sup>/s in April causing shifts in salinity varying from 15-32 ppt. Daily, tidal cycles cause the water level in the estuary to change by 6 m on average, with spring tides up to 8 m, twice per day. This creates a hydrodynamically complex system.

#### 2.2.1. Estuary Flushing

The hydrodynamic characteristics of the receiving water body have been established by the Department of Fisheries and Oceans (DFO). In 1983, Trites and Garrett used the freshwater fraction from the St. Croix



PROJECT: C17.27 Version 1 DATE: 13/05/2022 PAGE: 4 OF 29



Figure 1 - Project Location

River and the estuary's salinity to estimate the flushing time of the estuary as 8 days, defined as "time taken for the river flow to replace the "freshwater fraction," which is the amount of freshwater required to produce the observed salinity by dilution of the external (Passamaquoddy Bay) water".

This concept of flushing time is based on the steady state mass balance with respect to fresh water. Since the Estuary maintains a pseudo-steady state salinity (there is a relative stability to the salinity in the estuary), the amount of freshwater coming into the estuary must approximately equal the freshwater leaving the estuary. Given the "vigorous mixing that occurs in the St. Croix Estuary" (Trites & Garrett, 1983), a proportional quantity of salt water must also be leaving the estuary. Therefore, the hydraulic retention time (HRT) of the estuary can be approximated to be 8 days as well.

Gregory, et al. (1993) established the estuary volume, mean tide, as  $406.0 \times 10^6 \text{ m}^3$ . Given an HRT of 8 days, this would mean a daily flushing volume of 50.75 x  $10^6 \text{ m}^3$ /day. Gregory et al. (1993) provides average monthly freshwater discharge values, using these values, we can estimate the "worst case scenario" HRT using the lowest monthly value (September):

$$HRT_{Avg} = 8 \ days = \frac{V_{Freshwate ,estuary}}{Q_{Freshwate ,AVG}}$$
$$HRT_{LOW} = \frac{V_{Freshwate ,estuary}}{Q_{Freshwate ,AVG}} \times \frac{Q_{Freshwate ,AVG}}{Q_{Freshwate ,LOW}} = 8 \ days \times \frac{82.8 \frac{m^3}{s}}{54.9 \frac{m^3}{s}} = 12.1 \ days$$
$$Daily \ Flushing \ Volume_{LOW} = \frac{V_{Estuary}}{HRT_{LOW}} = \frac{406.0 \times 10^6 \ m^3}{12.1 \ days} = 33.65 \times 10^6 \frac{m^3}{day}$$

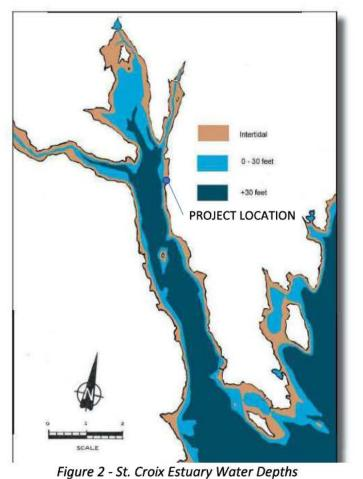
PROJECT: C17.27 Version 1 DATE: 13/05/2022 PAGE: 5 OF 29



The average and worst-case flushing volumes can be used to estimate the global impact of the proposed facility on the Estuary as a whole, see section 3.2.

In 1993, the estuary was more fully described by Gregory, et al. This group estimated the flushing rate differently, as the hours required for "a tracer to be reduced to approximately a third of its initial concentration" and found it to be 24.5 hours. At this dilution rate, a tracer would be diluted to less than 1% after 5 days. To be conservative in our calculations, we will assume a 50% reduction of the initial concentration in one day.

For this analysis, two methods will be used to estimate global impact on the Estuary: (1) Flushing rate (modified Gregory et al., (1993)) in which a tracer would be reduced by half within 24 hours and (2) flushing time (Trites & Garrett, 1983) in which daily flushing volumes of 50.75 x  $10^6$  m<sup>3</sup>/day and  $33.6 \times 10^6$  m<sup>3</sup>/day will be used.



#### 2.2.2. Current Data

Sweeney International Marine Corp (SIMCorp) deployed an Acoustic Doppler Current Profiler (ADP) along the eastern side of the St. Croix Estuary approximately 190 m offshore. As shown in Figure 3, the predominant flow direction is South in the direction of the Passamaquoddy Bay with current speeds averaging 0.248 m/s across all depths. This average current speed aligns with data from Gregory et al., (1993) who indicated an average current speed of 0.25 m/s. Current data was collected over the course of 34 days, current speed and direction was recorded at 1 m depth intervals.

#### 2.3. Water Quality (Historical)

The proponent plans to start an ambient water quality monitoring program in 2022 which will assess background levels of the parameters of concern discussed in section 2. Based on two sets of water quality samples taken in March 2018 and December 2021 and data logging in 2018-2019, average ambient water quality parameters are summarized below in table 1. The water quality monitoring program will include the following parameters, monitored monthly on the ebb tide:

6. TSS
7. pH
8. Dissolved Oxygen
9. BOD <sub>5</sub>
10. Chlorophyll a



COMMENTE CURRENT ROSE PLO Smolt Production Facility Intake/Outflow, Bayside, NB Depth Averaged Current Speed and Direction NORTH 25% DATA PERSOD Start Date: 2018-02-15 End Date: 2018-03-21 20% 15% **PROFILE COUNT** 30159 10% AVG. CLERED SPEED 24.77 cm/s COMPANY NAME WEST EAST Sweeney International Marine Corp. MODELER CURRENT SPEED Marshall M. Elsemore (cm/s) DATE >= 48.0 42.0 - 48.0 2018-03-22 36.0 - 42.0 30.0 - 36.0 24.0-30.0 18.0 - 24.0 12.0 - 18.0 6.0 - 12.0 00-50 SOUTH FROLECTING SW2017-128 Depth Averaged Current Class Frequency Distribution Smott Production Facility Intake/Outflow, Bayside, NB - February 15 to March 21, 2018 30-25 20 18.6 16.6 15.2 15 125 12.5 16 10 7.8 6.4 5.9 ō 24.0 - 30.0 Current Class (cm/s) >= 48.0 0.0 - 6.0 60-120 12.0 - 18.0 18.0-24.0 30.0 - 38.0 36.0-42.0 42.0-48.0

Figure 3: Average Current Data 190 m offshore from the project site



Parameters	Concentration
Total Nitrogen (N) <sup>1,2</sup>	0.313 mg/L
Nitrate + Nitrite <sup>2</sup>	< 0.05 mg/L
Ammonia-N (NH <sub>3</sub> -N) <sup>2</sup>	< 0.05 mg/L
Total Phosphorus (P) 1,2	0.024 mg/L
Salinity <sup>3</sup>	12.7 to 31.0 ppt
Temperature <sup>3</sup>	-0.9 to +18.1°C
pH <sup>2</sup>	7.85
A	1 30010 2010 D-t-

#### Table 1: Historical Water Quality Data

<sup>1</sup>March 2018 <sup>2</sup>December 2021 <sup>3</sup>2018-2019 Data Logging

### 3. Parameters of Potential Concern

The first step in establishing numerical WQOs is identifying parameters of potential concern related to the discharge. Effluent from land-based aquaculture facilities inherently exhibit minimal direct risk to aquatic species as the waste streams from the facility originate in rearing tanks with water quality optimized for fish health. The primary concern associated with this discharge is indirect impacts on aquatic health. The Parameters of potential concern are:

- Nitrogen (N)
- Phosphorous (P)
- 5-day Biochemical Oxygen Demand (BOD<sub>5</sub>)
- Dissolved Oxygen (DO)
- Chlorophyll a
- Total Suspended Solids (TSS)
- Salinity
- Temperature
- pH
- Treatments

#### 3.1. Available WQG for Parameters of Potential Concern

#### 3.1.1. Nitrogen

Nitrogen is present in the discharge in the following forms: Nitrate-N (NO<sub>3</sub>-N), Nitrite-N (NO<sub>2</sub>-N), Ammonia-N (NH<sub>3</sub>-N), and organically bound nitrogen. Total Nitrogen is a measure of the sum of these components.

#### 3.1.1.1. Nitrate

Nitrate is the least toxic nitrogenous compound present in water and the most readily available source of nitrogen for aquatic plants in well oxygenated systems. The CCME WQG for protection of Marine Aquatic life is 200 mg<sub>Nitrate-N</sub>/L (long term), 1500 mg<sub>Nitrate-N</sub>/L (short term). The long-term guideline is proposed for the WQO. Considering the Total Nitrogen WQO (section 3) is less than this value, the WQO of Total Nitrogen supersedes that of Nitrate.

3.1.1.2. Nitrite

Nitrite is the intermediate of the nitrification reaction prominent in RAS. In freshwater, nitrite exhibits toxicity at low levels (0.060 mg/L), however, the increased chloride concentrations



present in brackish-marine water provide protection against nitrite toxicity (Boyd, 2014). There is no WQG for nitrite in marine environments.

#### 3.1.1.3. Ammonia

Ammonia toxicity is directly related to the temperature, pH, and salinity of the receiving water as these factors effect the equilibrium between ionized and un-ionized ammonia. The receiving water (St. Croix River) experiences seasonal fluctuations in salinity from 15-32 ppt and temperatures from 3-20°C. This indicates a WQG of 0.98  $mg_{NH3-N}/L$  (Long term) and 6.5  $mg_{NH3-N}/L$  (Short Term) @ pH 8.0, 15 ppt, 20°C (BC MOE, 2021). The long term guideline (0.98 mg/L) is proposed for the WQO, though consideration will be given for the pH, salinity, and temperature of the receiving water.

#### 3.1.1.4. Eutrophication

Nutrient over-enrichment in marine environments can lead to eutrophication of the waterbody which can have adverse effects on the local flora and fauna. In marine environments, nitrogen is commonly the limiting nutrient (CCME, 2007). Unlike toxic compounds which have a relatively simple method of determining WQG, nutrient limits are more complicated. See section 3.2 for further discussion on determining WQOs to prevent nutrient over-enrichment.

#### 3.1.2. Phosphorous

Phosphorus is present in aqueous environments as inorganic phosphorus, particulate organic phosphorus, and dissolved organic phosphorus. The most significant form of phosphorus bio-available to plants is inorganic phosphorus in the form of orthophosphate ( $PO_4^{3-}$ ). Total phosphorus (TP) represents all forms of phosphorus and is the recommended parameter for analysis (CCME, 2004). Phosphorus is typically the primary concern in freshwater, whereas Nitrogen is commonly the limiting nutrient in marine environments. There is no data indicating a toxic concentration of Phosphorus, rather, phosphorus is a parameter of potential concern due to the risk of over-enrichment of nutrients. See section 3.2 for further discussion on determining WQOs to prevent nutrient over-enrichment.

#### 3.1.3. BOD<sub>5</sub>

Biochemical Oxygen Demand (BOD<sub>5</sub>) is a measurement of the amount of oxygen consumed by microorganisms over a 5-day period at 20°C. This measurement has important implications for the dissolved oxygen of the receiving water; if an effluent with high BOD<sub>5</sub> is discharged into a receiving water body, particularly one with insufficient mixing, the dissolved oxygen in the receiving water could decrease, leaving less oxygen available for higher forms of aquatic life. (EPA, 2012). The Canadian Council of Ministers of the Environment (CCME) does not state a WQG for BOD<sub>5</sub>, however, McNeely et al (1979) suggest a guide for BOD<sub>5</sub> concentrations where 4 mg/L is reasonably clean and greater than 10 mg/L is considered polluted. The analytical detection limit for BOD<sub>5</sub> in salt water is 6 mg/L (provided by Peter Crowhurst, Inorganic Analytical Services Director, RPC Fredericton). Based on the Guidance Document, the analytical limit of quantification must be below the WQO, preferably by a factor of 2 or more. The WQO for BOD<sub>5</sub>, therefore, is proposed to be 10 mg/L, a factor of 1.7 times the analytical limit.



#### 3.1.4. Chlorophyll a

Chlorophyll is a component of plant cellular biology that allows plants to photosynthesize for energy production. Chlorophyll *a* is the predominant form of chlorophyll found in aquatic plants/algae and so it can be used as a measure of the population of algae growing in the water. This can then be used as an indicator for eutrophication; a higher algal population indicates a higher risk for low dissolved oxygen and the potential for toxins produced by some algal populations. No CCME water quality guideline exists for chlorophyll *a*, in the BC WQG, there is mention of chlorophyll *a*, however it is exclusive to freshwater streams. Bricker et al. (1999) suggest four ranges of chlorophyll *a*, used by National Oceanic and Atmospheric Administration (NOAA) and found in the *Canadian Guidance Framework for the Management of Nutrients in Nearshore Marine Systems* (CCME, 2007):

Degree of Eutrophication	Chl a (µg/L)
Low	0-5
Medium	5-20
High	20-60
Hypereutrophic	> 60

Table 2: Chlorophyll a guidelines (Bricker et al., 1999)

The facility is not expected to produce chlorophyll *a* as it will be enclosed in an insulated building using groundwater and disinfected salt water. There is no WQO recommended for this parameter as it will not be discharged from the facility.

#### 3.1.5. Dissolved Oxygen

Dissolved oxygen is a vital component of a water column, as alluded to in the previous section on BOD<sub>5</sub>. The CCME guidelines provide a minimum of 8 mg/L Dissolved oxygen in marine and estuarine waters. Depression of DO below the recommended value should only occur as a result of natural processes. When the natural DO level is less than the recommended interim guideline, the natural concentration should become the interim guideline at that site. When ambient DO concentrations are >8.0 mg/L, human activities should not cause DO levels to decrease by more than 10% of the natural concentration expected in the receiving environment at that time. The recommended WQO for Dissolved Oxygen is 8 mg/L.

#### 3.1.6. Total Suspended Solids (TSS)

Total Suspended Solids is a measure of the concentration of suspended particle greater than  $0.45\mu m$  in a water sample. Suspended solids can indicate increased turbidity and can damage fish gills. CCME provides the following guideline with respect to suspended sediments:

"Maximum increase of 25 mg/L from background levels for any short-term exposure (e.g., 24-period). Maximum average increase of 5 mg/L from background levels for longer term exposures (e.g., inputs lasting between 24 h and 30 d)".

Based on this, the WQO is recommended to be less than 5 mg/L increase above background levels.

#### 3.1.7. Salinity

Salinity refers to the amount of dissolved salts, predominantly sodium and chloride, that are present in water (Thompson, Gates, & Thompson, 2020). The CCME guideline suggests that



human activities should not cause the salinity of marine and estuarine waters to fluctuate by more than 10% of the natural level expected at that time and depth. The WQO for salinity is proposed to be <10% variation from ambient salinity.

#### 3.1.8. Temperature

The temperature of the receiving water naturally varies seasonally. The CCME guideline recommends:

"Human activities should not cause changes in ambient temperature of marine and estuarine water to exceed  $\pm 1^{\circ}$ C at any time, location, or depth. The natural temperature cycle characteristic of the site should not be altered in amplitude of frequency by human activities."

The recommended WQO for temperature is < 1°C change to the receiving water.

#### 3.1.9. pH

pH is the measure of acidity or basicity of a fluid, calculated using the concentration of the hydrogen ion. The pH of water can have various effects on aquatic life, particularly relating to toxicity of metals and compounds such as ammonia. The CCME Guideline recommends:

"The pH of marine and estuarine waters should fall within the range of 7.0 - 8.7 units unless it can be demonstrated that such a pH is a result of natural processes. Within this range, pH should not vary by more than 0.2 pH units from the natural pH expected at that time. Where pH is naturally outside this range, human activities should not cause pH to change by more than 0.2 pH units from the natural pH expected at that time, and any change should tend towards the recommended range."

The recommended WQO for pH is 7.0-8.7.

#### 3.1.10. Treatments

Treatments at the facility, including drugs and pesticides, will be limited to those directed by a veterinarian based on fish health and will be limited to those fully approved for use or permitted to be used under special circumstances by Health Canada. See attached list from the Government of Canada website of fully approved products. https://www.canada.ca/en/health-canada/services/drugs-health-products/veterinary-drugs/legislation-guidelines/policies/list-veterinary-drugs-that-authorized-sale-health-canada-use-food-producing-aquatic-animals.htmle

Direct adoption of generic WQG is not appropriate for nutrients such as nitrogen and phosphorus as the nature of the risk of over-enrichment of nutrients precludes generic WQG; different receiving water bodies have different capacities to assimilate anthropogenic wastes. Establishment of WQOs for these parameters (Nitrogen and Phosphorus) require additional derivation considering site specific conditions.

#### 3.2. Derivation of Nutrient Water Quality Objectives

The over-arching goal of the WQOs for nutrients is to prevent eutrophication in the receiving waters. Every waterbody has a certain assimilative capacity, defined as "the maximum emission an area can take without violating the permissible pollutant standards" (Panda & Nagendra, 2017). In this case, the "permissible pollutant standards" are based on maintaining designated water uses; specifically, mitigating



the risk of eutrophication. This assimilative capacity, when referring to nutrient loads, is a combination of flushing rates and biological uptake/consumption. For the purposes of this report, only flushing rates will be considered making these calculations inherently conservative.

Eutrophication is defined as "the overabundance of nutrients in a body of water that results in harmful algal blooms, fish kills, and in some cases ecosystem collapse". To limit the "overabundance of nutrients", also referred to as the over-enrichment of nutrients, the WQO at the edge of the initial dilution zone (IDZ) should not result in an overall change in trophic level of the receiving water and should also not create sustained, localized over-enrichment of nutrients to mitigate the risk of localized algal blooms.

The duration of eutrophic conditions influences the risk of algal blooms and eutrophication. Given the division rate of *Alexandrium* sp. (48-80 hours per division) (Taroncher-Oldenburg, Kulis, & Anderson, 1997), elevated nutrients need to persist for a time scale of days to provide conditions favourable for an algal bloom. Periodic instances of < 24 hours of localized elevated nutrient levels are considered low risk given the significant flushing and relatively small footprint of the initial dilution zone. On a larger scale, concentration of nutrients in the estuary should be limited by ensuring nutrient discharges do not exceed the receiving water's assimilative capacity, to reduce the risk of large-scale algal blooms.

We, therefore, suggest two nutrient thresholds: a local nutrient threshold to be applied to the edge of the initial dilution zone, and a global nutrient threshold to be considered for the waterbody as a whole.

On a local level, the nutrients that are discharged from the facility mix with the receiving water to create somewhat elevated nutrient concentrations at the outlet of the discharge pipe, diluting to some final concentration at the edge of the initial dilution zone. For toxic substances, these dilution zones are extremely important as they represent an area in the water column which could cause harm to aquatic life. For nutrients, the impact of the initial dilution zone is limited to sustained concentrations.

On a global level, the overall estuarine conditions should be considered. The nutrients discharged from the facility will flush out of the estuary over time based on the flushing rate described in section 3.1.2. This flushing is a partial measure of assimilative capacity of the estuary. For the purposes of this analysis, the other primary aspect of assimilative capacity, biological consumption of nutrients, will not be considered, making this analysis inherently conservative.

Various researchers have suggested nutrient concentration ranges associated with recommended nutrient level categories; Bricker et al. (1999) suggest the following table, used by National Oceanic and Atmospheric Administration (NOAA) and found in the *Canadian Guidance Framework for the Management of Nutrients in Nearshore Marine Systems* (CCME, 2007):

Degree of Eutrophication	Total Dissolved N (mg/L)	Total Dissolved P (mg/L)
Low	0-0.1	0-0.01
Medium	0.1-1.0	0.01-0.1
High	>1.0	>0.1
Hypereutrophic	-	⊆ā.

Table 3: Nutrient Ranges for Degree of Eutrophication in Marine Environments (Bricker, Clement, Pirhalla, Orlando, & Farrow, 1999)



#### 3.2.1. Local Nutrient Threshold (Initial Dilution Zone)

Based on the historical water quality parameters, nitrogen and phosphorus concentrations fall in the lower portion of the "medium eutrophication" range. The midpoint of the medium eutrophication range (0.55 mg/L Nitrogen and 0.055 mg/L Phosphorus) is recommended for the local nutrient threshold.

The initial dilution zone (IDZ) for the discharge features several dynamic characteristics, such as water depth, flow velocity, and flow direction; all of which vary with the tide. For this reason, it is common practice with near-field modeling to model two scenarios to illustrate the conditions at the edge of the IDZ, with the understanding that these conditions are not steady-state: (1) average mixing scenario and (2) worst case scenario in which conditions are more favourable 90% of the time.

Regulatory thresholds are typically assessed at average conditions with worst case conditions included as an additional model for context. This contextual model is important to ensure that worst case conditions do not create an environment that adversely effects aquatic life, however, as previously discussed, periodic (<24 hours) instances of elevated nutrients (nitrogen and phosphorus) do not pose significant risk to the receiving environment.

The areal extent of the IDZ will be limited to 200 m from the outfall as shown in drawing L-4. The expected width of the plume will be further defined through CORMIX modelling described in more detail in section 4.

#### 3.2.1.1. Average Mixing Scenario

To assess the proposed facility's local impact within the initial dilution zone, the average conditions at the edge of the initial dilution zone should be less than the local nutrient thresholds (0.55 mg/L Nitrogen, 0.055 mg/L Phosphorus).

To model this scenario, a CORMIX simulation will be completed based on average tidal conditions (average current velocity, mid-tide such that 50% of the time conditions are more favourable) when the facility is at peak nutrient discharge. This average is inherently conservative as the proposed facility will only be at peak nutrient discharge for two periods of 5 weeks each in spring and fall, the true average conditions are closer to 60% of peak nutrient discharge.

#### 3.2.1.2. Worst Case Mixing Scenario

For context, a second model will be completed based on worst case tidal conditions (low current velocity, near low tide such that >90% of the time conditions are more favourable) when the facility is at peak nutrient discharge. This means that, of the 12.8 hour tide, for more than 11.5 hours the concentration at the edge of the initial dilution zone is lower than modelled. Given the relatively short time frame that these worst-case conditions would exist, impacts on the receiving environment due to periodic elevated nutrient concentrations are not anticipated.

#### 3.2.2. Global Nutrient Threshold

The same threshold (0.55 mg/L Nitrogen and 0.055 mg/L Phosphorus) is recommended for the global nutrient threshold; however, it is imprudent to allow one facility to increase the global nutrient concentration to this threshold. Rather, the proposed facility nutrient discharge should be limited to allow for future development along the St. Croix Estuary. For this reason, a limit of 5% of the remaining assimilative capacity of the receiving water is recommended to be allocated to the proposed facility, this



will leave adequate assimilative capacity for future development. The remaining assimilative capacity is defined as:

$$\Delta C_{Global Assimilative Capacity} = (C_{Threshold} - C_{Ambient})$$

For Nitrogen:

$$\Delta C_{Global Allowed} = \left(0.55 \frac{mg}{L} - 0.31 \frac{mg}{L}\right) \times 5\% = 0.012 \frac{mg}{L}$$

For Phosphorus:

$$\Delta C_{Global Allowed} = \left(0.055 \frac{mg}{L} - 0.024 \frac{mg}{L}\right) \times 5\% = 0.00155 \frac{mg}{L}$$

To verify that the proposed facility will not have a global impact greater than those described above, we can estimate the overall increase to the St. Croix Estuary using the two methods outlined in section 3.1.2: (1) Flushing rate (Gregory, Petrie, Jordan, & Langille, 1993) and (2) Flushing Time (Trites & Garrett, 1983). Determination of the global nutrient threshold is described in section 5.

#### 3.2.3. Summary of WQOs

Based on Water Quality Guidelines from CCME and the BC Water Quality Guideline series as well as the discussed derivation of nutrient WQOs, the following Water Quality Objectives for the proposed facility outfall is recommended.

	Water Qualit	Recommended		
Parameters	CCME Marine WQG	BC WQG	WQO at Edge of IDZ	
Total Nitrogen (N)	-	( <del>=</del> )	0.55 mg/L <sup>3</sup>	
Nitrate (NO₃-̄N)	200 mg/L	3.7 mg/L	200 mg/L See Total Nitrogen	
Nitrite (NO2 <sup>3-</sup> -N)	No Data	None	None	
Ammonia (NH₃-N)	No Data	Variable	0.98 mg/L <sup>1</sup>	
Total Phosphorus (P)	Narrative	-	0.055 mg/L <sup>3</sup>	
Biological Oxygen Demand (BOD <sub>5</sub> )	-	3 <b>=</b> 3	10 mg/L <sup>2</sup>	
Dissolved Oxygen (DO)	>8 mg/L	>8 mg/L	>8 mg/L	
Total Suspended Solids (TSS)	Ambient + 5 mg/L Narrative	Ambient + 5 mg/L Narrative	Ambient + 5 mg/L Narrative	
Salinity	<10% change	-	<10% change	
Temperature	Ambient ±1°C	Ambient ±1°C	Ambient ±1°C	
рН	7.0-8.7	7.0-8.7	7.0-8.7	

Table 4: Summar	y of	Water	Quality	Ob	jectives

<sup>1</sup>Ammonia toxicity is heavily dependent on pH, temperature, and salinity. The recommended WQO is 0.98 mg<sub>NH3-N</sub>/L at pH 8.0, 20°C, 15 ppt. Some exceedance of ammonia concentration is allowed provided pH < 8.0, Temperature < 20°C, and/or salinity > 15 ppt see ammonia toxicity tables in the appendix.

<sup>2</sup> (McNeely, Neimanis, & Dwyer, 1979) – BOD  $\leq$  4 mg/L is considered reasonably clean and > 10 mg/L is considered polluted, however BOD detection limits in marine environments is limited to 6 mg/L and the CCME guidance document recommends WQOs are 2x the analytical detection limit. 10 mg/L is 1.7x the analytical detection limit.

<sup>3</sup>Over-enrichment of nutrients such as nitrogen and phosphorus may contribute to eutrophication, see section 3 for more details on these WQO.



#### 4. Local Nutrient Effects (CORMIX)

Treated effluent from the facility will be discharged via discharge pipe installed along the bay floor of the St. Croix Estuary. The design of the effluent pipeline has not been finalized; this report and associated modelling will influence the design of the discharge outfall.

There are several design considerations associated with the pipeline and nozzle as well as parameters required for modelling the discharge in CORMIX. These design considerations and parameters are described below, along with the modelling results for the average mixing scenario and worst case mixing scenario.

#### 4.1. Outfall Nozzle Design Considerations

Designing the appropriate outfall nozzle is crucial to ensuring good mixing with the receiving water to ensure nutrient concentrations quickly reduce within the Initial Dilution Zone (IDZ).

#### 4.1.1. Port Quantity

Two nozzle designs were considered: single-port outfall and multi-port outfall with three nozzles. There is significant improvement in dilution when moving from a single-port outfall to a multi-port diffuser outfall with dilution ratios increasing by a factor of > 2.

The following models will include a multi-port diffuser with three nozzles at the outfall.

#### 4.1.2. Nozzle Angle

The angle of the nozzles has some impact on dilution within the mixing zone, however, the primary objective of nozzle angle is preventing bottom interactions where possible. The effluent is positively buoyant in general, though during spring melt periods when the estuary salinity decreases, the effluent may approach neutrally buoyant status. For these infrequent events, a nozzle angle of 22.5° from horizontal is recommended to prevent bottom interaction while enhancing mixing with the receiving water column. Though the effluent itself is not acutely toxic, bottom interaction is still preferably avoided.

#### 4.1.3. Nozzle Diameter

The diameter of the nozzle impacts the discharge velocity of the effluent which has significant effect on mixing. For optimal mixing while maintaining appropriate momentum flux, 3" HDPE, DR17 pipe will serve as the nozzles.

#### 4.1.4. Discharge Height

The height nozzles from the floor of the estuary impacts bottom interaction and mixing potential; given the generally positively buoyant effluent, a discharge height of 1 m is recommended.

#### 4.2. Outfall Depth Considerations

The outfall depth also contributes to mixing with the receiving environment, given the bathymetry of the estuary adjacent the facility, two depths were considered: 7 m and 9 m (both depths measured at low tide). Extending the pipeline to the 9 m depth improves dilution by a factor of 1.25.

The following models will represent the diffuser at 9 m depth at low tide.

#### 4.3. Effluent Parameters

After treatment, the effluent is expected to have the parameters shown in Table 5; the design nutrient concentrations were calculated based on a peak feeding of 12,300 kg<sub>FEED</sub>/day. Effluent discharge flow rate



will vary with facility operation, however, the daily average will be 155 m<sup>3</sup>/h (43.1 L/s) with infrequent maintenance surges (e.g. draining tanks) expected to peak at 400 m<sup>3</sup>/h. The surges will be of short duration (<12 hours) and are expected to have similar or better water quality parameters as those described in the following table.

Parameter	Design Effluent Value	
Flow Rate	155 m³/h (Average) 400 m³/h (Maintenance Flow)	
Nitrogen (Total)	150 mg/L	
Total Ammonia Nitrogen (TAN)	10 mg/L	
Phosphorus (Total)	11 mg/L	
5-day Biochemical Oxygen Demand (BOD <sub>5</sub> )	< 30 mg/L	
Dissolved Oxygen	> 8 mg/L	
Total Suspended Solids (TSS)	25 mg/L	
Salinity	15 ppt	
Temperature	2°C -16°C <sup>1</sup>	
pН	7.0-8.7	
Treatments	See section 3.1.10	

#### Table 5: Design Effluent Parameters

<sup>1</sup>The effluent discharge will pass through temperature recovery to exchange heat with the new salt water entering the facility. Therefore, the temperature of the effluent discharge will vary with the receiving water temperature. The systems will be operated at 14°C. (e.g. If ambient temperature is 0°C, discharge will be in the range of 2°C-14°C depending on how much salt water is being used. Similarly, if the estuary temperature is 18°C, discharge will be in the range of 14°C-16°C with the same dependence).

#### 4.4. Model Parameters

CORMIX requires several inputs to characterize the ambient receiving water, the effluent, and the discharge. Parameters used for modeling near field mixing are shown in

Table 6.

The nozzles are situated such that the effluent is discharged approximately perpendicular to the current, this ensures similar mixing on both the ebb and flood tides. Models presented represent the worst case mixing (flood tide), mixing on the ebb tide would be expected to produce better mixing than modelled here.

#### 4.4.1. Modelled Current and Depth

Due to the positively buoyant nature of the effluent, the plume quickly rises to the water surface and mixes predominately with the upper 4 m of the water column. To ensure the model is representative, current data averaged over the upper 4 m of the water column will be used.



The average of all current velocities in the upper 4 m over the month-long deployment was 0.285 m/s; this will be used for the average mixing scenario. This current velocity corresponded to a water depth of 11.9 m.

The 90<sup>th</sup> percentile of the average of the current velocities in the upper 4 m was 0.116 m/s; this will be used for the worst-case mixing scenario. This current velocity corresponded to a water depth of 8.2 m.

Ambient Receiving Water	
Water Depth	8.2 m (90%), 11.9 m (average)
Wind Speed	2 m/s <sup>1</sup>
Current Speed	0.116 m/s (90%), 0.285 m/s (average)
Mannings friction factor	0.02
Salinity	31 ppt
Temperature	0°C <sup>2</sup>
Density	1024.88 kg/m <sup>3</sup>

#### Table 6: Model Parameters

#### Effluent

Flow Rate	155 m³/h (43.1 L/s)
Salinity	15 ppt
Temperature	14°C <sup>2</sup>
Density	1010.79 kg/m <sup>3</sup>

#### **Discharge Nozzles**

Port Diameter (ID)	3.06″ (77.7 mm)
# of Ports	3
Diffuser Length	60 m
Distance between ports	30 m
Port Height	1 m
Vertical Angle	22.5° from horizontal
Horizontal Angle	115° <sup>3</sup>

<sup>1</sup> Wind Speed of 2 m/s is recommended by CORMIX as conservative design conditions akin to an average breeze.

<sup>2</sup> Temperatures of 0°C (ambient) and 14°C (effluent) were selected for modelling as this represents the worst-case scenario, this is inherently conservative as there will be temperature recovery on the effluent to reduce the temperature difference between effluent and ambient waters.

<sup>3</sup> Horizontal angle of 90° would indicate all nozzles pointing perpendicular to the current away from the nearest shore (on the incoming tide), the horizontal angle of 115° indicates the nozzles are pointing somewhat into the current on the incoming tide due to the diffuser orientation, see drawing L-4.



PROJECT: C17.27 Version 1 DATE: 13/05/2022 PAGE: 18 OF 29

#### 4.5. CORMIX Modeling Results

CORMIX modelling was completed to model the nutrient discharge within the Initial Dilution Zone, limited to 200 m from the outfall. As discussed in section 3.2.1, two scenarios were modelled: (1) Average Mixing Scenario and (2) Worst Case Mixing Scenario.

Figure 4 shows the modelled 3D plume up to 200 m from the outfall. As is evident in the figure, the effluent is positively buoyant and so rises to the surface within 60 m of the outfall under average conditions. By this point, the effluent has diluted by a factor of 800 as shown in Figure 5. The nozzles are spaced to avoid unstable mixing conditions in the near field region of mixing and avoid significant overlapping of plumes, the majority of the plume within the Initial Dilution Zone (IDZ) is expected to remain separated during average tidal currents (0.285 m/s), with some minor overlap as the dilute plume travels further from the outfall.

Please note, CORMIX computes the plume in segments (near field, exhibiting a jet-like plume which is dominated by momentum and buoyant flux, and far-field where mixing is dominated by ambient flow conditions), the transition between these two conditions constitutes a boundary transition as shown around 60 m from the outfall.

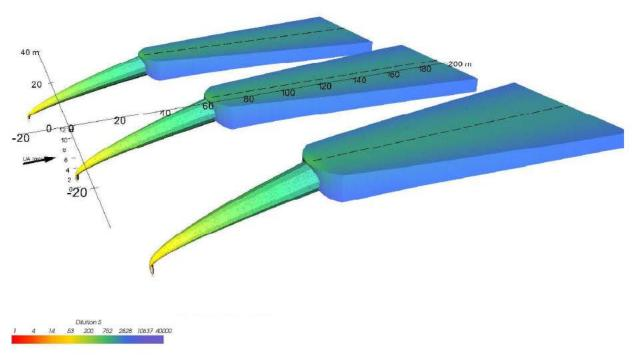


Figure 4: Average Mixing Scenario - 3D Plume



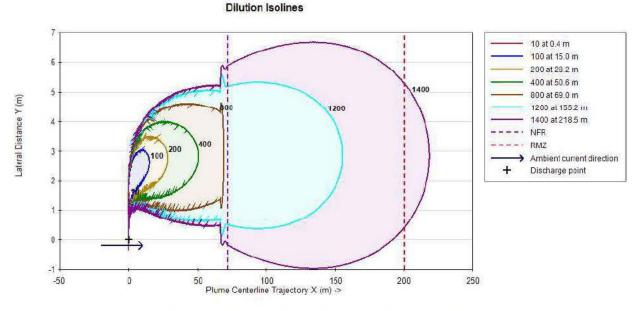


Figure 5: Average Mixing Scenario - Dilution Isolines

Based on the modelled scenario, the expected concentrations at the edge of the IDZ are shown in Table 7. Expected concentrations for the Worst-Case Mixing Scenario, which models the plume with a current of 0.116 m/s, >11.5 hours of the 12.8 h tidal cycle conditions are better than this scenario, are also shown for context.

Parameters	Ambient Conc.	Effluent Conc.	Edge of IDZ		
Parameters			Worst-Case	Average	wqo
Total Nitrogen (mg/L)	0.313	150	1.07	0.44	0.55
Total Ammonia Nitrogen (TAN, mg/L)	0.05	10	0.10	0.06	0.98
Total Phosphorus (mg/L)	0.024	11	0.079	0.033	0.055
5-day Biochemical Oxygen Demand (BOD5, mg/L)	No Data	30	0.15 <sup>1</sup>	0.02 <sup>1</sup>	10
Dissolved Oxygen (mg/L)	No Data	8	>8	> 8	8
Total Suspended Solids (⊿TSS, mg/L)	No Data	25	0.13 <sup>1</sup>	0.02 <sup>1</sup>	51
Salinity (ppt)	31	15	30.9	31.0	28
Temperature (°C)	0	14	0.07	0.01	1
pН	7.85	7.0-8.7	7.0-8.7	7.0-8.7	7.0-8.7

Table 7: Modelled Parameter Concentrations at the Edge of Initial Dilution Zone (IDZ)

<sup>1</sup> Concentration/parameter change as a result of effluent



All parameters for the average mixing scenario are expected to be within the WQO at the edge of the IDZ, 200 m from the point of discharge. Though no ambient data is available for  $BOD_5$  and TSS, based on dilution the increase as a result of the discharge is practically negligible. Similarly, where the DO from the facility is expected to be at or above 8 mg/L, which is, itself, the WQO, the DO concentration at the edge of the IDZ is expected to be at or above the WQO of 8 mg/L.

The worst-case scenario, presented for context, shows exceedance of Total Nitrogen and Total Phosphorus at the edge of the IDZ, however, these conditions exist for a short period of time. Figure 6 shows the average velocity in the upper 4 m of the water column plotted with the average water depth over the tidal cycle. The scenario modelled as "worst-case", water depth 8.2 m and velocity 11.6 cm/s, is not represented in the average values, indicating how infrequently it occurred. Seen in Figure 6, on average the velocity is closer to 20 cm/s when the water depth is 8.2 m.

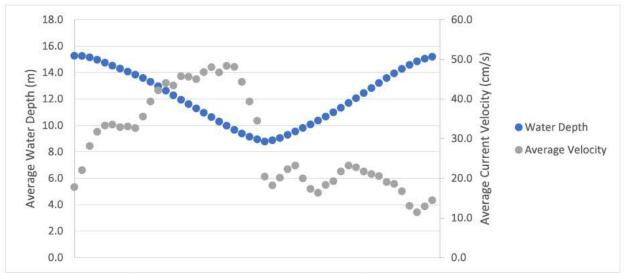


Figure 6: Average Current Velocity and Average Water depth over the tidal cycle

#### 5. Estimated Global Effects

To estimate the resultant global nutrient increase, two methods were proposed in section 3: flushing rate and flushing time. The global nutrient increase estimated by these two methods will provide insight into the global impact of the proposed facility on the St. Croix Estuary.

#### 5.1. Flushing Rate

Gregory et al. (1993) estimated a flushing rate of 24.5 hours (over which time a 67% reduction in tracer concentration occurs). A more conservative reduction of 50% will be used for these calculations and the 24.5 h flushing rate will be rounded to 24 hours for more straightforward calculations. Based on this flushing rate, the nutrients discharged over one day would be effectively flushed out of the estuary in 8 days. The following table (Table 4) shows the mass of nutrients remaining in the estuary from the current day and 7 previous days (where -1 indicates 1 day before), the sum of which provides an estimate of the steady state mass of nutrients which remains in the estuary.

This total mass of nutrients remaining in the estuary at steady state, divided by the total volume of the estuary ( $406.0 \times 10^6 \text{ m}^3$ , mean tide) to estimate the average nutrient concentration increase in the estuary as a result of the proposed facility.



Day	Percent of Discharge remaining in the Estuary	Nutrients from Facility in Estuary at Steady State (kg)		
		Nitrogen	Phosphorus	
0	100%	558	41	
-1	50%	279	21	
-2	25%	140	10	
-3	12.5%	70	5.1	
-4	6.25%	35	2.6	
-5	3.13%	17	1.3	
-6	1.56%	8.7	0.6	
-7	0.78%	4.4	0.3	
	TOTAL	1112	82	
Resultant Concentration increase		0.0027 mg/L	0.00020 mg/L	

#### Table 8: Resultant Nutrient Increase (Flushing Rate)

#### 5.2. Flushing Time

Garrett & Trites (1993) estimated flushing using flushing time which uses the freshwater discharge and the estuary salinity to estimate flushing. As described in section 2.2.1, the average flushing is  $50.75 \times 10^6$  m<sup>3</sup>/day and worst-case flushing is  $33.65 \times 10^6$  m<sup>3</sup>/day. Conducting a mass balance on the estuary in which, at steady state, the mass of nutrients that enters the estuary must equal the nutrients that leave. When considering only the nutrients added by the facility, we can estimate the increase in concentration of the estuary.

 $m_{NUTRIENTS,IN} = m_{NUTRIENTS,OUT}$ 

$$m_{NUTRIENTS,IN} = C_{OUT} \times Q_{OUT}$$

Where the concentration of the water leaving  $(C_{OUT})$  is equivalent to the concentration in the estuary  $(C_{ESTUARY})$  and the net flow rate leaving  $(Q_{OUT})$  is assumed to be limited to the averaging flushing  $(Q_{FLUSHING})$ . Therefore:

$$m_{NUTRIENTS,IN} = C_{ESTUARY} \times Q_{FLUSHING}$$

The focus of this report is the Post Smolt facility's discharge, so we can modify the above equation to reflect the increase in nutrient concentration ( $\Delta C_{ESTUARY}$ ) as a result of the facility's nutrient discharge ( $m_{FACILITY NUTRIENT,IN}$ ):

 $m_{FACILITY NUTRIENTS,IN} = \Delta C_{ESTUARY} \times Q_{FLUSHING}$ 

Rearranging for  $\triangle C_{ESTUARY}$ :

$$\Delta C_{ESTUARY} = \frac{m_{FACILITY NUTRIENTS, IN}}{Q_{FLUSHING}}$$



Nutrient	Facility Nutrient Discharge	Resultant Concentration Increase – Average	Resultant Concentration Increase – Worst Case 0.017 mg/L	
Nitrogen	558 kg/day	0.011 mg/L		
Phosphorus	40 kg/day	0.00081 mg/L	0.0012 mg/L	

Table 9: Resultant Nutrien	t Increase	(Flushing Time)
rubic 5. nesultant nutricin	mercuse	(ridshing think)

#### 5.3. Summary of Global Effects

The two methods of estimating the global effects of the nutrient discharge provide a fairly wide range of expected increase in nutrient concentration in the estuary with the flushing rate (Gregory, Petrie, Jordan, & Langille, 1993) indicating a lower resultant impact than the flushing time (Trites & Garrett, 1983). The reality is likely between this range and may indeed be lower; the flushing rate method uses the tidal volume as a primary source of flushing whereas the flushing time method uses the freshwater discharge as the primary source of flushing. In reality, a combination of these mechanisms is at play that likely compliment each other. For the purposes of this report the conservative average of the worst case of the two methods will be used as the resultant concentration increase: 0.010 mg<sub>N</sub>/L and 0.00071 mg<sub>P</sub>/L. This accounts for 4% of the remaining assimilative capacity for nitrogen and 2.3% of the remaining assimilative capacity for phosphorus, both below the 5% target.

Based on these calculations, the facility would be able to discharge up to 693 kg<sub>N</sub>/day and 90 kg<sub>P</sub>/day, corresponding to 186 mg<sub>N</sub>/L and 24 mg<sub>P</sub>/L in the 155 m<sup>3</sup>/h treated effluent stream and still meet the global nutrient threshold.

#### 6. Discussion on Modelling

CORMIX is a powerful tool for modelling mixing with receiving water. With this software, the outfall geometry and location were optimized to ensure adequate mixing to prevent elevated nutrient concentrations. Tidal waters present a modelling challenge as the software is not designed to model the current reversal around slack tide.

A number of factors are built into the models presented to generate results that are conservative, including low wind-speeds, worst-case scenario temperature and salinity differential between the effluent and ambient water, and using worst-case effluent nutrient concentrations for peak feeding. When temperature and salinity differences between the effluent and ambient water are less severe, mixing will improve. Similarly, the effluent conditions modelled are considered worst case which represent the facility at peak feeding; this is only expected to occur 2 months of the year.

The discharge from the proposed facility is not acutely toxic and the primary risk to the receiving water is eutrophication from nutrient over-enrichment. For a short period after high slack tide and a short period at low slack tide when the current decreases and changes direction, nutrient concentrations are expected to temporarily elevate. The risk of eutrophication has been effectively mitigated through outfall geometry design and effective effluent treatment to reduce the duration of elevated nutrient concentrations.

Conservative Global Nutrient modelling shows the facility will contribute less than 5% of the remaining assimilative capacity at peak nutrient loading, resulting in an increase of <0.01 mg<sub>N</sub>/L and <0.0007 mg<sub>P</sub>/L. This is expected to occur for only two non-consecutive months of the year.



PROJECT: C17.27 Version 1 DATE: 13/05/2022 PAGE: 23 OF 29

#### 7. Conclusion

Following the *Process for Deriving Effluent Quality Limits* using the *Use-Protection Approach*, parameters of potential concern for the effluent of the proposed Bayside Post Smolt Facility were identified and described. Water Quality Objectives (WQOs) were derived using Canadian Water Quality Guidelines in conjunction with British Columbia Water Quality Guidelines, where possible. The majority of the WQOs were derived in this manner, however, water quality guidelines for nutrients were not available. Nutrient WQOs were derived based on the assimilative capacity of the receiving estuary with the intent of mitigating the risk of eutrophication. Assimilative capacity of the estuary was estimated by comparing ambient concentrations of Total Nitrogen and Total Phosphorus to a maximum concentration target.

The impact of the facility's nutrient discharge was considered on two scales: local and global. Local nutrient effects were analyzed by modelling two scenarios in CORMIX: average mixing scenario and worst-case mixing scenario. Model parameters were conservative and showed all WQOs would be met within the IDZ (200 m from the point of discharge) on average. Global nutrient effects were modelled using flushing rate and flushing time to estimate the anticipated nutrient increase in the estuary as a result of the proposed facility's discharge (<0.010 mg<sub>N</sub>/L and <0.00071 mg<sub>P</sub>/L).

These models indicate that the facility will meet the WQOs at the edge of the IDZ for the vast majority of the year, the short periods where nutrient WQOs will be exceeded, near slack tides two months a year, are a low risk for eutrophication. The facility will use < 4% of the remaining assimilative capacity of the St. Croix Estuary, leaving adequate assimilative capacity for future development and climate change. The modelled effluent parameters are therefore recommended to be used as Effluent Discharge Objectives (EDOs), summarized in Table 10.

	EDO	Global Effects	Local Nutrient Effects	
Parameters			Average Edge of IDZ	Water Quality Objective
Total Nitrogen (mg/L)	150	< 0.010	0.44	0.55
Total Ammonia Nitrogen (TAN, mg/L)	10	-	0.06	0.98
Total Phosphorus (mg/L)	11	< 0.0007	0.033	0.055
Biochemical Oxygen Demand (BOD <sub>5</sub> , mg/L)	30	=	$\Delta C_{BOD5} = 0.02$	4
Dissolved Oxygen (mg/L)	8	-	> 8	≥ 8
Total Suspended Solids (mg/L)	25		∆C <sub>TSS</sub> = 0.02	∆C <sub>TSS</sub> ≤ 5
Salinity (ppt)	∆S ≥15¹		31.0	≥ 28
Temperature (°C)	∆T ≤14°C²		∆T = 0.01	∆T ≤ 1°C
pН	7.0-8.7	-	7.0-8.7	7.0-8.7

#### Table 10: Recommended Effluent Discharge Objectives

<sup>1</sup> 15 ppt effluent at 14°C and 31 ppt ambient water at 0°C was modelled as this produces the greatest difference in density between the two fluids which results in the lowest mixing expected. Decreasing the gap between effluent and ambient salinity will result in better mixing.

<sup>2</sup> The temperature of the effluent will vary depending on ambient bay temperature and the extent of temperature recovery available given the salt water withdrawal at the time. The temperature EDO is therefore presented as a range



### Works Cited


- BC MOE. (2021). British Columbia Approved Water Quality Guidelines: Aquatic Life, Wildlife & Agriculture Guideline Summary. *Water Quality Guideline Series, WQG-20*. Victoria, B.C.
- Boyd, C. E. (2014, January 2). Nitrite toxicity affected by species susceptibility, environmental conditions. Retrieved from Global Aquaculture Advocate: https://www.globalseafood.org/advocate/nitritetoxicity-affected-by-species-susceptibility-environmental-conditions/
- Bricker, S. B., Clement, C., Pirhalla, D. E., Orlando, S. P., & Farrow, D. R. (1999). National Estuarine Eutrophication Assessment: Effects of Nutrient Enrichment in the Nation's Estuaries. Silver Spring, MD: NOAA.
- CCME. (1991). CCME Canadian Environmental Quality Guidelines: WQGs for the Protection of Aquatic Life, Marine Waters.
- CCME. (2003). Guidance on the Site-Specific Application of Water Quality Guidelines in Canada: Procedures for Deriving Numerical Water Quality Objectives. Canada.
- CCME. (2004). Phosphorus: Canadian Guidance Framework for the Management of Freshwater Systems. Canadian Water Quality Guidelines for the Protection of Aquatic Life.
- CCME. (2007). Canadian Guidance Framework for the Management of Nutrients in Nearshore Marine Systems.
- EPA. (2012, March 6). Dissolved Oxygen and Biochemical Oxygen Demand. Retrieved from Environmental Protection Agency: https://archive.epa.gov/water/archive/web/html/vms52.html
- Gregory, D., Petrie, B., Jordan, F., & Langille, P. (1993). Oceanographic, geographic, and hydrological parameters of Scotia-Fundy and Southern Gulf of St. Lawrence Inlets. *Canadian Technical Report of Hydrography and Ocean Sciences No.* 143. NS, Canada: DFO.
- McNeely, R. N., Neimanis, V. P., & Dwyer, L. (1979). *Water Quality Sourcebook: A Guide to Water Quality Parameters.* Illinois: Inland Waters Directorate, Water Quality Branch.
- Monsen, N. E., Cloern, J. E., Lucas, L. V., & Monismith, S. G. (2002). A comment on the use of flushing time, residence time, and age as transport time scales. *Limnol. Oceanogr.*, 1545-1553.
- Panda, S., & Nagendra, S. (2017). Assimilative capacity-based emission load management in a critically polluted industrial cluster. *Journal of the Air & Waste Management Association*, 1353-1363.
- St. Croix Estuary Project Inc. (2013). Freshwater and Estuarial Monitoring in the St. Croix Estuary Area of New Brunswick October 2012-March 2013.
- Taroncher-Oldenburg, G., Kulis, D. M., & Anderson, D. M. (1997). Toxin variability during the cell cycle of the dinoflagellate Alexandrium fundyense. *Limnol. Oceanogr*, 1178-1188.
- Thompson, M. B., Gates, D. M., & Thompson, J. N. (2020, November 16). *Salinity*. Retrieved from Britannica: https://www.britannica.com/science/biosphere
- Timmons, M. B., & Ebeling, J. M. (2013). Recirculating Aquaculture. Ithaca: Ithaca Publishing Company.
- Trites, R. W., & Garrett, C. J. (1983). Chapter 3 Physical Oceanography of the Quoddy Region. In M. L. Thomas, *Marine and Coastal Systems of the Quoddy Region, New Brunswick* (pp. 9-34). Ottawa: DFO.



PROJECT: C17.27 Version 1 DATE: 13/05/2022 PAGE: 25 OF 29

## Appendix

- L-4 Map Initial Dilution Zone
- Ammonia-N toxicity at different pH, Temperature, and Salinity





Ammonia-N Short Term Acute Water Quality Guidelines to protect marine aquatic life (Expressed as  $mg_{NH3-N}/L$ ) (BC MOE, 2021)

			Temper	ature (°C	)	
pН	0	5	10	15	20	25
7.0	270	191	131	92	62	44
7.2	175	121	83	58	40	27
7.4	110	77	52	35	25	17
7.6	69	48	33	23	16	11
7.8	44	31	21	15	10	7.1
8.0	27	19	13	9.4	6.4	4.6
8.2	18	12	8.5	5.8	4.2	2.9
8.4	11	7.9	5.4	3.7	2.7	1.9
8.6	7.3	5.0	3.5	2.5	1.8	1.3
8.8	4.6	3.3	2.3	1.7	1.2	0.92
9.0	2.9	2.1	1.5	1.1	0.85	0.67

Table A1 - Salinity: 10 ppt

#### Table A2 - Salinity: 20 ppt

			Temper	rature (°C	)	
pН	0	5	10	15	20	25
7.0	291	200	137	96	64	44
7.2	183	125	87	60	42	29
7.4	116	79	54	37	27	18
7.6	73	50	35	23	17	11
7.8	46	31	23	15	11	7.5
8.0	29	20	14	9.8	6.7	4.8
8.2	19	13	8.9	6.2	4.4	3.1
8.4	12	8.1	5.6	4.0	2.9	2.0
8.6	7.5	5.2	3.7	2.7	1.9	1.4
8.8	4.8	3.3	2.5	1.7	1.3	0.94
9.0	3.1	2.3	1.6	1.2	0.87	0.69

			Temper	ature (°C)		
pН	0	5	10	15	20	25
7.0	312	208	148	102	71	48
7.2	196	135	94	64	44	31
7.4	125	85	58	40	27	19
7.6	79	54	37	25	21	12
7.8	50	33	23	16	11	7.9
8.0	31	21	15	10	7.3	5.0
8.2	20	14	9.6	6.7	4.6	3.3
8.4	12.7	8.7	6.0	4.2	2.9	2.1
8.6	8.1	5.6	4.0	2.7	2.0	1.4
8.8	5.2	3.5	2.5	1.8	1.3	1.0
9.0	3.3	2.3	1.7	1.2	0.94	0.71

#### Table A3 - Salinity: 30 ppt

Ammonia-N Long Term Acute Water Quality Guidelines to protect marine aquatic life (Expressed as  $mg_{NH3-N}/L$ ) (BC MOE, 2021)

			Tempera	ature (°C)		
pН	0	5	10	15	20	25
7.0	41	29	20	14	9.4	6.6
7.2	26	18	12	8.7	5.9	4.1
7.4	17	12	7.8	5.3	3.7	2.6
7.6	10	7.2	5	3.4	2.4	1.7
7.8	6.6	4.7	3.1	2.2	1.5	1.1
8.0	4.1	2.9	2.00	1.4	0.97	0.69
8.2	2.7	1.8	1.3	0.87	0.62	0.44
8.4	1.7	1.2	0.81	0.56	0.41	0.29
8.6	1.1	0.75	0.53	0.37	0.27	0.20
8.8	0.69	0.50	0.34	0.25	0.18	0.14
9.0	0.44	0.31	0.23	0.17	0.13	0.10

Table A4 - Salinity: 10 ppt



PROJECT: C17.27 Version 1 DATE: 13/05/2022 PAGE: 29 OF 29

Tuble no building. Lo ppe	Table	A5 -	Salinity:	20	ppt
---------------------------	-------	------	-----------	----	-----

			Tempera	ature (°C)		
pН	0	5	10	15	20	25
7.0	44	30	21	14	9.7	6.6
7.2	27	19	13	9.0	6.2	4.4
7.4	18	12	8.1	5.6	4.1	2.7
7.6	11	7.5	5.3	3.4	2.5	1.7
7.8	6.9	4.7	3.4	2.3	1.6	1.1
8.0	4.4	3.0	2.1	1.5	1.00	0.72
8.2	2.8	1.9	1.3	0.94	0.66	0.47
8.4	1.8	1.2	0.84	0.6	0.44	0.30
8.6	1.1	0.78	0.56	0.41	0.28	0.20
8.8	0.72	0.50	0.37	0.26	0.19	0.14
9.0	0.47	0.34	0.24	0.18	0.13	0.10

#### Table A6 - Salinity: 30 ppt

			Tempera	ature (°C)		
pН	0	5	10	15	20	25
7.0	47	31	22	15	11	7.2
7.2	29	20	14	9.7	6.6	4.7
7.4	19	13	8.7	5.9	4.1	2.9
7.6	12	8.1	5.6	3.7	3.1	1.8
7.8	7.5	5	3.4	2.4	1.7	1.2
8.0	4.7	3.1	2.2	1.6	1.1	0.75
8.2	3.0	2.1	1.4	1.0	0.69	0.50
8.4	1.9	1.3	0.90	0.62	0.44	0.31
8.6	1.2	0.84	0.6	0.41	0.30	0.22
8.8	0.78	0.53	0.37	0.27	0.20	0.15
9.0	0.50	0.34	0.26	0.19	0.14	0.11



# Appendix C Protected Watershed Exemption Application

## PROJECT: C17-27 BAYSIDE LARGE SMOLT

VERSION: 1

**Exemption Application For:** 

WATER INTAKE STRUCTURES IN ZONE C OF THE CHAMCOOK PROTECTED WATERSHED FOR AQUACULTURE WITH ASSOCIATED INFRASTRUCTURE



KELLY COVE SALMON A DIVISION OF COOKE AQUACULTURE 669 MAIN STREET BLACKS HARBOUR NEW BRUNSWICK, CANADA E5H 1K1

PREPARED FOR:

PREPARED BY:



134 CARLETON STREET SAINT ANDREWS NEW BRUNSWICK, CANADA E5B 1N9

05/13/2022



Project: C17-27 Date: 05/13/22 Page: 2 of 19

## Contents

1.0	PROPONENT DESCRIPTION	3
2.0	PROPOSED ACTIVITY DESCRIPTION	4
Pr	oposed Exemption:	5
	PID 0123522 - East	5
	Chamcook No. 3 Road, East Crossing	8
	PID 01235118	9
	Chamcook No. 3 Road, West Crossing	. 13
	PID 01235522 - West	.13
	Route 127 Crossing	. 14
	PIDs 01235100 & 01235522	. 14
	Summary of Outstanding Requirements	. 15
	Annual Pipeline Maintenance	. 15
Арре	endix A - Drawings	. 16



Project: C17-27 Date: 05/13/22 Page: 3 of 19

# **1.0 PROPONENT DESCRIPTION**

Cooke Aquaculture Inc. (Cooke) is an integrated aquaculture company based in Atlantic Canada that rears,

processes, and sells Atlantic salmon, sea bass, and sea bream through its wholly owned subsidiaries.

Table 1.1 highlights the contact information for the Proponent and their consultant.

Proponent		
Name of Proponent	Kelly Cove Salmon	
Postal Address	669 Main Street	
	Blacks Harbour, NB	
	E5H 1K1	
Telephone:	(506) 466-6634	
Proponent Contacts		
Name	Mitchell Dickie	
Official Title	Freshwater Projects Manager	
Address	As Above	
Phone	(506) 755-5282	
Email	mitchell.dickie@cookeagua.com	
Website	http://www.cookeagua.com	
Consultant Contact		
Company	Sorensen Engineering Ltd.	
Name	Marc Sorensen	
Official Title	President	
Address	134 Carleton St.	
	St. Andrews, NB	
	E5B 1N9	
Telephone	(506) 529-0093	
Email	marc@soreng.ca	

#### Table 1.1: Proponent and Consultant Information



Project: C17-27 Date: 05/13/22 Page: 4 of 19

## 2.0 PROPOSED ACTIVITY DESCRIPTION

Rearing salmon larger on land appears to be particularly beneficial in Atlantic Canada due to the regional temperature profile. Preliminary results indicate the economics of stocking fish greater than 300 g, as opposed to the traditional 80 g, is more profitable. Kelly Cove Salmon (KCS) is planning a Recirculating Aquaculture System (RAS) in the Champlain Industrial Park in Bayside NB (PID 15166184) to grow Atlantic Salmon larger on land before stocking fish in the sea. The proposed RAS will use the best available technology to reduce new water requirements. Using this technology, they will produce 2,000 MT of "large-smolt" salmon at 300-1000 g annually.

When the project was initiated in 2017, the proponent planned to utilize the same low-water usage technology employed at their newly constructed Johnson Lake Parr facility. However, more recent experience suggests rearing large smolt in brackish systems produces better results when transferring the fish to sea sites. Low-water usage technology with brackish water is not proven, however, utilizing brackish systems also means most water usage is from non-potable sources. Given this, the proponent has chosen to proceed with fish rearing systems that are brackish and require approximately the same fresh water originally sought.

To assess the sustainable water withdrawal available from an area within Zone C of the Chamcook Lake Watershed, an exemption (File No.: 3960-A29-E029) was applied for and received for well exploration which permitted: the construction of 5 wells, an access road to the wells and both short- and long-term pump testing. This work is included as part of EIA 1481, which was registered as a Water Supply Source Assessment (WSSA) and is expected to be completed by August 2022. When complete, EIA 1481 will establish the sustainable withdrawal from the area covered by the exemption. Given results of the short term tests completed to date, the production wells have been identified as well #9 and #12 and monitoring wells have been identified as well #8, #10, #11, #13 shallow, #13 deep. The proponent is now seeking an exemption to install the required infrastructure from the wells to the main project site. The rationale for this exemption is the same as for the exemption issued under File No.: 3960-A29-E029. This exemption will include several properties within Zone C of the protected watershed. The properties included in the pipeline infrastructure are PIDs: 01235522, 01235118, 01235100, 15211949, 15166184. These are illustrated on drawings L-1, L-2 and L-3 in Appendix A.



Project: C17-27 Date: 05/13/22 Page: 5 of 19

## Proposed Exemption: PID 0123522 - East POWER & COMMINUCATIONS

There is currently 3-phase power installed across from the entrance to the existing wells' access road. New pole mounted transformers would be installed on the existing pole across from the entrance and a new 600V, 3-phase, power supply would be brought across Chamcook No. 3 Road to an existing guywire pole. The power supply would then pass down through a new conduit, below grade, to a control panel installed adjacent to Well 9. A communication cable would be similarly routed to the same control panel. Below is a picture of a similar control panel, mounted to a lifting station in Saint Andrews, NB.

The control panel will have a power meter mounted to the side and will have a side connection for an emergency generator. An emergency generator will be stored on the project site (PID 15166184). In the event of a power outage, the generator would be brought over until power is restored. This will mitigate the risk associated with fuel stored within the protected watershed. The panel will be installed on (2) concrete sonotubes, which will be installed down to bedrock or below frost.



Figure 1 - Typical Control Cabinet



Project: C17-27 Date: 05/13/22 Page: 6 of 19

#### PIPELINE ROUTE AGREEMENT

Ownership of the land where Wells 9 to 13 are situated is expected to transfer from the Regional Development Corporation (RDC) to Crown Lands in June 2022. Following this transfer, the proponent will seek an agreement with Crown Lands to install, and maintain, pipelines centered within a 5m wide corridor alongside the existing access road. The existing access road was constructed in a manner that minimizes impact on the hydraulics of the watershed. This includes a base of large rock on geotextile and geogrid. From this road, the required equipment would clear the existing trees from the 5m wide corridor and remove them from the site, then install the pipelines and electrical conduit detailed on drawing L-3. The pipelines would be bedded in clean rock, then back-filled with in-situ material. When the work is complete, the 5m wide corridor would be mulched and seeded for grass. Archaeology along the 5m wide corridor is scheduled to be completed during the summer of 2022.

From Well 12, a single pipeline and (2) electrical conduits, for power and monitoring, will be installed to Valve Chamber 1. Monitoring will include level, temperature, and conductivity of the well. On route to Valve Chamber 1, the pipeline will pass through an electromagnetic flow meter before being valved into (2) 100mm HDPE pipes. (2) pipes are being installed to provide redundancy, should a pipeline be damaged at some point in the future. From Valve Chamber 1 to Valve Chamber 2, (2) 100mm HDPE pipes and (2) electrical conduits, will be installed. Figure 2 illustrates Well 12 as it exists looking towards Well 10. The pipelines would be installed on the left-hand side.



Project: C17-27 Date: 05/13/22 Page: 7 of 19



Figure 2 - Well 12, looking towards Well 10

From Well 9, a single pipeline and (2) electrical conduits, for power and monitoring, will be installed to the control panel on the existing gravel pad. Monitoring will include level, temperature, and conductivity of the well. On route to Valve Chamber 2, the pipeline will pass through an electromagnetic flow meter before being valved into the (2) 100mm HDPE pipes from Valve Chamber 1. From Valve Chamber 2, (2) 100mm HDPE pipes will be installed to Chamcook No. 3 Road and (2) electrical conduits to the control panel. (1) conduit for the Well 12 power supply and (1) conduit for monitoring at Well 12 and the Well 9 flow meter. Figure 3 Illustrates Well 9 as it exists, looking towards the entrance from Chamcook No. 3 Road.



Project: C17-27 Date: 05/13/22 Page: 8 of 19



Figure 3 - Well 9, looking towards entrance

#### WELL HEADS SECURITY

At the well heads of Wells 8, 9, 10, 11, 12, 13 Shallow and 13 Deep, the proponent would install a concrete manhole section no more than 1.2m in diameter and no more than 1.2m high above grade with a concrete cover containing a lockable access door. This will serve as security containment for the wells and will mitigate an earlier indicated requirement for fencing off an area at each well head, reducing the required footprint of impact.

#### Chamcook No. 3 Road, East Crossing

At the entrance to the wells' access road, (2) 100mm HDPE pipes will cross the Chamcook No. 3 Road to PID 01235118 on the opposite side. The details and requirements of this crossing will be determined with the Department of Transportation and Infrastructure (DTI). These details will be submitted, with the accompanying permits as soon as they are available.



Project: C17-27 Date: 05/13/22 Page: 9 of 19

It is believed installing the pipeline along the south side of Chamcook No 3 Road will have less impact on wetlands, and will impact wetlands of lesser quality, compared to installing the pipeline along the north side. Boreal Environmental will complete a study to verify this before the end of summer 2022.

#### PID 01235118

(2) 110mm HDPE pipelines would be installed from the Chamcook No. 3 Road west under the overhead high voltage power lines, then onward west offset 5m from the powerlines.

Approximately 50m west, the (2) pipelines will pass under the existing Watercourse A. A contractor has estimated the in-stream work will have a duration of no more than 2 days. The watercourse will be dammed with sandbags on the north side of the bridge and the flow will be pumped past the work area. If the work can be completed during a very low flow period, the proponent may seek permission to only dam the watercourse without pumping. The location of Watercourse A is illustrated below in Figure 4 and the watercourse itself in Figure 5 and Figure 6.



Figure 4 - Chamcook No. 3 Rd at RDC Well Entrance



Project: C17-27 Date: 05/13/22 Page: 10 of 19



Figure 5 - Watercourse A - Southside of Bridge



Figure 6 - Watercourse A - Northside of Bridge



Project: C17-27 Date: 05/13/22 Page: 11 of 19

After the pipe installation, material from the stream will be used to reconstruct the original conditions. If necessary, cobbles will be imported. The banks of the work area, above the wetted region, will be mulched with straw or hay to minimize erosion.

Approximately 130m west of crossing Chamcook No. 3 Road, the overhead power crosses the road, which will allow the (2) pipelines to be installed closer to the road. This area in illustrated in Figure 7, which is looking east from Watercourse B towards along Chamcook No. 3 Road.



Figure 7 - Looking East from Watercourse B to Watercourse A

Approximately 310m west of crossing Chamcook No. 3 Road, the pipelines must pass under the existing Watercourse B. A contractor has estimated the in-stream work will have a duration of no more than 2 days. The watercourse will be dammed with sandbags on the north side of the culvert and the flow will be pumped past the work area. If the work can be completed during a very low flow period, the proponent may seek permission to only dam the watercourse without pumping. Watercourse B is illustrated in the following Figure 8.



Project: C17-27 Date: 05/13/22 Page: 12 of 19



Figure 8 - Watercourse B, south side of Chamcook No. 3 Road

After the pipe installation, material from the stream will be used to reconstruct the original conditions. If necessary, cobbles will be imported. The banks of the work area, above the wetted region, will be mulched with straw or hay to minimize erosion.

Approximately 710m west of crossing Chamcook No. 3 Road, the pipelines will turn north and pass under Chamcook No. 3 Rd back to PID 01235118. The pipelines will cross east of an entrance road to PID 01235118. This is illustrated in the following Figure 9.



Project: C17-27 Date: 05/13/22 Page: 13 of 19




Figure 9 - Chamcook No. 3 Road, looking East close to Route 127

As mentioned earlier, Boreal Environmental will complete a study of the existing environment including rare plants, nesting birds and wetland delineation. This will be submitted when complete. The archaeology along the pipelines' route is scheduled to be completed during the summer of 2022. The final pathway of the pipelines will be finalized with the private landowner in an easement.

#### Chamcook No. 3 Road, West Crossing

At the entrance to PID 01235118, (2) 100mm HDPE pipes will cross the Chamcook No. 3 Road to PID 01235522 on the north side. The details and requirements of this crossing will be determined with the Department of Transportation and Infrastructure (DTI). These details will be submitted, with the accompanying permits as soon as they are available.

#### PID 01235522 - West

(2) 110mm HDPE pipelines would be installed from the Chamcook No. 3 Road west under the overhead high voltage power lines, to the shoulder of Route 127.



Project: C17-27 Date: 05/13/22 Page: 14 of 19

As mentioned earlier, Boreal Environmental will complete a study of the existing environment including rare plants, nesting birds and wetland delineation. This will be submitted when complete.

The archaeology along the pipelines' route is scheduled to be completed during the summer of 2022.

The final pathway of the pipelines will be finalized with RDC, and a lease would be established.

#### Route 127 Crossing

At the entrance to Chamcook No. Rd, (2) 100mm HDPE pipes will cross Route 127 to PID 01235100 on the west side. The details and requirements of this crossing will be determined with the Department of Transportation and Infrastructure (DTI). These details will be submitted, with the accompanying permits as soon as they are available.

#### PIDs 01235100 & 01235522

(2) 110mm HDPE pipelines would be installed from Route 127 west alongside overhead high voltage power lines approximately 280m to PID 15166184. This area is illustrated on the lefthand side of Figure 10.



Figure 10 - Entrance to Champlain Drive from Route 127



Project: C17-27 Date: 05/13/22 Page: 15 of 19

As mentioned earlier, Boreal Environmental will complete a study of the existing environment including rare plants, nesting birds and wetland delineation. This will be submitted when complete.

The archaeology along the pipelines' route is scheduled to be completed during the summer of 2022.

The final pathway of the pipelines will be finalized with RDC, and a lease would be established.

#### Summary of Outstanding Requirements

- Environmental Assessment, of rare birds and plants, and Wetland Delineation along final pipelines' route.
- 2. Archaeology along final pipeline's route
- 3. Construction requirements and permits from DTI.
- 4. Lease for pipelines and wellfield from RDC.
- 5. Easement from private landowner for pipelines.


#### Annual Pipeline Maintenance


Following construction and installation, the proponent would request perpetual permission to perform annual maintenance along the pipeline route, cutting and removing trees and other vegetation other than grass.




Project: C17-27 Date: 05/13/22 Page: 16 of 19

Appendix A - Drawings



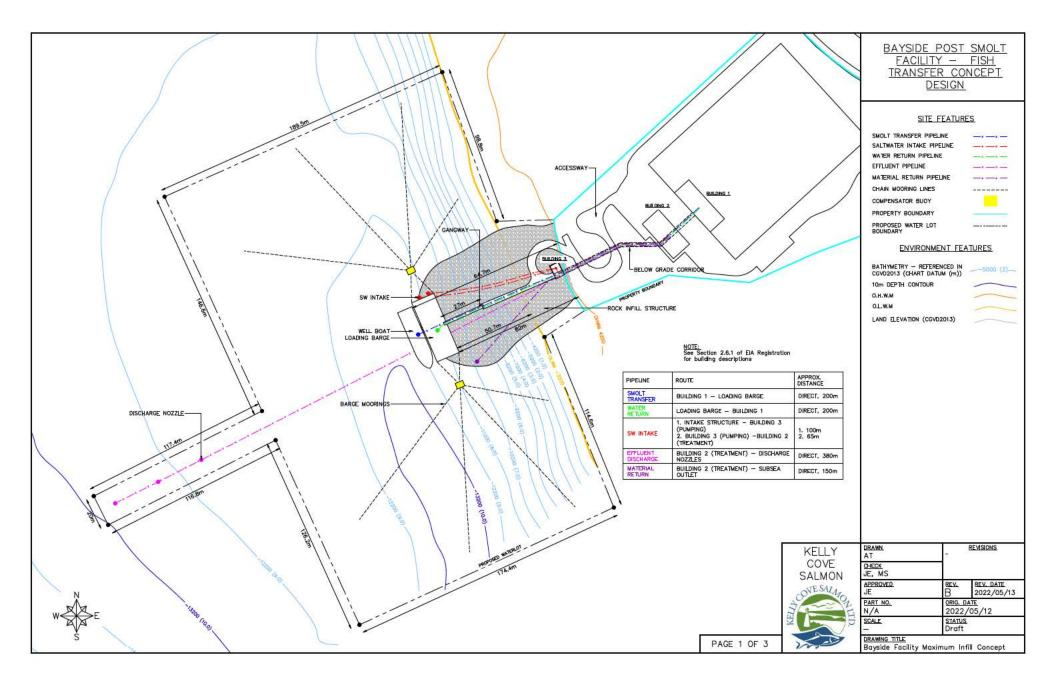





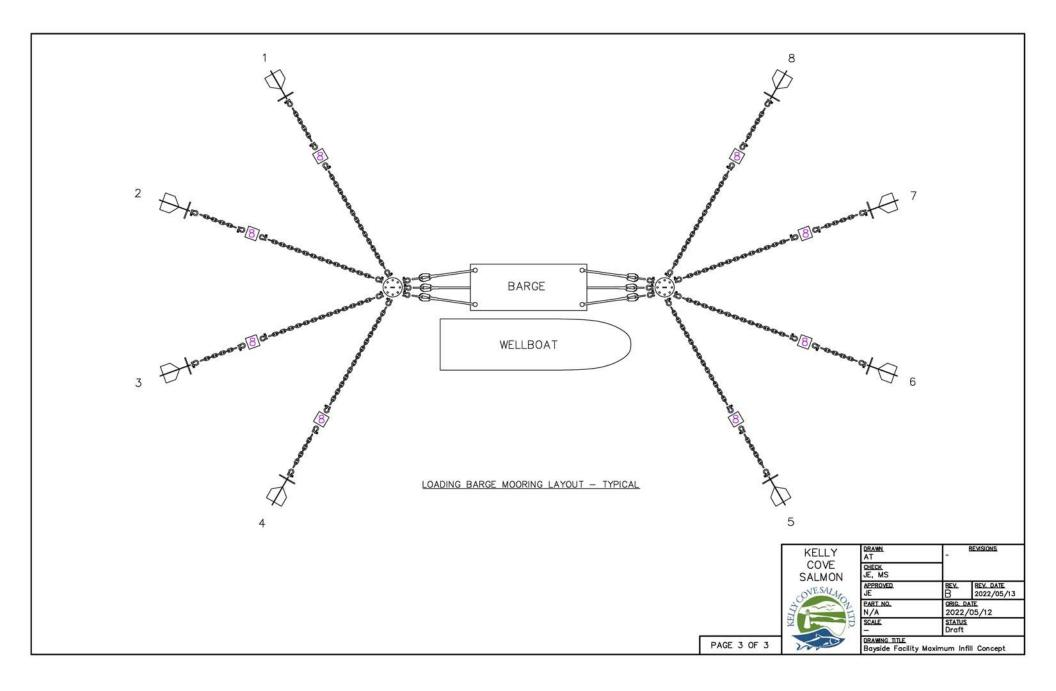
May 2022

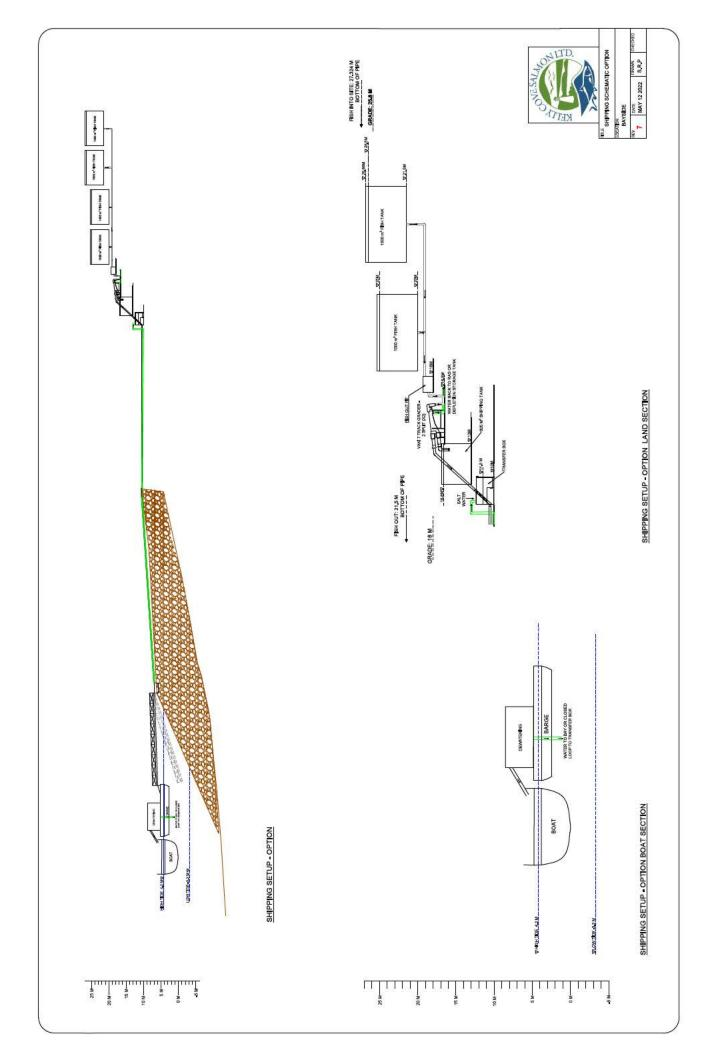


Appendix D Fish Transfer System











# Appendix E Integrated Contingency Plan and Waste Management Plan

# INTEGRATED CONTINGENCY PLAN

# Kelly Cove Salmon Ltd. Bayside Facility

Oil Spill Prevention Control and Countermeasures (SPCC) Plan

Hazardous Matter Spill Prevention Control and Cleanup Plan

Facility Emergency Response Plan



Oil SPCC, Hazardous Matter SPCC and Emergency Response Integrated Contingency Plan

Kelly Cove Salmon Ltd.

# TABLE OF CONTENTS

PRO	OMUL	GATION STATEMENT	1
1.0	PUF	POSE	3
	1.1	Using the Plan	
	1.2	SPCC Plan Revisions	
	1.3	Development and Maintenance	4
	1.4	Facility Description	
2.0	PRE	PAREDNESS AND PREVENTION	5
	2.1	Hazard Identification	5
	2.2	SPCC Compliance	8
	2.3	Oil and Hazardous Material Storage Tables	
3.0	SPII	L PREVENTION	. 10
	3.1	SPCC Features and Operating Procedures	.10
		3.1.1 Supplier Approval	. 10
		3.1.2 Observation of Deliveries	
	3.2	Tests and Inspections	.11
	3.3	Training	
	3.4	Security	. 12
4.0	SPII	LL RESPONSE	. 12
	4.1	Discovery	.12
	4.2	Minor Spill Response	
	4.3	Major Spill Response	.13
	4.4	Evacuation Information	
	4.5	Waste Disposal	.14
5.0	ATT	ACHMENTS	.15
	5.1	Emergency Contacts	16
	5.2	Minor Hazardous Material Spill or leakage form	.17
	5.3	Spill Notification Form	
	5.4	AST Monthly Inspection Form	
1			

## PROMULGATION STATEMENT

#### To All Recipients:

Transmitted herewith is the Draft Hazardous Materials Emergency Plan and Integrated Contingency Plan for the Proposed Bayside Facility. It provides a framework to use in the performing of emergency functions during a hazardous materials incident and/or oil spill.

This Hazardous Materials Emergency Plan includes the four phases of emergency management: (1) Mitigation - those activities which eliminate or reduce the probability of an incident; (2) Preparedness - those activities developed to save lives and minimize damage; and (3) Response - immediate activities which prevent loss of lives and property and provide emergency assistance.

This plan is in accord with existing Federal and Provincial statutes. It will be tested, revised and updated as required. All recipients of this plan are requested to advise the Hatchery Manager regarding recommendations for improvements.

Hatchery Manager Date

## MANAGEMENT APPROVAL

I, the undersigned, having the necessary authority to commit the Bayside facility personnel to the implementation of this Plan, hereby certify that this Spill Prevention, Control, and Countermeasures (SPCC) Plan will be implemented as herein described. A copy of this Plan shall be kept at the facility and will be made available upon request.

Name and Address of Owner/Operator:

Kelly Cove Salmon FW

Address:

Bayside, NB

Authorized Signature

Name (Print): Dr. J.A.K. Elliott.

Title: Vice President of Freshwater Operations.

Date:

## **Emergency Coordinators**

Name/Title	Telephone #
Hatchery Manager	
Cory Taylor, Fresh Water Production	(w)
Manager	Mobile:
Mitchell Dickie, Freshwater Maintenance	(w)
Manager	Mobile:

### 1.0 PURPOSE

The purpose of this Oil Spill Prevention Control and Countermeasures (SPCC), Hazardous Matter Spill Prevention Control and Cleanup, and Facility Emergency Response Plan ("the Plan") is to prevent oil spills and/or releases of hazardous matter from occurring, and to perform safe, efficient and timely response in the event of a spill or leak (both referred to as "spills" herein).

This Integrated Contingency Plan also addresses the proper procedures for prevention and response to releases of hazardous matter in accordance with Water Quality Regulations under the Clean Environment Act and the current Approval to Operate as issued by the New Brunswick Department of Environment.

One purpose of this plan is to identify the chemical hazards that pose a threat to the employees and property at the Bayside facility, and to the citizens and property of the surrounding community. This plan develops mitigation efforts, lessens the potential effects of a hazardous materials incident, coordinates response and necessary assistance during emergencies, and establishes a recovery system to return the facility to its normal condition.

This plan will be reviewed every two years and amended within six months of the review to include more effective prevention and control technology if;

- Such technology will significantly reduce the likelihood of a spill event form the facility
- If such technology has been field-proven at the time of the review.

## 1.1 Using the Plan

In addition to satisfying regulatory requirements, this Plan is a working document at the hatchery. The plan will be used in the following ways:

- As a reference for oil storage and containment system information
- As a reference for storage of hazardous materials
- As a procedure for emergency response
- As a tool for informing new employees (and refreshing existing employees) on practices for preventing and responding to spills and emergencies
- As a guide to facility environmental inspections

The Emergency Coordinator and the Alternate Emergency Coordinator will be trained in the safe and effective implementation of this Plan. In addition, they will train all hatchery personnel in these procedures for spill prevention and control, and emergency evacuation.

During a chemical emergency or oil spill at the Bayside facility, response is coordinated by the Emergency Coordinator, the Hatchery Manager, or the Alternative, Mr. Cory Taylor.

The Emergency Coordinator identifies the character, exact source, amount and extent of any released material. With the assistance of other personnel as needed, the Emergency Coordinator assesses the possible hazards to human health and the environment that may result from the release. This assessment must consider both direct and indirect effects of the incident (e.g., the effects of any toxic, irritating, or asphyxiating gases that are released or generated by fire or the effects of any hazardous surface runoffs from water or chemical agents used to control the release or fire).

The Emergency Coordinator notifies hatchery employees regarding the release and provides emergency notification to the proper local, Provincial, and Federal officials and agencies, when necessary.

## 1.2 SPCC Plan Revisions

The Bayside facility will revise this Plan for any change in the facility design, construction, operation or maintenance that affects the facility's potential for discharging oil or hazardous matter. Revisions must occur as soon as possible, but no later than six months after the change occurs. Additional requirements for the Plan's development and maintenance in accordance with the emergency management rules are described in the following section.

## 1.3 Development and Maintenance

The Bayside facility has the responsibility for the development and maintenance of this Integrated Contingency Plan and its specific emergency response procedures.

An ongoing file of recommended changes of improvements is maintained. An annual review of the plan by the Bayside facility ensures that all procedures, policies, data, and responsibilities are current and reflect actual assignments.

## 1.4 Facility Description

The Bayside facility is a proposed land-based post-smolt salmon hatchery in Bayside, New Brunswick. The facility will consist of the hatchery building and an effluent treatment building.

## 2.0 PREPAREDNESS AND PREVENTION

Training will be provided for employees to recognize potentially hazardous situations and to initiate appropriate responses to minimize employee injury, property damage, and environmental impact. Designated personnel will be trained in the proper and safe use of emergency response equipment, other respiratory protection, personal protective equipment (PPE), and will be fit-tested for respirator use.

Further, the following conditions are met:

- A. Engineering controls are in place to minimize the risk of fire, explosion, or release of hazardous waste.
  - 1. Hazardous materials are labeled and stored appropriately.
  - 2. Signs mark areas containing risks that note the danger and cautions necessary.
  - 3. All chemical processes introduced to the facility are approved for use by the Hatchery Manager.
- B. Emergency equipment is maintained as follows:
  - 1. Telephones are readily available throughout the facility.
  - 2. Fire extinguishers are situated throughout the facility and are inspected on an annual basis.
  - 3. Spill control equipment is available in appropriate areas.

## 2.1 Hazard Identification

The Bayside facility will be committed to the safety of its employees and the surrounding community. Due to the storage of formaldehyde, liquid oxygen and methanol, the Bayside facility has developed this Emergency Response Plan to provide safeguards and an incident response system to implement in the event of a release of hazardous materials.

Knowing what could happen, the likelihood of it happening, and having some idea of the magnitude of the problem(s) that could arise are essential ingredients for emergency planning. Therefore, the first step in this process is the identification and analysis of potential hazardous materials incidents.

The Bayside facility will develop a hazard recognition process, warning systems, emergency response, evacuation procedures, first aid, mitigation and notification requirements to implement in the event of a release of hazardous substances

#### Summary of Internal Chemical Hazards

An evaluation of hazardous chemicals that could potentially be used at the facility was completed. The maximum quantity of chemicals that will be stored on site is not yet finalized.

The following have been identified as extremely hazardous substances that may be at our facility which require emergency planning:

#### MAXIMUM Quantity Stored Estimation

Liquid Oxygen	
Hydrochloric Acid	liters

Other chemicals that may be present at the facility that are not extremely hazardous are (maximum quantity stored has yet to be confirmed):

No. Fuel Oil	gallons
Calcium Chloride	ton
Caustic Soda	ton
Diesel	liters
Ozone	Not stored
Polyaluminium Chloride	liters
TMS	kg
Sodium Hypochlorite	liters
Virkon	kg

All chemicals and petroleum products will be replaced with biodegradable alternatives when possible. In addition, the Bayside facility will strive to minimize usage of chemical and petroleum products.

Hazardous materials will be stored in secure areas to prevent entry by unauthorized personnel. Storage areas will be inspected periodically to verify that no storage containers are rusting, bulging or leaking, and that there is sufficient aisle space between containers to allow for inspection and, if necessary, remediation and clean-up. All chemicals will be stored according to manufacturer's specifications and MSDS sheets for all products will be available close to the point of use and in the office. All necessary protective equipment will be available as described in the MSDS sheets and in compliance with WHSCC and Cooke Aquaculture's health and safety policy. All sources of oil and hazardous materials are located inside the facilities or within locking containment buildings. During non-operational hours, the facilities are locked, preventing unauthorized access to the oil storage areas at the facility. Adequate lighting has been provided such that any person unauthorized to access the facility could be spotted.

All bulk fuel tanks at the hatchery will be double walled tanks and be placed in a containment pit.

#### 2.2 SPCC Compliance

Employees will be trained to contact the Emergency Coordinator in the event of a potentially significant spill or leak. The Emergency Coordinator is responsible for evaluating the spill or emergency and taking appropriate action to address the situation (such as notifying the appropriate authorities and/or contacting a clean-up contractor(s), if necessary).

If a spill, leak or other condition is discovered that may result in the release of oil, action to contain or eliminate the release or otherwise prevent the release will be taken immediately. In the event of an incidental spill or leak, if the substance and its hazards are known and they do not pose a threat, then appropriate absorbent material will be applied by the person who discovered the release in order to contain or control the spill.

Following any spill event, the team will evaluate the success of the spill response and offer recommendations necessary to improve the effectiveness of the hatchery's spill response procedures, equipment or construction. If the release and corrective actions result in changes to the hatchery's operation or maintenance, revision of this Plan is required within six months.

Spill notification forms in Attachment 5.2 of this Plan will be completed and copies will be kept on file in the main office.

## 2.3 Oil and Hazardous Material Storage

#### ABOVEGROUND OIL STROAGE TANKS TBD

Location	Location Capacity (Liters)		Estimate Spill Direction and Rate	Containment and Spill Control Features
		Diesel	Will be Fully Contained	Spill kit will be on- hand

#### CHEMICAL STORAGE

Location	Container/Tank	Product	Nearest Drain	Estimated Spill Direction and Rate	Containment and Spill Control Features
Chemical Storage Area	Pallets	Caustic Soda	N/A dry solid in plastic bag		Will be on concrete surface of acceptable integrity Dust pan and broom readily available
Chemical Storage Area	Pallets	Hydrochloric Acid	Will be less than 10ft from drain	Containment Pallet	Will be on concrete surface of acceptable integrity Spill kit immediately available

#### 3.0 SPILL PREVENTION

#### 3.1 SPCC Features and Operating Procedures

Hatchery employees will be trained to implement spill prevention practices for work with and around oil sources. Hatchery personnel shall use common sense and rely on spill prevention practices at all times to minimize the potential for a release of oil.

For example, the following "common sense" practices are recommended:

- keep container lids securely fastened at all times;
- do not leave portable sources unattended (outside);
- return portable sources to their storage location after use;
- use pads, drip pans, and funnels when transferring product from a portable container;
- protect oil and hazardous material storage from damage by moving equipment;
- any contaminated water within the diked area shall be removed and disposed of by a licensed spill response contractor;
- do not store oil/hazardous matter sources near catch basins or floor drains; and
- loading and unloading of petroleum products shall be attended at all times.

Spill prevention during oil deliveries (offloading) is the primary responsibility of the supplier until the product is safely in the tank or vessel. Dispensing fuel to the Bayside facility equipment is the responsibility of hatchery personnel. The Bayside facility will implement spill prevention measures for equipment filling and truck unloading operations.

#### Supplier Approval

The supplier approval process endeavors to ensure that the vendor meets the minimum requirements and regulations for tank truck unloading as established by the Department of Transportation. These supplier approval procedures also ensure that the vendor understands the site layout, knows the protocols for entering the site and unloading product, and has the necessary spill equipment on board to respond to a spill from the vehicle or fuel delivery hose.

Observation of Deliveries

The Hatchery Manager (or their designee) will supervise deliveries for all new suppliers and will periodically observe deliveries for existing, approved suppliers. Delivery observations include:

- vehicle inspection prior to delivery and departure
- inquiry to ensure the truck contains the right product for the tank
- assurance that the tank can hold what the supplier intends to deliver
- adequate spill response equipment is present
- Facility personnel will monitor the fueling area for safe and proper operation, and will take immediate action to correct any deficiencies

#### 3.2 Tests and Inspections

The personnel at the facility shall perform testing, inspection, and maintenance of all petroleum equipment to keep it performing in an efficient and environmentally sound manner. The tests and inspections shall be performed as discussed in the following subsections.

Inspecting Aboveground Storage Tanks (ASTs)

The AST shall be inspected monthly, and the results shall be recorded on the Monthly AST Inspection Report (Attachment 5.3). Spill response kits kept on site shall also be checked during the monthly AST inspection and restocked as necessary. Inspections include observations of the exterior of the tank for signs of deterioration or spills (leaks), observations of the tank foundation and supports for signs of instability, and observations of the vent, fill and discharge pipes for signs of poor connection, that could cause a spill. In addition to these monthly inspections, the facility will periodically verify the integrity of each tank every ten years, or more often as deemed necessary by the inspection results.

#### Tank Maintenance

All petroleum tank and piping problems shall be immediately reported to the Freshwater Maintenance Manager. Visible oil spills/leaks from tank walls, piping or other components shall be repaired or replaced immediately to prevent the potential for a major spill from the source, or any discharge to the environment.

#### 3.3 Training

Spill prevention and emergency response training is encompassed in the CREW training provided to hatchery employees every two years. Topics relevant to spill prevention which are included in the training program are as follows:

- rules and regulations pertaining to the use and storage of petroleum products;
- inspection, operation and maintenance of spill equipment;
- emergency and spill response / cleanup;
- spill notification; and
- spill prevention practices.

#### 3.4 Security

Site security includes fencing, warning signs and security lighting around the property. All visitors and contractors at the site must check-in with hatchery personnel; and personnel are trained to challenge anyone who is not on a scheduled visit of the property.

#### 4.0 SPILL RESPONSE

This section describes the cleanup response and protocols to follow in the event of oil/hazardous matter spill or other emergency. The uncontrolled discharge of oil to groundwater, surface water or soil is prohibited. It is imperative that action be taken to respond to a spill once it has occurred, and to have a systematic response to any other types of emergencies. In the event of a spill, depending on the volume and characteristics of the material released, the Bayside facility has defined spill response as either a "Minor Spill Response" or "Major Spill Response" ("Spill Emergency"). A list of Emergency Contacts is included in Attachment 5.1.

#### 4.1 Discovery

Every employee working within areas of hazardous substances shall be trained in recognizing spills. Upon discovery of a discharge, or imminent discharge, of any oil or hazardous substance, the discoverer shall immediately notify the Emergency Response Coordinator as to the nature and extent of the emergency.

#### 4.2 Minor Spill Response

A "Minor Spill Response" is defined as one that poses no significant harm to human health or the environment. These spills involve generally less than 5 gallons and can usually be cleaned up by Hatchery personnel. Other characteristics of a minor spill include the following:

- the spilled material is easily stopped or controlled at the time of the spill;
- the spill is localized;
- the spilled material is not likely to reach surface water or groundwater;
- there is little danger to human health; and
- there is little danger of fire or explosion.

In the event of a minor spill the following guidelines shall apply:

- 1. Immediately notify the senior on-site person (i.e. Hatchery Manager).
- 2. The Hatchery Manager will notify the New Brunswick Department of Environment.
- 3. Identify the contents of the spill and refer to the MSDS for chemical hazard information, clean-up tips and special handling procedures.
- 4. Trained personnel will contain the spill with spill response materials and equipment.
- 5. Place spill debris in properly labeled waste containers.
- 6. Complete the Minor Hazardous Material spill/leak Form (Attachment 5.4) and file.

#### 4.3 Major Spill Response

A "major spill" is defined as one involving a spill that cannot be safely controlled or cleaned up. Characteristics include the following:

- the spill is large enough to spread beyond the immediate spill area;
- the spilled material enters surface water or groundwater (regardless of spill size);
- the spill requires special training and equipment to cleanup;
- the spilled material is dangerous to human health; and
- there is a danger of fire or explosion.

In the event of a spill emergency, the following guidelines shall apply:

- 1. All workers shall immediately evacuate the spill site and move upwind/upgrade to a safe distance away from the spill.
- 2. The Emergency Coordinator (or their alternate) will call for medical assistance if workers are injured (no worker shall engage in rescue operations unless they have been properly trained and equipped).
- 3. The Emergency Coordinator shall immediately contact the Department of Environment.
- 4. Notify the local Fire Department and/or Police Department.
- 5. The Emergency Coordinator shall contact the Freshwater (FW) Production Manager and provide details regarding the spill.
- 6. The Emergency Coordinator and Freshwater Production Manager will coordinate cleanup and seek assistance from a cleanup contractor as necessary.
- 7. Complete the Spill Notification Form (Attachment 5.2)
- 8. In the event of a worker is injured during an accidental spill The Emergency Coordinator shall contact the Company Health and Safety Coordinator.

#### 4.4 Evacuation Information

All employees except those designated are to exit the facility. Emergency Escape Route diagrams will be developed and place in a prominent place inside each building. An Evacuation Plan will be developed and posted with the Escape Route Diagrams.

The Emergency Coordinator, or their designee, is responsible for a head count once employees are evacuated. If persons are missing, the Emergency Coordinator must notify all personnel and make every effort.

Once the building is evacuated, no one can re-enter until the Emergency Response Coordinator confirms the facility is safe and authorized return to work.

#### 4.5 Waste Disposal

Wastes resulting from a minor spill response will be containerized in impervious bags, drums or buckets. The waste will be removed from the site by a licensed waste hauler and taken to an approved facility.

Wastes resulting from a major spill response will be removed and disposed by a licensed cleanup contractor under the direction of the Department of the Environment.

# ATTACHMENTS

### EMERGENCY CONTACTS

ORGANIZATION	PHONE
Fire Department	Emergency – 911
Ambulance Service	911
RCMP	911
Charlotte County Hospital	506-465-4444
Poison Control Center	911
Department of Environment Report a spill during normal business hours	1-506-658-2558
Canadian Coast Guard Report a spill after hours	1-800-565-1633

EMERGE	NCY COORDINAT	ORS	
Primary Emergency Response Coordinator	Cory Taylor	Office: Mobile:	
First Alternate Emergency Hatchery Manager		Office:	

### Minor Hazardous Material Leak or Spillage Form:

Originator: Spill Site:	Date
Problem identified:	
In connection with: <ul> <li>Oil</li> <li>Formalin</li> <li>Caustic</li> <li>Methanol</li> <li>Other</li> </ul>	Released to: [] air [] water [] well [] ground [] soil [] containment [] pavement [] other:
Identified Cause of Spill/leak:	
Corrective Action Taken:	
Disposal of Hazardous Material:	
Clean-up Completion Date	
Verification of Action Complete and Ef	fective:
VP of Freshwater Operation	Date:

# SPILL NOTIFICATION FORM

Part A: Basic Spill Data				
Type of Spilled Substance:		Notification Person		
Quantity Released:		Spill Date and Time:		
Location of Spill:		Discovery Date and Time:		
		SPILL DURATION:		
Facility Name & Location: Kelly Cove Salmon Bayside, NB		Release to: [ ] air [ ] well [ ] soil [ ] containment [ ] other	[] water [] ocean [] sewer	
Owner / Company Name: Kelly Cove Salmon Ltd 669 Main Street, Blacks Harbour, NB E5H 1K1		Telephone:     Facility:     24 hr.:		
Nature of spill and any environmental or health ef	ffects:	[ ] Inj	juries [] Fatalities	
Part B: Notification Checklist			_	
Spill Type	Notifi Time	cation Date and	Name of Person that Received Call	
Spill is any amount of petroleum product:				
Department of Environment 1-506-658-2558				
Spill reaches groundwater or surface water:				
Canadian Coast Guard 1-800-565-1633				

### AST MONTHLY INSPECTION REPORT

Tank/Product Capacity			
General Condition of Tank (note any deformations, corrosion, staining etc.)		$ \land $	
General Condition of Secondary Containment (note any cracks, drain valve closed/locked etc.)			
Foundation/Tank Base (note any staining, spills, water against base, etc.)			
Pumps and Piping			
Hose and Fittings	X	7	
Emergency Response Spill Kits	Location # Kit complete? Kit restocked:	Location # Kit complete? Kit restocked:	Location # Kit complete? Kit restocked:
ame:	This report sh	all be kept on file for a	t least three years.

#### Kelly Cove Salmon Ltd - Bayside Facility

# Waste Management Plan

# Bayside, New Brunswick

The following document is a draft Waste Management Plan for Bayside Facility. It includes waste definitions, handling/storage and removal as well as service provider contacts. This document will be updated once the facility is constructed.

### **Draft Waste Management Plan**

**Bayside Facility** 

Waste is generally defined as damaged, defective, or excess material produced through normal operations of the facility. A waste is considered uncontrolled should it leave the facility in a manner not covered in this WMP.

Types of waste that may be generated from a facility and potential sources are described as follows:

- Operational Debris including feed bags, pallets, rope, tanks, and litter and other inorganic materials that may come from daily operation of the facility.
- Hazardous Wastes could potentially include petroleum products, paints, or other materials used at the facility.
- Human Waste includes metabolic waste products from staff and visitors to the facility.
- Routine Mortalities include dead and moribund stock removed from the tanks.
- Major Stock Loss includes mortalities greater than that expected through normal operations.
- Feed and Feces includes fish feed that was not consumed by the stock and spills from automatic or manual feeding systems, as well as feces produced by the stock.

#### 1.1 Operational Debris

Generation will be limited by daily inspection for materials that may be discharged from the facility, and by containing these materials for disposal at a suitable facility.

- Debris will be stored in marked, securely covered containers that are readily accessible by site staff and visitors.
- Items such as pop cans and other recyclable materials are sent for recycling where such a facility is available.
- Large materials (pallets, for example) will be sent to Lake Utopia for reuse/recycling.
- Feed bags will be collected and stored as they are emptied and taken to Fundy Plastics for recycling.
- All contained operational debris described above will be transported as needed to an approved solid waste landfill or recycling facility.
- Staff will be encouraged to participate in regional inspections and clean-ups.
- Any construction related materials or waste created during regular facility maintenance or construction is collected and stored until proper disposal/recycling can be arranged.
- Only facility property will be used for short or long-term storage of operation equipment and/or debris. Shorelines and other off-facility lands, either public or private, must not be used for short or long-term storage of equipment, gear, and/or other operational debris unless they have been approved by the land owner and/or the regulators for this purpose.

#### 1.2 Hazardous Waste

Hazardous materials such as cleaning agents, fuels, paints and oils will only be brought to the facility if they are required for use.

- Any items that may be considered hazardous waste will be transported in appropriate leak proof containers to an approved facility for recycling or disposal.
- Where applicable, chemical and hazardous materials are disposed of as per the manufacturer's instructions on the product labels.
- Used petroleum products associated with normal equipment maintenance will be stored and transported in sealed containers to the nearest waste oil recycling facility.
- Waste oil obtained from the forklift is managed by Liftow.
- Any accidental release of a hazardous substance or contaminant in an amount to be of concern to human health or safety or environmental harm will be reported immediately to the Saint John Regional Office Department of Environment and to the Canada Coast Guard (506-658-2558, 800-565-1633).

#### 1.3 Human Waste

The intended policy is that no human waste will be discharged directly from the facility. The facility will maintain a septic system.

#### 1.4 Routine Mortalities

Generation of this waste type will be minimized by maintaining optimal husbandry and health conditions for the stock.

- Dead and moribund fish will be removed from the tanks once per day. The intention will be to remove mortalities as frequently as possible such that the quantity of the waste per week is minimized.
- All mortalities will be incinerated daily.
- At no time will dead or moribund fish be released into a watershed.

#### 1.5 Major Stock Loss

Major stock loss includes mortalities greater than that expected through normal operations, and could occur through equipment failure, adverse environmental conditions (low oxygen, low temperature), or fish health causes. Major stock loss is not a normal operating condition. However, it is an operational possibility that warrants some pre-planning and preparation.

- Major stock loss mortalities will be removed from tanks.
- Containers not designated for normal mortalities may be used for collection of major stock loss mortalities, provided they are leak proof.
- Mortalities will be disposed of at Cardwell Composting Facility in Penobsquis, New Brunswick. Other avenues may be used in the event that Cardwell is unable to handle the excess fish, this includes other compost facilities, rendering plants, and mink farms in the province of NB.

#### 1.6 Feed and Feces

Feces waste generation will be limited by maintaining optimal stock husbandry and health conditions at the facility, and by feeding the fish according to best available techniques. Waste feed generation will be limited by following clear delivery, storage, and feeding practices.

- Feed will be stored at the facility in covered secure areas including hoppers, bins or buildings. Bags of feed will not be left outside and unattended at the facility.
- Feed will only be brought to the facility on an as-needed basis. Maximum storage capacity is still to be determined.
- Facility staff and feed delivery personnel will take all reasonable and safe precautions to reduce spills during feeding, feed spills will be cleaned up as they occur.
- Amounts of feed given to stock will be based on biomass and environmental conditions present. Feeding will be reduced or stopped if conditions such as low temperature, low oxygen, or fish health events suggest that utilization of feed by the stock will be affected.
- Feeding of stock will be monitored by trained facility staff. Feeding rates will be reduced or stopped as staff observe changes in fish activity indicating a reduction in appetite and/or if uneaten feed is sitting on the bottom of the tank.
- Water quality requirements will be adhered to as per the Approval to Operate.
- Solids (Feces and Excess Feed) filtered out in the system will be retained in sludge storage tanks. The facility's effluent stream will be sent to an effluent treatment system.

1.7 Waste Management Services Contact

A One Pumping Service Ltd. (Human Waste & Fish Waste) 30 Old Bay Road St Stephen, New Brunswick E3L 3X1 506-466-4407

Cardwell Farms Composting Products Inc (Composting) 12315 Route 114 Penobsquis, New Brunswick E4G 2X9 506-433-4078

Fundy Plastics (Plastic Recycling) 5284 Route 1 Pennfield, NB E5H 2C4 506-755-2135

Fero Waste & Recycling Inc (Operational Debris and Recycling) 1300 Berry Mills Road Moncton, New Brunswick E1E 4R8 506-855-FERO(3376)

LiftowLimited(WasteOil) 275 Baig Blvd. Moncton, New Brunswick E1E 1E1 506-853-5083

May 2022



Appendix F Bird, Plant, and Wetland Surveys



David Hyslop 46 Milltown Blvd. St. Stephen, NB E3L 1G3

August 15, 2021

#### Correspondence via email

**Re:** Bird nesting, rare plant and wetland presence/absence surveys for the Post-smolt Production Facility project in Bayside, NB.

#### Introduction

This letter report summarizes the results of a bird nesting, rare plant and wetland presence/absence surveys conducted on August 13, 2021 located off of Chamcook No. 3 Road (Champlain Industrial Park), in Bayside, NB. The intent of the surveys was to determine whether regulated environmental features that have the potential to affect the location of Project design and infrastructure were present (Fig 1). Birds are protected under the Migratory Bird Convention Act (MBCA). While, rare plant species are regulated under the federal Species at Risk Act (SARA) and by the New Brunswick Species at Risk Act (NBSAR). Lastly, wetlands are protected by the Watercourse and Wetland Alteration Regulation (WAWA) in New Brunswick.

#### Site description

Several well sites were surveyed for nest, rare plants and wetlands. In general, the sites are forested ranging from tall shrub swamp dominated by speckled alder to mature closed canopy coniferous forest dominated by white/red spruce and balsam fir.

#### Bird nesting survey methods

There are currently no provincial or federal standards for conducting bird nest surveys, and intrusive nest surveys in complex habitats are not recommended by the Environment and Climate Change Canada (ECCC). As such, the survey was intended to reduce the likelihood of non-compliance with the New Brunswick Wildlife Act, MBCA, SARA, and NBSARA. An unintrusive survey was conducted along the proposed well pad locations and access trail looking for evidence of nesting or actual nests. Observations were made at each of the sites looking for behavioral cues as an indicator of nesting.

In total, the three sites were observed from 7:25 am until 11:55 am, on August 13<sup>th</sup>. The weather was sunny and clear, wind was light (i.e., beaufort 1) and temperature was approximately 17<sup>o</sup>C.

# **B O R R E A L**

#### Rare plant survey methods

A field botanist conducted a vascular vegetation and rare flora survey within the Study Area. A desktop study was conducted prior to the site visit and Species of Conservation Concern (SOCC) screening was conducted by obtaining data from the Atlantic Canada Conservation Data Centre (AC CDC); the search request was limited to within a 5 km radius of the Study Area. This database search provided the following:

- Reported observations of rare and endangered flora and fauna;
- Expert Opinion Maps information to identify species that have not been reported but are expected based upon estimates of habitat and wildlife distribution; and
- Locations of any Special Areas such as the following:
- Managed areas with some level of protection;
- Significant ecological areas of interest;
- National Defense areas; and
- First Nations areas.

Derrick Mitchell, an ecologist with Boreal Environmental, traversed the site by foot, focusing on wetlands and mature forest in a random meandering fashion. In general, these habitats have an elevated potential for the occurrence of rare species. The location of all common species was recorded was recorded once as they were encountered using a Samsung Galaxy Tab 8 with QField software and Garmin GLO GPS receiver with a stated accuracy of +/- 3 m..

#### Wetland delineation methods

The wetland boundary delineation was conducted on Aug 13<sup>th</sup>, 2021 by Derrick Mitchell. The officially sanctioned and scientifically accepted methodology for delineating wetlands in NB is outlined in the Corps of Engineers Wetlands Delineation Manual (2006) and Regional Supplement (2012); however, this survey was intended to be a presence/absence survey and did not require full delineation.

A visual assessment of the wetland habitat was conducted using the following criteria in accordance with the Corps of Engineers Wetlands Delineation Manual:

- A majority of dominant vegetation species are wetland associated species; and,
- Hydrologic conditions exist that result in periods of flooding, ponding, or saturation during the growing season.

Data point locations were sampled to evaluate vegetation, hydrology, and soil data to support a determination of wetland or non-wetland status. The location of boundary points were recorded using a Samsung Galaxy Tab 8 with QField software and Garmin GLO GPS receiver with a stated accuracy of +/- 3 m.



#### Results

No bird nests or rare plants were found during the survey. One wetland boundary was field verified during the survey at the location of well #14. The wetland was identified in the provincial wetland inventory; however, the boundaries are inaccurate. Figure 1 illustrates the actually boundary of Wetland 1 (WL1) in relation to the proposed location of well #14.

#### Closure

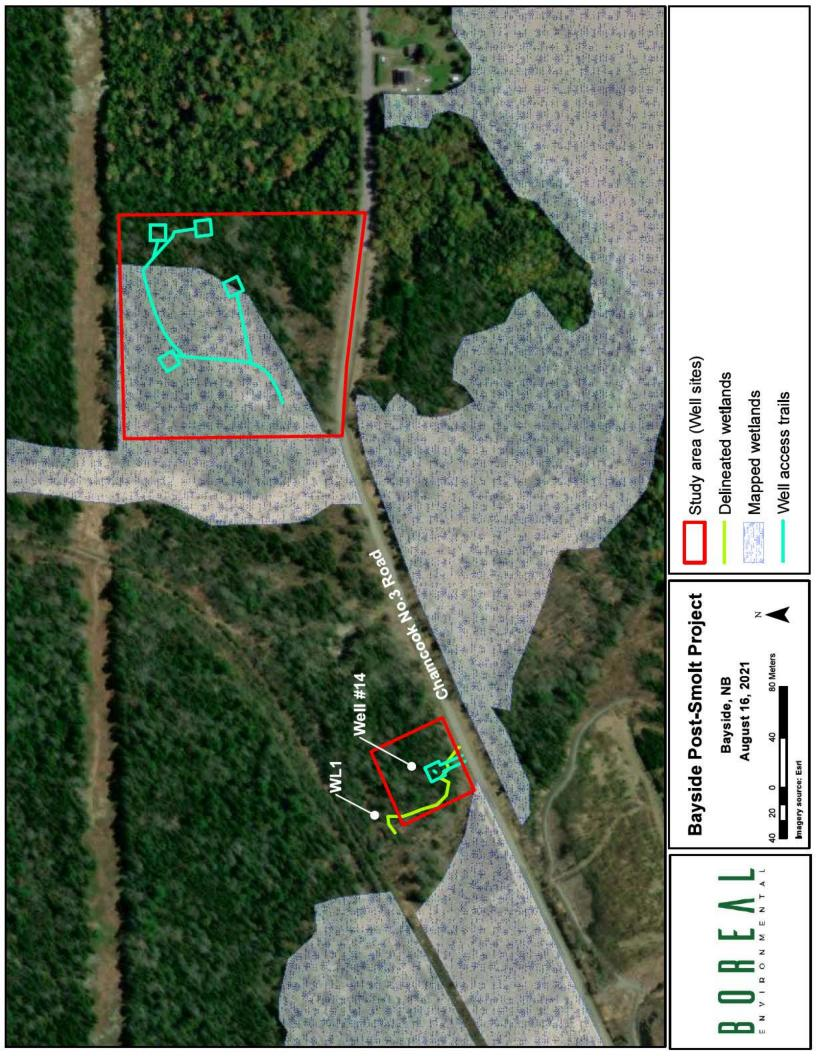
This report was prepared by Derrick Mitchell, *B.Sc.F., R.P.F.* Please do not hesitate to contact if you have any questions or concerns about this report.

Kind Regards,

Durick Mitchell

**Derrick Mitchell** 

Attachment 1 – Figure 1 Study Area



# B O R E L L

Marc Sorensen Sorensen Engineering 134 Carleton Street Saint Andrews, NB E5B 1N9

March 28, 2022

#### Correspondence via email

Re: Addendum for EIA #4561-3-1481 - two additional wells coastal wells (1B & 1C).

#### Introduction

Boreal Environmental was engaged by Marc Sorensen on behalf of Kelly Cove Salmon Limited to conduct a survey of a property owned by Fundy Contractors Ltd. (PID 15068919) in the Champlain Industrial Park in Bayside, New Brunswick (Attachment 1). The undeveloped site is the proposed location of two additional coastal wells which may be used for the proposed Post-Smolt Production Facility Project (EIA #4561-3-1481). The intent of the survey was to verify the presence and/or absence of regulated features such as wetlands and watercourses or Species at Risk (SAR) that may be impacted by the development of the proposed wells and access trail. A bird nesting survey was also conducted during the survey to determine if migratory and/or resident birds were nesting by the development.

#### Site Conditions

A survey was conducted in March 26, 2022 by Derrick Mitchell, a biologist with Boreal. There was no snow cover when at the time of the survey. The proposed access trail Right of Way (RoW) and well sites consist of mature, close canopied forest dominated by eastern white cedar and balsam fir, while the understory vegetation is sparse due to low sunlight levels beneath the tree canopy (See Attachment 2 Photographs 1 and 2). The terrain steadily slopes to the west toward the St. Croix River/Bay of Fundy. Soils were thin, rocky and well drained. (Attachment 2 Photographs 1 and 2).

#### Wetlands and Watercourse

A visual survey of the well sites and access trail RoW was conducted using the following criteria in accordance with the Corps of Engineers Wetlands Delineation Manual for the identification of wetlands:

- A majority of dominant vegetation species are wetland a associated species; and,
- Hydrologic conditions exist that result in periods of flooding, ponding, or saturation during the growing season.

Coastline habitat was also assessed for the presence of coastal wetland features.

# BORREALL NVIRONMENTAL

A visual survey of the site was also conducted for regulated watercourse features defined by the Department of Environment and Local Government (DELG) (i.e., channel width greater than 50 cm in with mineral substrate was conducted).

No wetlands or watercourses were found within the proposed access trail Right of Way (RoW) or test well location. As mentioned above, the coastline was also surveyed for coastal wetlands – no coast wetland was identified (See Attachment 1 Photographs 3 and 4).

#### Plant Species at Risk

The well, access trail and surrounding area were traversed. As previously mentioned, the site consists of dense mature coniferous forest. The closed canopied conditions do not allow for the development of a robust shrub and herbaceous strata, consequentially, it is unlikely that plant SAR and/or SOCC species are present. Plant Species of Conservation Concern (SOCC) reported by the Atlantic Canada Conservation Data Centre (ACCDC) within 5 km of the site are generally associated with wetland habitat which were found. No traditional use tree species such as black ash (Fraxinus nigra) or butternut (Juglans cinerea) were encountered during the survey.

#### **Bird Species at Risk**

The habitat types found on PID 15068919 are very similar to the adjacent site which was surveyed in the summer of 2021. Additionally, both wells and access trial are within 75 m of the breeding bird survey transect conducted in June 2021, this is within auditory detection range which is generally considered to be 150 m for songbirds in forested habitat. Any bird Species at Risk (SAR) would have been recorded if detected during this survey. Please refer to the breeding bird survey report – Bayside Breeding Bird Report submitted to DELG in 2021. One SOCC species (House Wren S1S2B, S1S2M) was detected along the proposed water pipeline corridor approximately 500 m from the proposed well sites during the 2021 survey.

#### **Migratory and Resident Birds**

A migratory/resident bird survey was completed in the morning hours when weather conditions were favourable for conducting bird surveys (i.e., beaufort <3 and no precipitation).

No birds migratory or resident birds were observed during the survey. The General Nesting Periods of Migratory Birds in Canada for Zone C3 indicates that less than 5% of the 84 bird species known to nest in forested habitat are activily nesting between April 12 and April 16 (Environment Canada 2021). Based on the results of the survey and the low probability of nesting before April 15 within forested habitat in zone C4 it is recommended that trees within the RoW be cleared as soon as possible to avoid impacting bird species that may use the site for nesting in the coming weeks.



#### **Report disclaimers and disclosures**

The sole purpose of this report and the associated services performed by Boreal Environmental was to complete a field assessment presence/absence for wetlands that may be located within the proposed access trail RoW and test well site.

The observations made and facts presented in this report are based on a site assessment conducted on March 26, 2022. The report expresses the opinion of Boreal Environmental and is based on technical / scientific knowledge. Boreal Environmental accepts no liability or responsibility whatsoever for or in respect of any use of or reliance upon this report or data by any third party. Boreal Environmental makes no guarantee that the survey results may not be different based on the services of another consultant.

#### Closure

This report was prepared by Derrick Mitchell, *B.Sc.F., R.P.F.* Please do not hesitate to contact if you have any questions or concerns about this report.

Kind Regards,

Dwich Metchell

Derrick Mitchell

Attachment 1 - Figure 1 Attachment 2 – Site photographs

# Breeding Bird and Bird Habitat Report – Post-Smolt Production Facility

Bayside, NB (PID 01235118, 01235522 and 15166184)

PREPARED FOR: SWEENEY INTERNATIONAL MARINE CORP ON BEHALF OF KELLY COVE SALMON LTD

C/o David Hyslop 46 Milltown BLVD. St. Stephen, NB E3L 1G3

# BORREAL

# BORREALL



# Table of Contents

1	Int	troduction1
2	Re	gulatory Framework1
3	Sc	ope of Work2
	3.1	Bird Survey Methodology3
4	Bi	rds and Bird Habitat4
	4.1	Bird Habitat Description4
	4.2	Environmentally Significant Areas (ESAs) and Important Bird Areas (IBAs)5
	4.3	Bird Species of Conservation Concern (SOCC) including Species at Risk (SAR)6
	4.4	Bird Field Survey Results10
5	Rec	ommendations11
6	Clos	sure12
7	Ref	erences12

#### TABLES

Table 1. Summary of Habitat Types by Area and Percent Cover.         5
<b>Table 2.</b> Bird species of special conservation concern reported by the AC CDC as occurring within 5 km         of the Study Area. <b>7</b>
Table 3.         Summary of Bird Species Recorded During the June and July 2020 Breeding Bird Surveys
APPENDICES

Appendix A Site map Appendix B Site photographs Appendix C Atlantic Canada Conservation Data Centre report

## BORREAL ENVIRONMENTAL

Appendix D Breeding bird survey data



## 1 Introduction

In compliance with the *Migratory Bird Convention Act (MBCA), Species at Risk Act (SARA),* and the *New Brunswick Species at Risk Act* (NB SAR), Boreal Environmental (Boreal) was engaged by Sweeny International Marine Corp (SIM Corp) on behalf of Kelly Cove Salmon Ltd., to conduct a breeding bird survey at the location of the Post-Smolt Production Facility (PSPF) in Bayside, NB (the Project). The Project is located along Route 124 on three properties identified in the New Brunswick Geographical Corporation's database as PID's 01235118, 01235522 and 15166184 (the Study Area) (Appendix A). The objective of the assessment was to characterize habitat within the Study Area and evaluate the potential impact of the Project on migratory birds, especially Species of Conservation Concern (SOCC). Project activities such as forest clearing, road building and grubbing have the potential to displace or destroy nests of breeding migratory birds.

This work was conducted to partially fulfill the requirements of the Environmental Impact Assessment (EIA) for the Project (EIA file No. 1481). A map showing the location of the Study Area and associated habitat is provided in Appendix A.

## 2 Regulatory Framework

New Brunswick's Environmental Impact Assessment Regulation provides a framework for proactive environmental planning and opportunities for public involvement (NBDELG, 2019a). As outlined in Schedule A of the Environmental Impact Assessment Regulation *'all waterworks with a capacity greater than fifty cubic metres of water daily'* require provincial environmental impact assessment registration.

The scope of the assessment was prescribed by the following documents:

• Guide to Environmental Impact Assessment in New Brunswick (NBDELG, 2012)

Field survey protocols were developed in consultation with NBDELG and were subsequently undertaken. As part of this process, a review of potentially significant bird presence of important habitats for birds were reviewed within and surrounding the Study Area.

Federal legislation has also been used to guide this report and methodology in terms of issues scoping, effects assessment and mitigation requirements, including, but not limited to the Species at Risk Act (SARA) and Migratory Birds Convention Act (MBCA), 1994.



The Migratory Bird Convention Act (MBCA) provides overarching protection for individual and populations of birds and their nests against harm or destruction (Government of Canada, 1994). The MBCA and associated regulations are administered by Environment Canada through the Canadian Wildlife Service (Government of Canada 1994a). Species groups protected by the MBCA include; songbirds, waterfowl, and seabirds; however, grouse, hawks, eagles, owls, blackbirds or jays do not have protection under the MBCA (Environment Canada 1991), but are protected under the New Brunswick Fish and Wildlife Act (2004).

In 2002, the federal Species at Risk Act (SARA) was created to provide additional protection for plant and wildlife species against extirpation, extinction or endangerment from human activities. Currently, only the species listed in Schedule 1 of SARA are protected federally (Government of Canada 2002). Provisions to protect and recover a species come into effect once it has been listed in Schedule 1 of SARA. The New Brunswick Species at Risk Act (NBSARA) provides legislative protection for species listed on Schedule A.

## 3 Scope of Work

The New Brunswick "Guide to Environmental Impact Assessment in New Brunswick" (EIA Guide; NBDELG 2018) as well as other environmental permitting in both Canada and the U.S.A. requires that physical and natural features be described and assessed to support assessment of environmental effects and permitting including, where appropriate, the collection of field data during appropriate seasonal windows. This information typically includes the following:

- The type, extent, and significance of any wildlife populations and/or habitat;
- Presence of, or potential for, wildlife species of conservation concern (SOCC) and species at risk (SAR) or their habitat; and
- The presence of other environmentally significant areas, including National Wildlife Areas, Migratory Bird Sanctuaries, game reserves, RAMSAR sites (i.e., wetlands of international significance), Important Bird Areas (IBAs), Western Hemisphere Shorebird Reserve Network (WHSHRN) sites, and designated critical habitats for species at risk.

Boreal's terrestrial ecologist conducted field surveys for birds within the Study Area in June of 2021. The scope of work for the surveys for this Project are based upon an understanding of the nature of the Project, the extent of the Study Area, as well as Boreal's experience in assessing similar landscapes/natural systems. For the purposes of this report in supporting the EIA registration for the Project, the scope of the assessment considers the potential for effects on

# 

those species that may be associated with the habitat in this area. Also considered, are species protected by legislation and/or species that have populations that are sensitive to localized human-induced impacts that may affect the viability of local populations.

- **Birds** All migratory birds and their eggs are protected from harm under the MBCA and many non-migratory birds are protected under the New Brunswick *Fish and Wildlife Act*. Among birds, special attention will be given to species of conservation concern and species at risk. We define "species at risk" (abbreviated SAR) as those species that are listed as "Extirpated", "Endangered", or "Threatened" on Schedule 1 of the *Species at Risk Act* (SARA) or the New Brunswick *Species at Risk Act* (NB SARA). We also define "species of conservation concern" (SOCC) as those species that are not SAR but are listed in other parts of SARA, NB SARA, the Committee on the Status of Endangered Wildlife in Canada (COSEWIC), or are regionally rare or endangered by the Atlantic Canada Conservation Data Centre (AC CDC) (i.e., those species with AC CDC S-ranks of "extremely rare" [S1], "rare" [S2], or "uncommon" [S3]);
- Critical or sensitive wildlife habitats These would include:
  - habitats designated as protected Critical Habitat as defined under Section 2 of the SARA;
  - any Environmentally Significant Areas (ESAs) noted for the support of certain wildlife species or groups such as birds (Tims and Craig 1995);
  - o provincially designated Protected Natural Areas (PNAs); and
  - habitats identified as protected or managed for wildlife by federal and provincial authorities or non-governmental organizations (e.g., Ducks unlimited).

Each of these categories will be dealt with in a separate section of this report. For each section, the survey methods will be described and a summary of the results provided.

### 3.1 Bird Survey Methodology

Area searches were conducted within the Study Area on June 13<sup>th</sup>, 2021 starting at 6:35 am and ending at 9:25 am. Weather conditions were favourable for bird detection (i.e., light winds and no precipitation). The location of each bird detected within the Study Area was recorded. Evidence of breeding birds such as nests, territorial displays, alarm calling, individuals flushed, mating, and aggressive defending of territories was recorded.

## BORREAL ENVIRONMENTAL

Species observed or heard singing in suitable nesting habitat were classified as possible breeders. Species exhibiting the following behaviours were also classed as probable breeders:

- courtship behaviour between a male and female;
- birds visiting a probable nest site;
- birds displaying agitated behaviour; and,
- male and female observed together in suitable nesting habitat.

Species were confirmed as breeding if any of the following items or activities were observed:

- nest building or adults carrying nesting material;
- distraction display or injury feigning;
- recently fledged young;
- occupied nest located; and
- adult observed carrying food or fecal sac for young.

## 4 Birds and Bird Habitat

The following section includes a summary of the habitat conditions present within the Study Area, the records of known occurrences for bird SAR and SOCC within the Study Area, and the results of the field surveys.

#### 4.1 Bird Habitat Description

The total size of the Study Area is approximately 8.6 ha. Habitat types include; mature coniferous forest (MC), young deciduous forest (YD), wetland (WL), and unmaintained fields (UFD). The surrounding landscape (i.e., outside of the Study Area) consists of forest, low density residential and industrial development.

Table 1 provides a summary of habitat types by area and percentage of the Study Area occupied by each type. Habitat types identified in the New Brunswick Department of Natural Resources and Energy Development (NRED) forest inventory were verified in the field during the field surveys and adjusted accordingly where the forest inventory differed from the field survey. Detailed descriptions of each habitat type are provided below and site photographs can be viewed in Appendix B.

## BORREAL ENVIRONMENTAL

Stand Type	Area (ha)	Percent of Study Area (%)
Mature conifer (MC)	2.5	29.0
Young deciduous (YD)	3.2	37.0
Unmaintained field/disturbed (UFD)	2.0	23.0
Wetland (WL)	0.9	10.0
Total	8.6	100

TABLE 1. SUMMARY OF HABITAT TYPES BY AREA AND PERCENT COVER.

**Mature coniferous** habitat occupies 2.5 ha (29.0%) of the Study Area and is approximately 50 to 60 years old. The tree stratum is dominated by balsam fir, white spruce and red spruce. The shrub layer is sparsely developed and the herbaceous layer is patchy consisting of a mixture of native forb and graminoid species.

**Young deciduous** habitat occupies 3.2 ha (37.0 %) of the study area and is approximately 15 to 20 years old. The tree stratum is very dense and dominated by white birch, yellow birch and red maple. The shrub layer is mostly absent and the herbaceous layer is patchy consisting of a mixture of various forb and graminoid species.

**Unmaintained Field/Disturbed (UFD)** habitat occupies 2.0 ha (23.0 %) of the Study Areaand is characterized by unmaintained field and disturbed areas regenerating in various forbs and graminoids.

Wetland (UFD) habitat occupies 0.9 ha (10.0%) of the Study Area. The wetland is a large complex extending beyond the proposed project footprint and consists of; tall shrub swamp dominated by speckled alder, marshy areas dominated by emergent species, reeds, graminoids and forbs, and forest swamp dominated by mature tamarack and black spruce.

#### 4.2 Environmentally Significant Areas (ESAs) and Important Bird Areas (IBAs)

According to the Atlantic Canada Conservation Data Centre (AC CDC) report there are three Environmentally Significant Areas (ESA's) for birds within 5 km of the Study Area.

Limeburner's Lake (ESA 819) lies less than 2 km from the Study Area and is an important area for osprey. The area to the west and northwest of the lake supports several pair of breeding osprey.

# BOREAL

Chamcook Lake (ESA 815) is the closest to the Study Area. It is known more for the provision for of habitat for fish, especially lake trout. It is a one of only ten lakes in NB to containing a self-sustaining population of lake trout. It is listed as important habitat for birds and plants as well; however, there is no information regarding birds contained in the AC CDC report.

St. Croix River Estuary (ESA 826) extends from the mouth of the St. Croix River at St. Stephen to the Village of St. Andrews to the southeast. There is considerable intermixing of freshwater from the St. Croix River and tidal water in the Passamaquoddy Bay system; however, the upper estuary is highly stratified, becoming partially-mixed as it widens into Oak Bay. This area is highly productive foraging area for bird species in several feeding guilds.

The nearest Important Bird Area (IBA), Quoddy Region (037) is over 19 km away at its nearest point from the Study Area. The Quoddy Region incorporates the Fundy Isles from Deer Island to the southern coast of Campobello Island.

### 4.3 Bird Species of Conservation Concern (SOCC) including Species at Risk (SAR)

Known historical records of bird SOCC and SAR within 5 km of the Study Area, as reported by the Atlantic Canada Conservation Data Centre (AC CDC 2020; Appendix C), and an estimation of their likelihood of breeding within the Study Area based on availability of suitable habitat, are presented below in Table 2. Although none of the bird species listed in Table 2 were detected during the survey, there is suitable breeding habitat present. All SAR listed in the AC CDC report are addressed below if breeding habitat was present, regardless of whether they were recorded during the field surveys.

Only one SOCC, house wren was recorded during the survey within the Study Area (Appendix A).

Common Name	Scientific Name	Breeding habitat	Probability of occurrence	Potential Breeding Habitat	SARA (Schedule 1) NB ESA	S-Rank	General Status
Bald eagle	Haliaeetus leucocephalus	Tall trees adjacent to water bodies.	Low	Low	Threatened	S3S4B	At Risk
Baltimore oriole	Icterus galbula	Breeds in deciduous or mixed woodland, open forest, or edges, riverside trees and shade trees	Moderate	Moderate	NA	53	Secure
Black-billed cuckoo	Coccyzus erythropthalmus	Deciduous thickets and shrub thickets on the edges of woodland or marshes. Also along shrubby edges of second growth of mixed forest.	Moderate	Moderate	NA	S3B,S3M	Secure
Brown-headed Cowbird	Molothrus ater	Grasslands with low and scattered trees, forest edges, shrub thickets, fields, pastures, orchards, and residential areas.	Moderate	Moderate	NA	S3B,S3M	Secure
Canada warbler	Wilsonia canadensis	Moist dense conifer thickets near wetlands.	Moderate	Moderate	Threatened	S3S4B	At Risk
Cape May Warbler	Setophaga tigrina	Immature to mature spruce and balsam fir over 12 m in height. Prefer area where spruce budworms are abundant.	Low	Low	NA	S3B, S4S5M	Secure
Eastern wood-Pewee	Contopus virens	Intermediate to mature mixed or deciduous forest with sparse understory mid-canopy habitats.	Low	Low	S <mark>pecial</mark> Concern	S4B	Secure
Eastern Kingbird	Tyrannus tyrannus	Fields with scattered shrubs and trees, orchards, and forest edges. Edges of marshes and farmland.	Moderate	Moderate	NA	S3S4B	Sensitive
Indigo bunting	Passerina cyanea	Forest and field edges, road sides, streams, rivers, and abandoned fields.	Moderate	Moderate	Endangered	S3B	At Risk
Northern Mockingbird	Mimus polyglottos	Urban/suburban, farms, roadsides, shrub thickets. Favors areas with dense low shrubs and open ground.	Moderate	Moderate	NA	S2B,S2M	Sensitive
Olive-sided Flycatcher	Contopus cooperi	Open forest, clearcuts or post fire open forest with residual trees.	Moderate	Moderate	Threatened	S3B	Sensitive

TABLE 2. BIRD SPECIES OF SPECIAL CONSERVATION CONCERN REPORTED BY THE AC CDC AS OCCURRING WITHIN 5 KM OF THE STUDY AREA.

Pine Grosbeak	Pinicola enucleator	Open evergreen forests with spruce, pine, or balsam fir.	Moderate	Moderate	AN	S2B,S4S5N,S4S5M	Sensitive
Pine Siskin	Carduelis pinus	Mature coniferous and mixed woods, often around edges or clearings; sometimes in deciduous woods, isolated conifer stands.	Moderate	Moderate	NA	S	Secure
Spotted Sandpiper	Actitis macularius	Edge of fresh water in a wide variety of settings, including lakes, ponds, rivers, streams, in either open or wooded country.	Pow	Low	NA	S3S4B, S5M	Secure
Wilson's Snipe	Gallinago delicata	Prefer wet areas, marshes, bogs, fens, alder and willow swamps, wet meadows, and along rivers and ponds. Avoid areas with tall, dense vegetation, but need patches of cover to hide.	Moderate	Moderate	NA	S3S4B,S5M	Secure
Great crested flycatcher	Myiarchus crinitus	Deciduous/mixed forests, and forest edges or abandoned orchards. Nests in natural cavity or old woodpecker holes.	Moderate	Moderate	NA	S2S3B,S2S3M	Sensitive
Red crossbill	Loxia curvirostra	Prefer mature spruce and balsam fir forests that produce abundant seed for nesting and foraging.	Moderate	Moderate	NA	S3	Secure
Rusty blackbird	Euphagus carolinus	Favours edges of peat bogs, marshes, swamps, beaver ponds and pasture edges near slow-moving streams.	Moderate	Moderate	Special Concern	S3B, S3M	May Be At Risk
Peregrine falcon	Falco peregrinus pop. 1	Nests most often on cliff ledge, sometimes in hollow of broken-off tree snag or in old stick nest of other large bird in tree. Known to nest on ground on hilltop, edge of buildings, bridges, or other structures.	Pow	Low	Special Concern		Endangered



#### **Bald eagle**

Concern over exploitation prevents NB NRED from publishing the precise location of bald eagle nests; however, Bald Eagle nests are often conspicuous and located in large mature trees which are used year after year. No Bald Eagle nests were detected within the Study Area during the survey.

#### Canada warbler

The most recent record of Canada warbler in the AC CDC report is from 2009. An adult was observed carrying food (i.e., confirmed breeding) approximately 3.8 km from the Study Area, but the record is not precise and there is no way of knowing the actual location. Some portions of the wetland adjacent to Chamcook No.3 road would provide habitat for Canada warbler; however, the proposed pipeline right of way (RoW) would impact a very narrow strip immediately adjacent to the road. Habitat would not be fragmented and would remain intact.

#### Eastern wood pewee

The most recent record of eastern wood pewee in the AC CDC report is from 2008. It was noted as a singing male in suitable nesting habitat in the breeding season approximately 3.8 km from the Study Area. The fragmented forested habitats within the Study Area do not represent high quality habitat for eastern wood pewee.

#### Indigo bunting

The AC CDC reports one adult in suitable nesting habitat observed more than two times over a one-week period in 2009. As with other records from 2009 the precision is low (i.e., ±7.0 km). The project is not anticipated to impact indigo bunting habitat and may even create more edge habitat which is indigo buntings preferred habitat.

#### **Olive-sided flycatcher**

AC CDC lists one adult observed in suitable in nesting habitat in 2009. Again this record is not precise with the location stated as 3.8 ±7.0 km from the Study Area. The wetland adjacent to Chamcook No.3 Road represents suitable habitat with scattered snags and trees. The project will not significantly impact this habitat as the pipeline will be located immediately adjacent to the existing road.



#### Rusty blackbird

The last AC CDC record of rusty blackbird is from 1987. The wetland adjacent to Chamcook No.3 Road represents suitable habitat scrubby riparian/wetland habitat. The project will not significantly impact this habitat as the pipeline will be located immediately adjacent to the existing road.

#### Peregrine falcon

Peregrine falcon is known to occur within 5 km of the Study Area; however, there is no suitable habitat within the Study Area. Coastal habitat along the western boundary of the Study Area is mostly forested (Appendix A). The project is not anticipated to effect coastal habitat.

#### 4.4 Bird Field Survey Results

A total of 31 bird species comprised of 84 individuals were recorded during the field survey. The most frequently recorded species were song sparrow, cedar waxwing, northern parula, ovenbird, black-throated green warbler, black and white warbler, American redstart and red-winged blackbird. These species were characteristic of young to mid-successional forest and suburban habitats that are typical of the region. As previously indicated, one SOCC species (house wren) was recorded during the survey. No raptor nests were noted in the Study Area.

When birds were visually detected, they were observed for evidence of nesting behavior (e.g., agitation, distraction displays, pairs in suitable habitat, etc.). The best evidence of breeding observed for each species was recorded in Table 3 below. A summary of the breeding bird survey data collected during the survey conducted during the surveys can be viewed in Table 3. Raw data can be viewed in Appendix D.

Common Name	Scientific Name	Habitat	S-Rank	NB NRED	Status	Number
Alder Flycatcher	Empidonax alnorum	YD	S5B,S5M	Secure	PO	2
American Goldfinch	Carduelis tristis	WL	S5	Secure	PO	2
American Redstart	Setophaga ruticilla	UFD, YD	S5B,S5M	Secure	PO	4
American Robin	Turdus migratorius	MC, UFD, YD	S5B,S5M	Secure	PO	2
Black-and-white Warbler	Mniotilta varia	MC, UFD, YD	S5B,S5M	Secure	PO	4
Black-capped Chickadee	Poecile atricapilla	MC, YD	S5	Secure	PO	2
Black-throated Green Warbler	Dendroica virens	MC, UFD, YD	S5B,S5M	Secure	PO	4
Blue-headed Vireo	Vireo solitarius	MC	S5B,S5M	Secure	PO	1

TABLE 3. SUMMARY OF BIRD SPECIES RECORDED DURING THE JUNE AND JULY 2020 BREEDING BIRD SURVEYS.

#### BORREAL ENVIRONMENTAL

Common Name	Scientific Name	Habitat	S-Rank	NB NRED	Status	Numbe
Cedar Waxwing	Bombycilla cedrorum	YD, WL	S5B,S5M	Secure	PO	8
Chestnut-sided Warbler	Dendroica pensylvanica	YD	S5B,S5M	Secure	PO	1
Common Grackle	Quiscalus quiscula	WE	S5B,S5M	Secure	со	1
Common Yellowthroat	Geothlypis trichas	YD, WL	S5B,S5M	Secure	PO	2
Downy Woodpecker	Picoides pubescens	YD, WL	S5	Secure	PO	2
Golden-crowned Kinglet	Regulus satrapa	MC	S5	Secure	PO	1
Hairy Woodpecker	Picoides villosus	MC, WL	S5	Secure	PO	2
Hermit Thrush	Catharus guttatus	MC	S5B,S5M	Secure	PO	3
House wren	Troglodytes aedon	UFD	S1S2B,S1S2M	Undetermined	PO	1
Least Flycatcher	Empidonax minimus	WL	S5B,S5M	Secure	PO	1
Magnolia Warbler	Dendroica magnolia	MC	S5B,S5M	Secure	PO	1
Northern Cardinal	Cardinalis cardinalis	UF, YD	S4	Secure	PO	2
Northern Parula	Parula americana	MC, UFD, WL, YD	S5B,S5M	Secure	PO	5
Ovenbird	Seiurus aurocapilla	MC, YD	S5B,S5M	Secure	PO	4
Purple Finch	Carpodacus purpureus	WL	S4S5B,SUN,S5M	Secure	PO	1
Red-eyed Vireo	Vireo olivaceus	MC, WL	S5B,S5M	Secure	PO	3
Red-winged Blackbird	Agelaius phoeniceus	WL	S4B,S4M	Secure	PR	4
Song Sparrow	Melospiza melodia	UF	S5B,S5M	Secure	PR	10
Swamp Sparrow	Melospiza georgiana	WL	S5B,S5M	Secure	PO	3
Veery	Catharus fuscescens	YD	S4B,S4M	Secure	PO	2
White-throated Sparrow	Zonotrichia albicollis	UFD	S5B,S5M	Secure	PO	2
Yellow Warbler	Dendroica petechia	UFD, WL	S5B,S5M	Secure	PO	3
						81
Habitat codes: MC – Mature conifer YD – Young deciduous WD –Weedy disturbed WL – Wetland		Breeding status code PO – Possible breedi PR – Probable breed CO – Confirmed bree	ng ing			

#### 5 Recommendations

It is recommended that major clearing activities for well pad and access trails, if required, occur between September 1 and April 7 to avoid destroying bird nests. These activities would not be considered major and would not have a significant impact on bird habitat. Clearing for well pad access that has been conducted to date has had little impact on the existing habitat. The existing well access trails tend to be very narrow and canopy openings small which reduces the effect of habitat fragmentation. No further mitigations are necessary given that the Project



has a relatively small footprint and the impact to birds and bird habitat is expected to be minimal.

#### 6 Closure

This report was prepared by Boreal for SIM Corp on behalf of the Kelly Cove Salmon Ltd., in support of the EIA and permitting of the Project. Boreal has used the degree of care and skill ordinarily exercised under similar circumstances by reputable members of the environmental consulting profession practicing in Canada. Boreal assumes responsibility for conditions which were beyond its scope of work. There is no warranty expressed or implied by Boreal.

The material in the report reflects Boreal's best judgment in light of the information available at the time of preparation. Any use which a third party makes of this report, or any reliance on or decisions made based on it, are the responsibilities of such third parties. Boreal accepts any responsibility for damages, if any, suffered by any third party as a result of decisions made or actions based on this report.

Yours truly,

BOREAL ENVIRONMENTAL for SIM CORP

Durich Matchell

Derrick Mitchell *B.Sc.F., R.P.F.* Terrestrial Ecologist, Boreal Environmental

#### 7 References

Maritime Breeding Bird Atlas. 2021. Second Atlas of Breeding Birds of the Maritime Provinces. Retrieved from: <u>http://www.mba-aom.ca/jsp/pdfdownload.jsp</u>

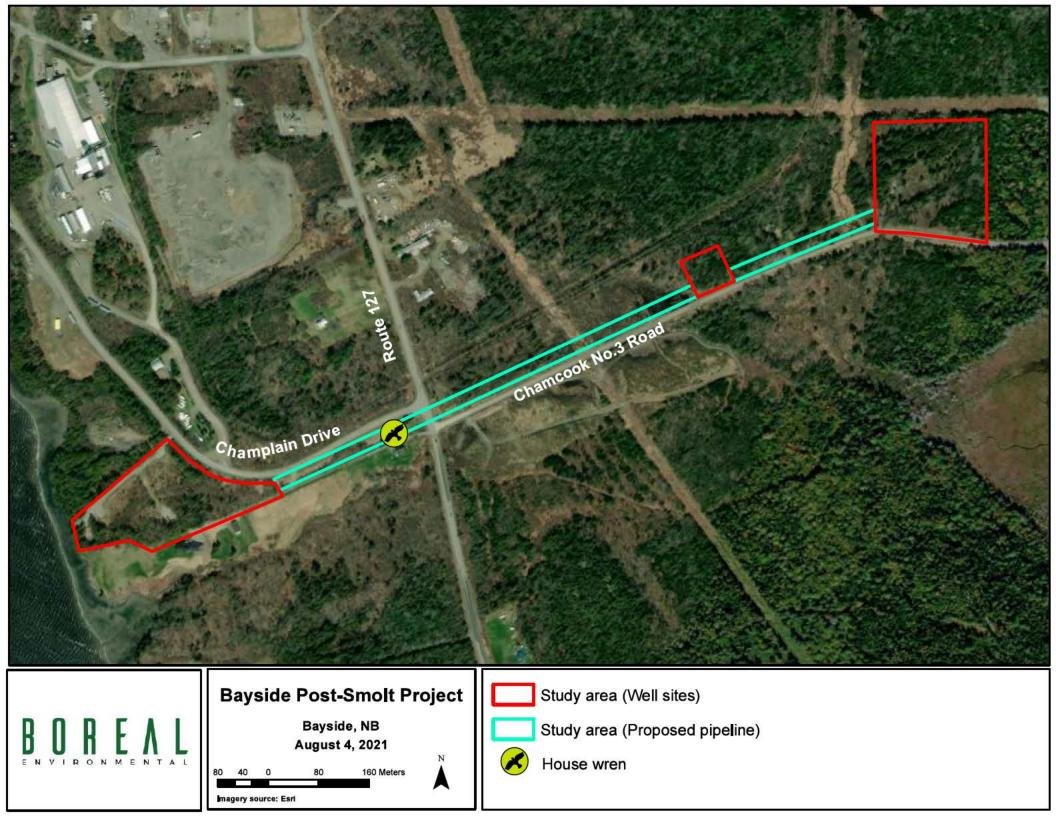
New Brunswick Department of Environment and Local Government (NBDELG). 2018. A Guide to Environmental Impact Assessment in New Brunswick. Retrieved from:

#### BORREAL ENVIRONMENTAL

https://www2.gnb.ca/content/dam/gnb/Departments/env/pdf/EIA-EIE/GuideEnvironmentalImpactAssessment.pdf

## Appendix A

Site Map



## Appendix B


Site photographs



Photograph 1. Representative photograph of young deciduous habitat (YD).



Photograph 3. Representative photograph of mature coniferous habitat (MC).




Photograph 2. Representative photograph of unmaintained field/disturbed habitat (UFD).



Photograph 4. Representative photograph of wetland habitat (WL).



Photograph 5. Representative photograph of unmaintained field/disturbed habitat (UFD).



Photograph 6. Representative photograph of wetland habitat (WL).

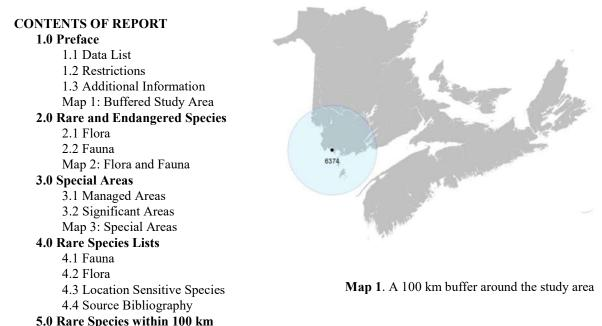
### Appendix C

Atlantic Canada Conservation Data Centre report



#### DATA REPORT 6374: Bayside, NB

Prepared 14 March 2019 by J. Churchill, Data Manager



#### **1.0 PREFACE**

5.1 Source Bibliography

The Atlantic Canada Conservation Data Centre (AC CDC; <u>www.accdc.com</u>) is part of a network of NatureServe data centres and heritage programs serving 50 states in the U.S.A, 10 provinces and 1 territory in Canada, plus several Central and South American countries. The NatureServe network is more than 30 years old and shares a common conservation data methodology. The AC CDC was founded in 1997, and maintains data for the jurisdictions of New Brunswick, Nova Scotia, Prince Edward Island, and Newfoundland and Labrador. Although a non-governmental agency, the AC CDC is supported by 6 federal agencies and 4 provincial governments, as well as through outside grants and data processing fees.

Upon request and for a fee, the AC CDC queries its database and produces customized reports of the rare and endangered flora and fauna known to occur in or near a specified study area. As a supplement to that data, the AC CDC includes locations of managed areas with some level of protection, and known sites of ecological interest or sensitivity.

Included datasets:	
Filename	Contents
BaysideNB 6374ob xls	All Rare and legally protected Flora and Fauna in your study area
BaysideNB 6374ob100km xls	A list of Rare and legally protected <i>Flora and Fauna</i> within 100 km of your study area
BaysideNB 6374ma.xls	All Managed Areas in your study area
BaysideNB 6374sa xls	All Significant Natural Areas in your study area
BaysideNB 6374ff xls	Rare and common Freshwater Fish in your study area (DFO database)

#### 1.1 DATA LIST

#### **1.2 RESTRICTIONS**

The AC CDC makes a strong effort to verify the accuracy of all the data that it manages, but it shall not be held responsible for any inaccuracies in data that it provides. By accepting AC CDC data, recipients assent to the following limits of use:

- a) Data is restricted to use by trained personnel who are sensitive to landowner interests and to potential threats to rare and/or endangered flora and fauna posed by the information provided.
- b) Data is restricted to use by the specified Data User; any third party requiring data must make its own data request.
- c) The AC CDC requires Data Users to cease using and delete data 12 months after receipt, and to make a new request for updated data if necessary at that time.
- d) AC CDC data responses are restricted to the data in our Data System at the time of the data request.
- e) Each record has an estimate of locational uncertainty, which must be referenced in order to understand the record's relevance to a particular location. Please see attached Data Dictionary for details.
- f) AC CDC data responses are not to be construed as exhaustive inventories of taxa in an area.
- g) The absence of a taxon cannot be inferred by its absence in an AC CDC data response.

#### **1.3 ADDITIONAL INFORMATION**

The accompanying Data Dictionary provides metadata for the data provided.

Please direct any additional questions about AC CDC data to the following individuals:

#### Plants, Lichens, Ranking Methods, All other Inquiries

Sean Blaney, Senior Scientist, Executive Director Tel: (506) 364-2658 sean.blaney@accdc.ca

Animals (Fauna) John Klymko, Zoologist Tel: (506) 364-2660 john.klymko@accdc.ca

#### Data Management, GIS

James Churchill, Data Manager Tel: (902) 679-6146 james.churchill@accdc.ca Plant Communities Sarah Robinson, Community Ecologist Tel: (506) 364-2664 sarah.robinson@accdc.ca

Billing Jean Breau Tel: (506) 364-2657 jean.breau@accdc.ca

Questions on the biology of Federal Species at Risk can be directed to AC CDC: (506) 364-2658, with questions on Species at Risk regulations to: Samara Eaton, Canadian Wildlife Service (NB and PE): (506) 364-5060 or Julie McKnight, Canadian Wildlife Service (NS): (902) 426-4196.

For provincial information about rare taxa and protected areas, or information about game animals, deer yards, old growth forests, archeological sites, fish habitat etc., in New Brunswick, please contact Hubert Askanas, Energy and Resource Development: (506) 453-5873.

For provincial information about rare taxa and protected areas, or information about game animals, deer yards, old growth forests, archeological sites, fish habitat etc., in Nova Scotia, please contact Donna Hurlburt, NS DLF: (902) 679-6886. To determine if location-sensitive species (section 4.3) occur near your study site please contact a NS DLF Regional Biologist:

Western: Duncan Bayne (902) 648-3536 Duncan.Bayne@novascotia.ca

Eastern: Lisa Doucette (902) 863-4513 Lisa.Doucette@novascotia.ca Western: Sarah Spencer (902) 634-7555 Sarah.Spencer@novascotia.ca Central: Shavonne Meyer (902) 893-6350 Shavonne.Meyer@novascotia.ca Central: Kimberly George (902) 890-1046 <u>Kimberly.George@novascotia.ca</u>

Eastern: Terry Power (902) 563-3370 Terrance.Power@novascotia.ca

For provincial information about rare taxa and protected areas, or information about game animals, fish habitat etc., in Prince Edward Island, please contact Garry Gregory, PEI Dept. of Communities, Land and Environment: (902) 569-7595.

#### 2.0 RARE AND ENDANGERED SPECIES

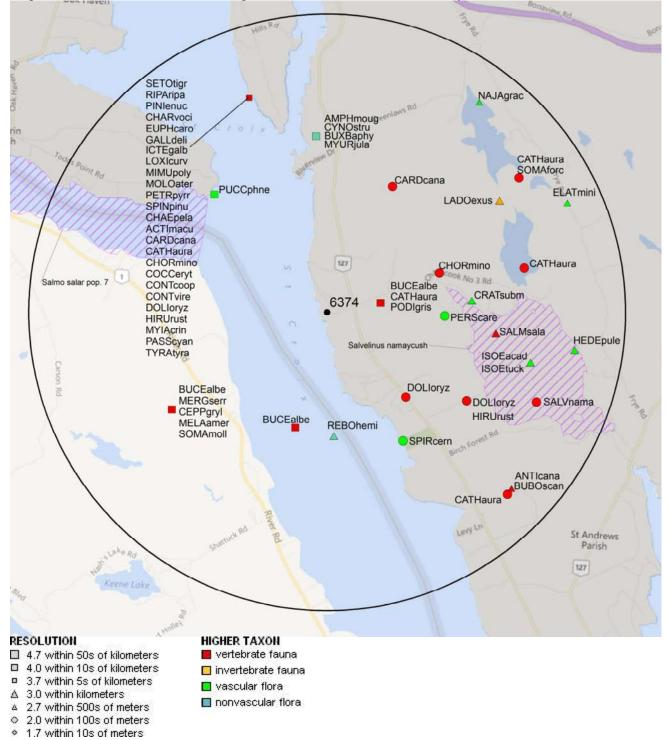
#### 2.1 FLORA

The study area contains 13 records of 9 vascular, 5 records of 5 nonvascular flora (Map 2 and attached: \*ob.xls).

#### 2.2 FAUNA

The study area contains 108 records of 35 vertebrate, 4 records of 2 invertebrate fauna (Map 2 and attached data files - see 1.1 Data List). Please see section 4.3 to determine if 'location-sensitive' species occur near your study site.

Map 2: Known observations of rare and/or protected flora and fauna within the study area.



#### **3.0 SPECIAL AREAS**

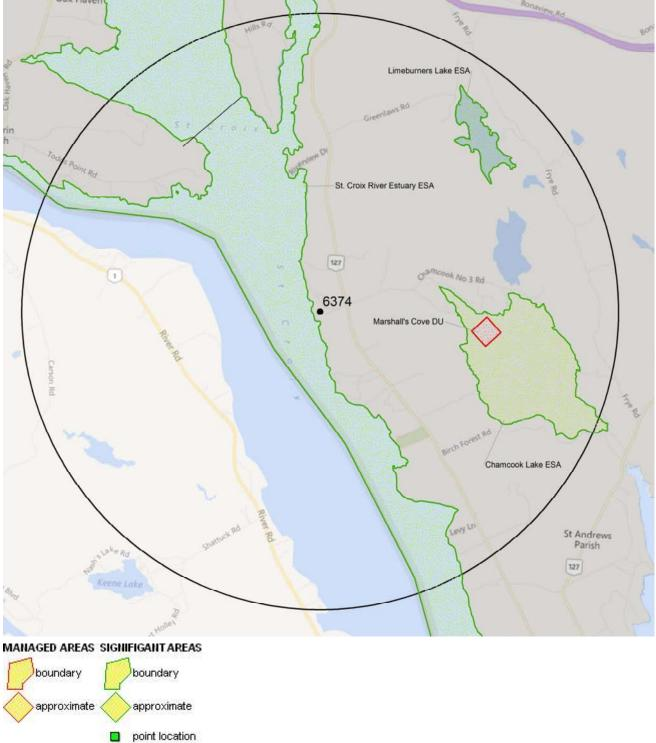
#### **3.1 MANAGED AREAS**

The GIS scan identified 1 managed area in the vicinity of the study area (Map 3 and attached file: \*ma\*.xls).

#### **3.2 SIGNIFICANT AREAS**

The GIS scan identified 3 biologically significant sites in the vicinity of the study area (Map 3 and attached file: \*sa\*.xls).

Map 3: Boundaries and/or locations of known Managed and Significant Areas within the study area.



# Page 5 of 22

# 4.0 RARE SPECIES LISTS

number of observations per taxon and the distance in kilometers from study area centroid to the closest observation ( $\pm$  the precision, in km, of the record). [P] = vascular plant, [N] = nonvascular plant, [A] = vertebrate animal, [I] = invertebrate animal, [C] = community. Note: records are from attached files \*ob.xls/\*ob.shp only. Rare and/or endangered taxa (excluding "location-sensitive" species, section 4.3) within the study area listed in order of concern, beginning with legally listed taxa, with the

# 4.1 FLORA

ť	4.1 FLOINA									
	Scientific Name	Common Name	COSEWIC	SARA	Prov Legal Prot	Prov Rarity Rank	Prov GS Rank	# recs	Distance (km)	
z	Reboulia hemisphaerica	Purple-margined Liverwort				S1S2	6 Not Assessed	-	2.1 ± 1.0	
z	Amphidium mougeotii	a Moss				S2	3 Sensitive	-	$3.0 \pm 8.0$	
z	Cynodontium strumiferum	Strumose Dogtooth Moss				S2	3 Sensitive	-	$3.0 \pm 8.0$	
z	Buxbaumia aphylla	Brown Shield Moss				S2S3	3 Sensitive	-	$3.0 \pm 8.0$	
z	Myurella julacea	Small Mouse-tail Moss				S3S4	4 Secure	-	$3.0 \pm 8.0$	
٩	Hedeoma pulegioides	American False Pennyroyal				S2	4 Secure	-	4.2 ± 1.0	
٩	Persicaria careyi	Carey's Smartweed				S2	3 Sensitive	-	$2.0 \pm 0.0$	
٩	Najas gracillima	Thread-Like Naiad				S2	3 Sensitive	5	$4.3 \pm 0.0$	
٩	Puccinellia phryganodes ssp. neoarctica	Creeping Alkali Grass				S2	3 Sensitive	-	2.7 ± 10.0	
٩	Spiranthes cernua	Nodding Ladies'-Tresses				S2S3	3 Sensitive	-	$2.5 \pm 0.0$	
٩	Isoetes acadiensis	Acadian Quillwort				S2S3	3 Sensitive	-	3.5 ± 1.0	
٩	Elatine minima	Small Waterwort				S3	4 Secure	-	$4.4 \pm 0.0$	
۵.	Isoetes tuckermanii	Tuckerman's Quillwort				S3	4 Secure	-	$3.5 \pm 1.0$	
٩	Crataegus submollis	Quebec Hawthorn				S3?	3 Sensitive	-	2.4 ± 1.0	
4	4.2 FAUNA									
	Scientific <i>Nam</i> e	Common Name	COSEWIC	SARA	Prov Legal Prot	Prov Rarity Rank	Prov GS Rank	# recs	Distance (km)	
۷	Hirundo rustica	Bam Swallow	Threatened	Threatened	Threatened	S2B,S2M	3 Sensitive	5	2 8 ± 0.0	
۷	Chaetura pelagica	Chimney Swift	Threatened	Threatened	Threatened	S2S3B,S2M	1 At Risk	-	3 8 ± 7.0	
۷	Riparia riparia	Bank Swallow	Threatened	Threatened		S2S3B,S2S3M	3 Sensitive	-	3 8 ± 7.0	
۷	Cardellina canadensis	Canada Warbler	Threatened	Threatened	Threatened	S3B,S3M	1 At Risk	4	$2.4 \pm 0.0$	
۷	Dolichonyx oryzivorus	Bobolink	Threatened	Threatened	Threatened	S3B,S3M	3 Sensitive	5	$1 9 \pm 0.0$	
۷	Euphagus carolinus	Rusty Blackbird	Special Concern	Special Concern	Special Concern	S3B,S3M	2 May Be At Risk	-	3 8 ± 7.0	
۷	Contopus cooperi	Olive-sided Flycatcher	Special Concern	Threatened	Threatened	S3B,S3M	1 At Risk	ო	ω	
۷	Chordeiles minor	Common Nighthawk	Special Concern	Threatened	Threatened	S3B,S4M	1 At Risk	£	2 0 ± 0.0	
۷	Contopus virens	Eastern Wood-Pewee	Special Concern	Special Concern	Special Concern	S4B,S4M	4 Secure	2	3 8 ± 7.0	
۷	Bubo scandiacus	Snowy Owl	Not At Risk			S1N,S2S3M	4 Secure	-	4 3 ± 0.0	
۷	Podiceps grisegena	Red-necked Grebe	Not At Risk			S3M,S2N	3 Sensitive	-	σ	
۷	Antigone canadensis	Sandhill Crane				S1B,S1M	8 Accidental	-	က	
۷	Mimus polyglottos	Northern Mockingbird				S2B,S2M	3 Sensitive	-	3 8 ± 7.0	
<	Pinicola enucleator	Pine Grosbeak				S2B,S4S5N,S4S5M		<del>-</del>	3.8 ± 7.0	
۷	Salmo salar	Atlantic Salmon				S2S3	2 May Be At Risk	-	2 9 ± 1.0	
۷	Myiarchus crinitus	Great Crested Flycatcher				S2S3B,S2S3M	3 Sensitive	-	3 8 ± 7.0	
۷	Petrochelidon pyrrhonota	Cliff Swallow				S2S3B,S2S3M	3 Sensitive	-	3 8 ± 7.0	
۷	Cepphus grylle	Black Guillemot				S3	4 Secure	-	3.1 ± 16.0	
۷	Loxia curvirostra	Red Crossbill				S3	4 Secure	2	3 8 ± 7.0	
۷	Spinus pinus	Pine Siskin				S3	4 Secure	-	3 8 ± 7.0	
۷	Salvelinus namaycush	Lake Trout				S3	3 Sensitive	-	3 8 ± 0.0	
۷	Cathartes aura	Turkey Vulture				S3B,S3M	4 Secure	6	$0.9 \pm 5.0$	
۷	Charadrius vociferus	Killdeer				S3B,S3M	3 Sensitive	2	3 8 ± 7.0	
۷	Coccyzus erythropthalmus	Black-billed Cuckoo				S3B,S3M	4 Secure	-	3 8 ± 7.0	
۷	Passerina cyanea	Indigo Bunting				S3B,S3M	4 Secure	-	3 8 ± 7.0	
۷	Molothrus ater	Brown-headed Cowbird				S3B,S3M	2 May Be At Risk	-	3 8 ± 7.0	
∢	Icterus galbula	Baltimore Oriole				S3B,S3M	4 Secure	-	3 8 ± 7.0	

2
2
÷
0
9
e e e
Ра

T

	Scientific <i>Nam</i> e	Common Name	COSEWIC	SARA	Prov Legal Prot	Prov Legal Prot Prov Rarity Rank Prov GS Rank # recs Distance (km)	Prov GS Rank	# recs	Distance (km)
۲	Somateria mollissima	Common Eider				S3B,S4M,S3N	4 Secure	19	3.1 ± 16.0
۷	Setophaga tigrina	Cape May Warbler				S3B,S4S5M	4 Secure	-	3 8 ± 7.0
۷	Mergus serrator	Red-breasted Merganser				S3B,S5M,S4S5N	4 Secure	2	3.1 ± 16.0
۷	Melanitta americana	Black Scoter				S3M,S1S2N	3 Sensitive	9	3.1 ± 16.0
۷	Bucephala albeola	Bufflehead				S3M,S2N	3 Sensitive	18	$0.9 \pm 8.0$
۷	Tyrannus tyrannus	Eastern Kingbird				S3S4B,S3S4M	3 Sensitive	e	3 8 ± 7.0
۷	Actitis macularius	Spotted Sandpiper				S3S4B,S5M	4 Secure	e	3 8 ± 7.0
۷	Gallinago delicata	Wilson's Snipe				S3S4B,S5M	4 Secure	-	3 8 ± 7.0
-	Ladona exusta	White Corporal				S2	5 Undetermined	-	$3.4 \pm 1.0$
-	Somatochlora forcipata	Forcipate Emerald				S3	4 Secure	ო	3.4 ± 1.0

# **4.3 LOCATION SENSITIVE SPECIES**

The Department of Natural Resources in each Maritimes province considers a number of species "location sensitive". Concern about exploitation of location-sensitive species precludes inclusion of precise coordinates in this report. Those intersecting your study area are indicated below with "YES"

New Brunswick				
Scientific Name	Common Name	SARA	Prov Legal Prot	Prov Legal Prot Known within the Study Site?
Chrysemys picta picta	Eastern Painted Turtle			No
Chelydra serpentina	Snapping Turtle	Special Concern	Special Concern	No
Glyptemys insculpta	Wood Turtle	Threatened	Threatened	No
Haliaeetus leucocephalus	Bald Eagle		Endangered	Yes
Falco peregrinus pop. 1	Peregrine Falcon - anatum/tundrius pop.	Special Concern	Endangered	Yes
Cicindela marginipennis	Cobblestone Tiger Beetle	Endangered	Endangered	No
Coenonympha nipisiquit	Maritime Ringlet	Endangered	Endangered	No
Bat Hibernaculum		[Endangered]	[Endangered] <sup>1</sup>	No

1 Myotis lucifigus (Lit le Brown Myotis), Myotis septentrionalis (Long-eared Myotis), and Perimyotis subflavus (Tri-colored Bat or Eastern Pipistrelle) are all Endangered under the Federal Species at Risk Act and the NB Species at Risk Act and Ri

# 4.4 SOURCE BIBLIOGRAPHY

The recipient of these data shall acknowledge the AC CDC and the data sources listed below in any documents, reports, publications or presentations, in which this dataset makes a significant contribution.

- Hicks, Andrew. 2009. Coastal Waterfowl Surveys Database, 2000-08. Canadian Wildlife Service, Sackville, 46488 recs (11149 non-zero)
  - Lepage, D. 2014. Maritime Breeding Bird Atlas Database. Bird Studies Canada, Sackville NB, 407,838 recs.
    - Erskine, A.J. 1992. Maritime Breeding Bird Atlas Database. NS Museum & Nimbus Publ., Halifax, 82,125 recs.
- Bateman, M.C. 2001. Coastal Waterfowl Surveys Database, 1965-2001. Canadian Wildlife Service, Sackville, 667 recs.
  - Benedict, B. Connell Herbarium Specimens. University New Brunswick, Fredericton. 2003.
- eBird. 2014. eBird Basic Dataset. Version: EBD\_relNov-2014. Ithaca, New York. Nov 2014. Cornell Lab of Orni hology, 25036 recs.
  - Belland, R.J. Maritimes moss records from various herbarium databases. 2014.
- Brunelle, P.-M. (compiler). 2009. ADIP/MDDS Odonata Database: data to 2006 inclusive. Atlantic Dragonfly Inventory Program (ADIP), 24200 recs.
- Benedict, B. Connell Herbarium Specimens (Data) . University New Brunswick, Fredericton. 2003. Tims, J. & Craig, N. 1995. Environmentally Significant Areas in New Brunswick (NBESA). NB Dept of Environment & Nature Trust of New Brunswick Inc, 6042 recs. Tims, J. & Craig, N. 1995. Environmentally Significant Areas in New Brunswick (NBESA). NB Dept of Environment & Nature Trust of New Brunswick Inc.
- - Atlantic Canada Conservation Area Database (ARCAD)
- Bagnell, B.A. 2001. New Brunswick Bryophyte Occurrences. B&B Botanical, Sussex, 478 recs.

- Clayden, S.R. 2007. NBM Science Collections databases: vascular plants. New Brunswick Museum, Saint John NB, download Mar. 2007, 6914 recs. Cronin, P. & Ayer, C.; Dubee, B.; Hooper, W.C.; LeBlanc, E.; Madden, A.; Pettigrew, T.; Seymour, P. 1998. Fish Species Management Plans (draft). NB DNRE Internal Report. Fredericton, 164pp. Dept of Fisheris & Oceans, source unspecified. Dept of Fisheris & Oceans. 2001. Atlantic Salmon Maritime provinces overview for 2000. DFO.

## CITATION # recs

- Hinds, H.R. 1986. Notes on New Brunswick plant collections. Connell Memorial Herbarium, unpubl, 739 recs. Hinds, H.R. 1999. Connell Herbarium Database. University New Brunswick, Fredericton, 131 recs.

# 5.0 RARE SPECIES WITHIN 100 KM

A 100 km buffer around the study area contains 27553 records of 150 vertebrate and 886 records of 71 invertebrate fauna; 4820 records of 331 vascular, 236 records of 90 nonvascular flora (attached: \*ob100km.xls). Taxa within 100 km of the study site that are rare and/or endangered in the province in which the study site occurs (including "location-sensitive" species). All ranks correspond to the province in which the study site falls, even for out-of-province records. Taxa are listed in order of concern, beginning with legally listed taxa, with the number of observations per taxon and the distance in kilometers from study area centroid to the closest observation ( $\pm$  the precision, in km, of the record).

<i>is septentrionalis</i> Northern Long-eared Myotis Endangered <i>laena glacialis</i> North Allantic Right Whale Endangered <i>advius melodus</i> North Allantic Right Whale Endangered <i>advius melodus</i> Reader Pipsitelle Endangered <i>advius melodus</i> Piping Plover melodus ssp <i>leatherback</i> Sea Turtle - Endangered <i>intic pop</i> ) Atlantic Salmon - Inner Bay <i>co salar pop</i> . 1 Atlantic Salmon - Inner Bay <i>eatherback</i> Sea Turtle - Endangered <i>intic pop</i> ) Atlantic Salmon - Inner Bay <i>eatherback</i> Sea Turtle - Endangered <i>inter pop</i> . 1 Atlantic Salmon - Inner Bay <i>eatherback</i> Sea Turtle - Endangered <i>inter pop</i> . 2 Atlantic Salmon - Inner Bay <i>eatherback</i> Sea Turtle - Endangered <i>inter anutus nufa</i> Red-headed Woodpecker <i>inter anutus nufa</i> Red-headed Woodpecker <i>inter andus pop</i> . 2 Atlantic Salmon (All Antic <i>inter anutus nufa</i> Red-headed Woodpecker <i>inter andus pop</i> . 2 Atlantic Salmon (All Antic <i>inter andus pop</i> . 2 Atlantic Salmon (All Antic <i>inter anagina citrea Woodpared Calibu</i> (Atlantic <i>inter anagina citrea Woodpared Calibu</i> (Atlantic <i>inter andus pop</i> . 2 Atlantic <i>inter anagina is lucifugus exilis actea Wood Thrush Threatened tura pelagica do rustica Barn Swallow Threatened do rustica Barn Swallow threatened do nustica andensis concern andensis concern barny cortica farata barnic concern barny cortica farata barding concern barnic subter concern barna concern barners concern barna concern barna concern barna concern barna concern concern barna concern concern</i>	Group	Scientific Name	Common Name	COSEWIC	SARA	Prov Legal Prot	Prov Rarity Rank	Prov GS Rank	# recs	Distance (km)	Prov
Endangened         Endangened         Endangened         Endangened         S17.B.S.1M         IARK           Exbaners         Research         Research         Research         Research         Research         IARK           Chandropend         Endangened         Endangened         Endangened         S17.B.S.1M         IARK           Chandropend         Phyny Phover melous         Phyny Phover melous         Findangened         S17.B.S.1M         IARK           Chandropend         Salmo safer por.1         Attaintic spin.         Endangened         S12.S.1M         IARK           Salmo safer por.1         Attaintic spin.         Endangened         Endangened         S12.S.1M         IARK           Salmo safer por.1         Attaintic spin.         Endangened         Endangened         Endangened         S12.S.1M         IARK           Salmo safer por.1         Attaintic spin.         Endangened         Endangened         Endangened         S12.S.1M         IARK           Salmo safer por.1         Attaintic pon.         Endangened         Endangened         Endangened         S12.S.1M         IARK           Pagotint activerands         Rest Kinch Hank         Endangened         Endangened         Endangened         Endangened         Endangened         Endangened </td <td>A</td> <td>Myotis septentrionalis</td> <td>Northern Long-eared Myotis</td> <td>Endangered</td> <td>Endangered</td> <td>Endangered</td> <td>S1</td> <td>1 At Risk</td> <td>13</td> <td>71 2 ± 1.0</td> <td>BN</td>	A	Myotis septentrionalis	Northern Long-eared Myotis	Endangered	Endangered	Endangered	S1	1 At Risk	13	71 2 ± 1.0	BN
Enderangend         Endangened         Endangened         Endangened         Sint         1 Ar Risk           Exemanding         Piprag prover medicinas spo         Endangened         Endangened         Sint         1 Ar Risk           Democriands         Rosented         Endangened         Endangened         Sint         1 Ar Risk           Democriand         Rosentia         Rosentia         Endangened         Sinteric pop         1 Ar Risk           Democriand         Resentia         Rosentia         Rosent	A	Perimyotis subflavus	Eastern Pipistrelle	Endangered	Endangered	Endangered	S1	1 At Risk	2	$80 \ 2 \pm 0.0$	BB
Charantius medidus         Resease Frain         Endangered         Endangered         Endangered         Endangered         Endangered         Sign N         1/R Bis N           Democrients contaces         Pipor         Prover Jourge         Sign N         1/R Bis N         1/R Bis N           Samo salar pop 1         Attaints Caninor - Imer Bay         Endangered         Endangered         Endangered         Endangered         Sign N         1/R Bis N           Samo salar pop 1         Attaints Caninor - Imer Bay         Endangered         Endangered         Endangered         Endangered         Endangered         Endangered         Endangered         Sign N         1/R Bis N           Zaloffs cantus trife         Red Knot Infa ssp         Endangered	A	Eubalaena glacialis	North Atlantic Right Whale	Endangered	Endangered	Endangered	S1		9	20.1 ± 1.0	BB
Characteristis moduls         Endangered	A	Sterna dougallii	Roseate Tern	Endangered	Endangered	Endangered	S1?B,S1?M	1 At Risk	21	$9.4 \pm 5.0$	BB
Paramocholys contrease         Entherback Sea Tutlet - Allantic Softon         Endangered Findinger         Endangered Endangered         Endangered	A	Charadrius melodus melodus	Piping Plover melodus ssp	Endangered	Endangered	Endangered	S1B,S1M	1 At Risk	24	$52 \pm 0.0$	BB
Silmo salar pop. 1         Attentic Saimon - Inner Bay         Endangered         Endangered         Endangered         Endangered         Endangered         Endangered         Endangered         Endangered         Endangered         SNA         B Accidental           Pagonita senturs rufe         Red Knot trass         Red Knot trass         Endangered         Endangered         Endangered         Endangered         Endangered         SNA         B Accidental           Pagonita betware         Red Knot trass         Red Knot trass         Endangered         Endangered         Endangered         Endangered         Endangered         SNA         B Accidental           Pagonita         Red Knot trass         Red-franced Woodpecker         Endangered         Endangered         Endangered         Endangered         Endangered         Endangered         Endangered         SNA         B Accidental           Range         Red-frame         Woodland Cathou (Allantic         Endangered	٨	Dermochelys coriacea (Atlantic pop )	Leatherback Sea Turtle - Atlantic pop.	Endangered	Endangered	Endangered	S1S2N	1 At Risk	4	59 9 ± 0.0	NB
Calibries canture rule         Red Knortula sep         Endangered	٨	Salmo salar pop. 1	Atlantic Salmon - Inner Bay of Fundy pop	Endangered	Endangered	Endangered	S2	2 May Be At Risk	ю	46.6 ± 0.0	NB
Peopohlie eturnes         Ivoy Guil         Endangered         E	A	Calidris canutus rufa	Red Knot rufa ssp	Endangered	Endangered	Endangered	S2M	1 At Risk	379	8.7 ± 0.0	NB
Medianerpse en/incoaphalus         Recharaded modepetier         Endangered         Threatened         SNA         8 Accidental Barcharaded mode           Protonotaria otree         Recharaded mode         Endangered         Endangered         Endangered         SNA         8 Accidental Barcharaded           Rangfier farandus pop. 2         Woodland Caribou (Manthe: Colinus virginarus         Nontern Bobwhite         Endangered         Endangered         Endangered         SNA         8 Accidental Barcharade           Rangfier farandus pop. 2         Woodland Caribou (Manthe: Colinus virginarus         Nontern Bobwhite         Endangered         Endangered         Endangered         Endangered         Endangered         Endangered         Endangered         Endangered         SNA         8 Accidental Barchara           Motor modeling         Nood Truste         Endangered         Threatened         T	A	Pagophila eburnea	Ivory Gull	Endangered	Endangered	0	SNA	8 Accidental	2	$40.2 \pm 14.0$	BB
Protonotaria cirea         Protonotary Varbier         Endangered         Endangered         Endangered         Endangered         Endangered         Endangered         SNA         8 Accidental           Ranglier tarandus pop. 2         Gastp1-sis pop.)         Uvooldiand Caribou (Atlantic)         Endangered         Endangered         Endangered         Endangered         Stripated         SX         0.1 Extirpate           Colinus visition         Numelia magna         Eastern Meadowlark         Tineatened         Tineatened         Tineatened         Tineatened         Sis SSISSIM         2 May Be AI           Antrostormus vocierus         Eastern Winp-Poor-Will         Tineatened         Tineatened         Tineatened         Tineatened         Tineatened         Sis SSISSIM         2 May Be AI           Antrostormus vocierus         Eastern Winp-Poor-Will         Tineatened         Tineatened         Tineatened         Tineatened         Sis SSIS         1 At Risk           Antrostormus vocierus         Barn Swallow         Tineatened         Tineatened         Tineatened         Sis SSIS         1 At Risk           Antrostormus vocierus         Barn Swallow         Tineatened         Tineatened         Tineatened         Sis SSIS         1 At Risk           Catinaris fictoro         Tineatened         Tineatened	٩	Melanerpes erythrocephalus	Red-headed Woodpecker	Endangered	Threatened		SNA	8 Accidental	10	39 9 ± 7.0	BB
Rangiter tarandus pop. 2       Woodinanus       Woodinanus       Wighinanus       Wighinanus       O.1 Extirpated         Colinus virginianus       Northern Bowhite       Endangered       Endangered       Endangered       Endangered       Endangered       Endangered       Endangered       Threatened       Tart Risk         Antrostonus       Barris Sungeon       Threatened	٩	Protonotaria citrea	Prothonotary Warbler	Endangered	Endangered		SNA	8 Accidental	4	$49.6 \pm 3.0$	NB
Colinus vigninarus         Northeir         Endangered         Endangered         Endangered         Endangered         Timeatened         T	A	Rangifer tarandus pop. 2	Woodland Caribou (Atlantic- Gasp hrsie pop.)	Endangered	Endangered	Extirpated	SX	0.1 Extirpated	с	37 3 ± 1.0	BB
Words         Little Brown Myotis         Endangered         Endangered         Endangered         Threatened         Threatened         Threatened         Threatened         Threatened         SIX.M         2 May Be AI           Hylocichla mustelina         Vood Thrush         Threatened         Threatened         Threatened         Threatened         SIS.S.S.S.M         1 At Risk           Hylocichla mustelina         Vood Thrush         Threatened         Threatened         Threatened         SIS.S.S.S.M         1 At Risk           Antrostomus vorferus         Eastem Whylop         Threatened         Threatened         Threatened         SIS.S.S.S.S.S.S.S.S.S.S.S.S.S.S.S.S.S.S	۷	Colinus virginianus	Northern Bobwhite	Endangered	Endangered				2	81 9 ± 7.0	NB
Sturnel     Sturnel     Threatened     Threatened     Threatened     Sturs     Stars	A	Myotis lucifugus	Little Brown Myotis	Endangered	Endangered				54	$11.6 \pm 5.0$	NB
Hotorychus exilis         Least Bittem         Threatened         Threatened         Threatened         Threatened         SIS2B_SIS2M         1 At Risk           Hytoricha mustelina         Wood Thush         Threatened         Threatened         Threatened         SIS2B_SIS2M         1 At Risk           Antrostorus vocierus         Barn Wilp-Poor-Will         Threatened         Threatened         SIS2B_SIS2M         1 At Risk           Antrostorus vocierus         Barn Wilp-Poor-Will         Threatened         Threatened         SIS2B_SIS2M         1 At Risk           Antrostorus         Vocierus         Barn Swallow         Threatened         Threatened         SISS_SIM         1 At Risk           Chaetura pelagica         Chinney Swift         Threatened         Threatened         Threatened         Siss_SIM         1 At Risk           Chaetura pelagica         Chinney Swift         Threatened         Threatened         Threatened         Threatened         Threatened         Siss_SIM         1 At Risk           Chaetura pelagica         Chinney Swift         Threatened         Threatened         Threatened         Siss_SISM         1 At Risk           Algebraser oxyrinclus         Band Warbler         Threatened         Threatened         Threatened         Siss_SISS_SIM         1 At Risk	A	Sturnella magna	Eastern Meadowlark	Threatened	Threatened	Threatened	S1B,S1M	2 May Be At Risk	20	9.4 ± 1.0	BB
Hylocichla mustelina         Vood Thrush         Threatened         Threatened         Threatened         S1S2B,S1S2M         2 May Be At Risk           Antrodo surrise         Eastern With-Poor-Will         Threatened         Threatened         Threatened         285,S2M         1 At Risk           Antrodo surrise         Barn Swallow         Threatened         Threatened         Threatened         285,S2M         1 At Risk           Antrodo surrise         Barn Swallow         Threatened         Threatened         Threatened         283,S2M         1 At Risk           Catharus bicknelli         Bicknellis Thrush         Threatened         Threatened         Threatened         1 At Risk           Catharus bicknelli         Bicknellis Thrush         Threatened         Threatened         Threatened         1 At Risk           Catharus bicknelli         Bark Swallow         Threatened         Threatened         Threatened         2523,S2M         1 At Risk           Catharus bicknellis         Thrush         Threatened         Threatened         Threatened         1 At Risk           Catharus bicknellis         Manuic Surrise         Threatened         Threatened         Signistive           Catharus prisculta         Nood Turte         Threatened         Threatened         Threatened	A	Ixobrychus exilis	Least Bittem	Threatened	Threatened	Threatened	S1S2B,S1S2M	1 At Risk	25	$24\ 0\pm 0.0$	BB
Antrostomus vociferus         Eastern Whip-Poor-Will         Threatened         Threatened         Threatened         ZB,S2M           Hirundo rustical         Barn Swallow         Threatened         Threatened         Threatened         S2B,S2M           Capternys inscupta         Bicknell's         Nood Turte         Threatened         Threatened         S2B,S2M           Cippternys inscupta         Wood Turte         Threatened         Threatened         Threatened         S2B,S2M           Chaetura pelagica         Chinney Swift         Threatened         Threatened         Threatened         S2B,S2M           Chaetura pelagica         Chinney Swift         Threatened         Threatened         Threatened         S2B,S2M           Chaetura pelagica         Chinney Swift         Threatened         Threatened         S2B,S2M           Chaetura pelagica         Chinney Swift         Threatened         Threatened         S2B,S3M           Chaetura pelagica         Concern         Threatened         Threatened         S2B,S3M           Anguila rostrata         Anderican Eel         Threatened         Threatened         S1B,S1SM           Anguila rostrata         Manerican Eel         Threatened         Threatened         S1B,S1SM           Vermivora chysoptera	A	Hylocichla mustelina	Wood Thrush	Threatened	Threatened	Threatened	S1S2B,S1S2M		137	9.6 ± 7.0	BB
Hirundo rusticaBarn SwallowThreatenedThreatenedZB,S2MCatharus bicknelliBicknell's ThrushThreatenedSB,S2MCiptemys inscuptaVood TurtleThreatenedThreatenedSB,S2MCiptemys inscuptaVood TurtleThreatenedThreatenedSS3Ciptemys inscuptaChimney SwithThreatenedThreatenedSS3Ciptemys inscuptaChimney SwithThreatenedThreatenedSS3Ciptemys inscuptaChimney SwithThreatenedThreatenedSS3Ciptemys oryziousBank SwallowThreatenedThreatenedThreatenedSS3Acipenser oxyrinchusAtlantic SturgeonThreatenedThreatenedS38,S3MCardellina canadensisCanada WarblerThreatenedThreatenedS38,S3MAnguilar oxyrincus opp.Canada WarblerThreatenedThreatenedS38,S3MAnguilar oxyrincus pop. 2boolinkThreatenedThreatenedS38,S3MAnguilar oxyrincus pop. 1Eake Utopia Smelt large-ThreatenedThreatenedS18,S1S2MHistrionicus pop. 1Peregrine SnellSpecial ConcernSpecial ConcernS18,S1S2MAlartic StrateShort-eared OwlThreatenedThreatenedS18,S1S2MAnguilar oxyrincus pop. 1Peregrine ScoreSpecial ConcernSpecial ConcernS18,S1S2MHistrionicus pop. 1Peregrine ScoreSpecial ConcernSpecial ConcernS18,S2MAnneusShort-eared OwlSpecial ConcernSpecial Con	A	Antrostomus vociferus	Eastern Whip-Poor-Will	Threatened	Threatened	Threatened	S2B,S2M	1 At Risk	57	12.1 ± 7.0	BB
Catharus bicknelli       Bicknellis Thrush       Threatened       Special Concern       Threatened       S2B,S2M         Giyptemys insculpta       Wood Turtle       Threatened       Threatened       Threatened       S2B,S2M         Chaetura pelagica       Chimmy Swift       Threatened       Threatened       Threatened       S2B,S2M         Chaetura pelagica       Chimmy Swift       Threatened       Threatened       Threatened       S2B,S3M         Cardellina canadensis       Canada Wather       Threatened       Threatened       Threatened       S3B,S3M         Acipenser oxyrinchus       Atlantic Sturgeon       Threatened       Threatened       Threatened       S3B,S3M         Acipenser oxyrinchus       Atlantic Sturgeon       Threatened       Threatened       S3B,S3M         Adipulla roxyrinchus       Atlantic Sturgeon       Threatened       Threatened       S3B,S3M         Anguilla roxyrinchus       Atlantic Sturgeon       Threatened       Threatened       S3B,S3M         Anguilla roxyrinchus       Atlantic Sturgeon       Threatened       Threatened       S3B,S3M         Anguilla roxyrinchus       Maerican Eel       Threatened       Threatened       S4B         Anguilla roxyrinchus       Goldon-winged Warbler       Threatened <td< td=""><td>A</td><td>Hirundo rustica</td><td>Barn Swallow</td><td>Threatened</td><td>Threatened</td><td>Threatened</td><td>S2B,S2M</td><td>3 Sensitive</td><td>811</td><td>2.8 ± 0.0</td><td>BB</td></td<>	A	Hirundo rustica	Barn Swallow	Threatened	Threatened	Threatened	S2B,S2M	3 Sensitive	811	2.8 ± 0.0	BB
Glyptemys insculpta       Wood Turtle       Threatened       Threatened       Threatened       Threatened       S2S38,S2SM         Cheatura pelagica       Chimney Swift       Threatened       Threatened       Threatened       S2S38,S2SM         Riparia inpair or princhus       Bank Swallow       Threatened       Threatened       Threatened       S2S38,S2SM         Acipensi or syntheth       Atlantic Sturgeon       Threatened       Threatened       S2S38,S3M         Acipensi or syntheth       Atlantic Sturgeon       Threatened       Threatened       S3B,S3M         Acipensity or zerivorus       Bobolink       Threatened       Threatened       S3B,S3M         Anguilla rostrata       Anerican Eel       Threatened       Threatened       S3B,S3M         Anguilla rostrata       American Eel       Threatened       Threatened       S3B,S3M         Vermivora chrysoptera       Goldon-winged Warbler       Threatened       Threatened       SNA	A	Catharus bicknelli	Bicknell's Thrush	Threatened	Special Concern	Threatened	S2B,S2M	1 At Risk	20	29 2 ± 7.0	BB
Chaetura pelagica         Chimney Swift         Threatened         Threatened         Threatened         Threatened         S2S3B,S2M           Riparia riparia         Bank Swallow         Threatened         Threatened         Threatened         S2S3B,S2S3M           Riparia riparia         Bank Swallow         Threatened         Threatened         Threatened         S3B,S3S           Acipenser oxyrinchus         Atlantic Sturgeon         Threatened         Threatened         S3B,S3M           Cariothonyx orzidonus         Bobolink         Threatened         Threatened         Threatened         S3B,S3M           Dolichonyx orzidonus         Bobolink         Threatened         Threatened         Threatened         S3B,S3M           Anguilla rostrata         American Eel         Threatened         Threatened         S3B,S3M           Vermivora chrysoptera         Golden-winged Warbler         Threatened         Threatened         S3B,S3M           Vermivora chrysoptera         Golden-winged Warbler         Threatened         Threatened         S3B,S3M           Vermivora chrysoptera         Golden-winged Warbler         Threatened         Threatened         SNA           Vermivora chrysoptera         Golden-winged Warbler         Threatened         Threatened         SNA <tr< td=""><td>A</td><td>Glyptemys insculpta</td><td>Wood Turtle</td><td>Threatened</td><td>Threatened</td><td>Threatened</td><td>S2S3</td><td>1 At Risk</td><td>59</td><td>9.9 ± 1.0</td><td>BB</td></tr<>	A	Glyptemys insculpta	Wood Turtle	Threatened	Threatened	Threatened	S2S3	1 At Risk	59	9.9 ± 1.0	BB
Riparia ripariaBank SwallowThreatenedThreatenedS2S3B,S2S3MAcipenser oxyrinchusAtlantic SturgeonThreatenedThreatenedS3Acipenser oxyrinchusAtlantic SturgeonThreatenedThreatenedS3Dolichnya canadensisCanada WarblerThreatenedThreatenedS3Dolichnya canada WarblerThreatenedThreatenedS3S3Dolichnya canada WarblerThreatenedThreatenedS3S3Dolichnya canada WarblerThreatenedThreatenedS3S3Angulia rostrariaAmerican EelThreatenedThreatenedS3S3Anguila rostrariaAmerican EelThreatenedThreatenedS3S3Anguila rostrariaAmerican EelThreatenedThreatenedS3S3Anguila rostrariaAmerican EelThreatenedThreatenedS3S3Vermivora chrysopteraGolden-winged WarblerThreatenedThreatenedS3S3Vermivora chrysopteraGolden-winged WarblerThreatenedThreatenedSNSNOsmerus mordax pop. 2bodied pop.ThreatenedThreatenedS1S1S1S1S1S1S1S1S1S1S1S2S3 </td <td>A</td> <td>Chaetura pelagica</td> <td>Chimney Swift</td> <td>Threatened</td> <td>Threatened</td> <td>Threatened</td> <td>S2S3B,S2M</td> <td>1 At Risk</td> <td>168</td> <td>3.8 ± 7.0</td> <td>BB</td>	A	Chaetura pelagica	Chimney Swift	Threatened	Threatened	Threatened	S2S3B,S2M	1 At Risk	168	3.8 ± 7.0	BB
Acipenser oxyrinchus       Atlantic Sturgeon       Threatened       Threatened       S3       4         Cardellina canadensis       Canada Warbler       Threatened       Threatened       S3,S3M       1         Doilchony.or       Solutishina       Canada Warbler       Threatened       Threatened       S3,S3M       3         Anguilla rostraris       Canada Warbler       Threatened       Threatened       S3,S3M       3         Anguilla rostraris       Bobolink       Threatened       Threatened       S3,S3M       3         Anguilla rostraris       Golden-winged Warbler       Threatened       Threatened       S3,S3M       3         Anguilla rostraris       Golden-winged Warbler       Threatened       Threatened       S3,S3M       3         Vermivora chrysoptera       Golden-winged Warbler       Threatened       Threatened       S1,S3M       3         Osmerus mordax pop. 2       bodied pop.       Lake Utopia Smelt large-       Threatened       Threatened       S1,S3M       3         Histrionicus histrionicus pop. 1       Partequin Duck - Eastern       Special Concern       Special Concern       S18,S1S2N,S2M       1         1       Falco peregrinus pop. 1       Peregrinte Falcon -       Special Concern       Special Concern <t< td=""><td>A</td><td>Riparia riparia</td><td>Bank Swallow</td><td>Threatened</td><td>Threatened</td><td></td><td>S2S3B,S2S3M</td><td>3 Sensitive</td><td>255</td><td>3.8 ± 7.0</td><td>BB</td></t<>	A	Riparia riparia	Bank Swallow	Threatened	Threatened		S2S3B,S2S3M	3 Sensitive	255	3.8 ± 7.0	BB
Cardellina canadensis       Canada Warbler       Threatened       Threatened       Threatened       Threatened       Threatened       SS,S3M       1         Dolichonyx oryzivorus       Bobolink       Threatened       Threatened       Threatened       SS,S3M       3         Anguilla rostrata       American Ele       Threatened       Threatened       Threatened       SS,S3M       3         Anguilla rostrata       American Ele       Threatened       Threatened       SA       4         Anguilla rostrata       American Ele       Threatened       Threatened       SA       4         Vermivora chysoptera       Golden-winged Warbler       Threatened       Threatened       SA       4         Vermivora chysoptera       Golden-winged Warbler       Threatened       Threatened       SA       4         Osmerus mordax pop. 2       bodied pop.       Threatened       Threatened       Threatened       SNA       8         Histrionicus histrionicus pop.       Harlequin Duck - Eastern       Special Concern       Special Concern       Sna       1         1       Peregrinus pop. 1       anatum/tundrius       Special Concern       Special Concern       Special Concern       StB,S3M       1         Asio flammeus       Short-eared	A	Acipenser oxyrinchus	Atlantic Sturgeon	Threatened		Threatened	S3	4 Secure	-	75 3 ± 1.0	BB
Dolichonyx oryzivorus       Bobolink       Threatened       Threatened       Threatened       Threatened       S38,S3M       3         Anguilla rostrata       American Eel       Threatened       Threatened       S14       4         Anguilla rostrata       American Eel       Threatened       Threatened       S14       4         Vermivora chrysoptera       Golden-winged Warbler       Threatened       Threatened       S18,S13M       8         Osmerus mordax pop. 2       bodied pop.       Lake Utopia Smelt large-       Threatened       Threatened       S18,S1S2N,S2M       1         Histrionicus histrionicus pop.       Harlequin Duck - Eastern       Special Concern       Special Concern       Endangered       S1B,S1S2N,S2M       1         1       Peregrine Falcon -       Special Concern       Special Concern       Endangered       S1B,S1S2N,S2M       1         1       Peregrine Falcon -       Special Concern       Special Concern       Snecial Concern       S1B,S1S2M       1         1       anatum/tundrius       Special Concern       Special Concern       Special Concern       S2B,S2M       3         2       Bucephala islandica (Eastern       Bucrowind Special Concern       Special Concern       Special Concern       Special Concern       S2B,S	A	Cardellina canadensis	Canada Warbler	Threatened	Threatened	Threatened	S3B,S3M	1 At Risk	500	$2.4 \pm 0.0$	BB
Anguilia rostrata       American Eel       Threatened       Threatened       S4       4         Vermivora chrysoptera       Golden-winged Warbler       Threatened       Threatened       SNA       8         Vermivora chrysoptera       Golden-winged Warbler       Threatened       Threatened       SNA       8         Osmerus mordax pop. 2       Lake Utopia Smelt large-       Threatened       Threatened       SNA       8         Histrionicus histrionicus pop.       Harlequin Duck - Eastern       Special Concern       Special Concern       Endangered       S1B,S1S2N,S2M       1         1       Peregrine Falcon -       Special Concern       Special Concern       Special Concern       Special Concern       S1B,S1S2M,S2M       1         Asio flammeus       Short-earted Owl       Special Concern       Special Concern       Special Concern       Special Concern       S2B,S2M       3         Bucephala islandica (Eastern       Barrow's Goldeneye -       Special Concern       Special Concern       Special Concern       S2B,S2M       3         Duo1       Fastern non       Special Concern       Special Concern       Special Concern       Special Concern       S2B,S2M       3	A	Dolichonyx oryzivorus	Bobolink	Threatened	Threatened	Threatened	S3B,S3M	3 Sensitive	307	$1.9 \pm 0.0$	NB
Vermivora chrysoptera         Golden-winged Warbler         Threatened         Threatened         SNA         8           Osmerus mordax pop. 2         Lake Utopia Smelt large-         Threatened         Threatened         SNA         8           Osmerus mordax pop. 2         Lake Utopia Smelt large-         Threatened         Threatened         Threatened         SNA         8           Histrionicus histrionicus pop.         Harlequin Duck - Eastern         Special Concern         Special Concern         Snatered         318,S1S2N,S2M         1           f         Peregrine Falcon -         Special Concern         Special Concern         Endangered         S18,S1S2N,S2M         1           Asio flammeus         Short-eared Owl         Special Concern         Special Concern         Special Concern         Special Concern         S28,S2M         3           Bucephala islandica (Eastern         Barrow's Goldeneye -         Special Concern         Special Concern         Special Concern         S28,S2M         3           Duot         Eastern mon         Eastern mon         Special Concern         Special Concern         Special Concern         Special Concern         S28,S2M         3	A	Anguilla rostrata	American Eel	Threatened		Threatened	S4	4 Secure	33	7.0 ± 1.0	BB
Osmerus mordax pop. 2       Lake Utopia Smelt large- bodied pop.       Threatened       Threatened         Histrionicus histrionicus pop.       Harlequin Duck - Eastern pop.       Special Concern       Special Concern       S1B,S1S2N,S2M         falco peregrinus pop.       Peregrine Falcon - anatum/fundrius       Special Concern       Special Concern       S1B,S1S2N,S2M         Asio flammeus       Short-aared Owl       Special Concern       Special Concern       S2B,S3M         Bucephala islandica (Eastern bon conc       Barrow's Goldeneye - Barrow's Goldeneye - Stand Concern       Special Concern       Special Concern       S2B,S2M	۷	Vermivora chrysoptera	Golden-winged Warbler	Threatened	Threatened		SNA	8 Accidental	-	70 2 ± 1.0	NB
Histrionicus histrionicus pop.       Harlequin Duck - Eastern       Special Concern       Special Concern       Endangered       S1B,S1S2N,S2M         1       Peregrine Falcon -       Special Concern       Special Concern       S1B,S1S2N,S2M         Falco peregrinus pop. 1       Peregrine Falcon -       Special Concern       Special Concern       S1B,S3M         Asio flammeus       Short-eared Owl       Special Concern       Special Concern       S2B,S2M         Bucephala islandica (Eastern       Barrows Goldeneye -       Special Concern       S2B,S2N         non 1       Eastern non       Special Concern       Special Concern       S2B,S2N	A	Osmerus mordax pop. 2	Lake Utopia Smelt large- bodied pop.	Threatened		Threatened			2	26 5 ± 1.0	NB
Felco peregrinus pop. 1 Peregrine Falcon - Special Concern Special Concern Endangered S1B,S3M <i>Asio flammeus</i> Short-aared Owl Special Concern Special Concern S2B,S2M <i>Bucephala islandica (Eastern</i> barrow's Goldeneye - Special Concern Special Concern S2M,S2N <i>Doc 1</i>	A	Histrionicus histrionicus pop. 1	Harlequin Duck - Eastern	Special Concern	Special Concern	Endangered	S1B,S1S2N,S2M	1 At Risk	199	34 0 ± 12.0	BB
Asio flammeus Short-eared Courte Special Concern Special Concern S2B,S2M Bucephala islandica (Eastern Barrow's Goldeneye - Special Concern Special Concern S2M,S2N Dool	A	Falco peregrinus pop. 1	Peregrine Falcon - anatum/tundrius	Special Concern	Special Concern	Endangered	S1B,S3M	1 At Risk	532	4.3 ± 0.0	NB
Bucephala islandica (Eastern Barrow's Goldeneye - Special Concern Special Concern S2M,S2N	A	Asio flammeus	Short-eared Owl	Special Concern	Special Concern	Special Concern	S2B,S2M	3 Sensitive	17	54.6 ± 7.0	NB
	A	Bucephala islandica (Eastern pop.)	Barrow's Goldeneye - Eastern pop.	Special Concern	Special Concern	Special Concern	S2M,S2N	3 Sensitive	51	8.7 ± 0.0	NB

22
F
0
$\infty$
ge
ä
Ъ.

2
2
of
6
ee ee
Pa
_

Rissa tridactyla Blac Rissa tridactyla Blair Calidris bairdii Bair Cistothorus palustris Man Mimus polygiottos Nori Toxostoma runtum	House Wren	DAKA	гоу сеуа го	S1S2B S1S2M	5 Undetermined	25	99+70	NB
	Black-leaged Kit iwake			S1S2B.S4N.S5M	4 Secure	49	$248 \pm 7.0$	n ag
	Baird's Sandpiper			S1S2M	3 Sensitive	102	37.4 ± 1.0	NB
	Marsh Wren			S2B,S2M	3 Sensitive	63	$63.6 \pm 0.0$	NB
	Northern Mockingbird			S2B,S2M	3 Sensitive	110	3.8 ± 7.0	NB
	Brown Thrasher			S2B,S2M	3 Sensitive	26	$12.1 \pm 7.0$	BB I
	Vesper Sparrow			S2B,S2M	2 May Be At Risk	45	12 0 ± 1.0	BN 1
Gad	Gadwall			SZB,S3M S2D S2N S2M	4 Secure	8 6	709±3.0	
Laz				S2B S4S5N S4S5	4 Occure	0	0.U I 0 I Z	
Pinicola enucleator Pine	Pine Grosbeak			M	3 Sensitive	17	3.8 ± 7.0	
Soli	Solitary Sandpiper			S2B,S5M	4 Secure	251	$10 \ 3 \pm 0.0$	NB
	Snow Goose			S2M	4 Secure	9	56 3 ± 0.0	NB
	Great Cormorant			S2N,S2M	4 Secure	300	$17.1 \pm 0.0$	NB
ilis	King Eider			S2N,S2M	4 Secure	55	$12\ 0 \pm 0.0$	NB
Larus hyperboreus Glau	Glaucous Gull			S2N,S2M	4 Secure	155	$8.6 \pm 0.0$	82 a
	Long-eared UW			2223	5 Undetermined	19	Z8./ ± /.0	
Picoides dorsalis	American Inree-toed			S2S3	3 Sensitive	10	30 2 ± 7.0	NB
	Mudupeckel Atlantic Salmon			C7C3	2 May Ro At Rick	36	20+10	an
Samo Salar Shatula clynaata Nor	Northern Shoveler			COC3R COC3M	A Sadira	0 7 7	10 0 + 3 0	
U	Great Created Elvicatcher			02000,0200M	4 Jecure 3 Sancitiva	3 <del>[</del>	28+70	
honota	Olear Olescou Liyoarollei Oliff Swallow			S253R S253M	2 Sancitive	335	2.0 ± 7.0	
	American Golden-Plover			S2S3M	3 Sensitive	262	10 6 + 0 0	
SIL				S2S3N SLIM	3 Sensitive	36	55.3+22.0	n n N N
	Black Guillemot			S3	4 Secure	211	31+160	n an
, D	Red Crossbill			S3	4 Secure	06	3.8 ± 7.0	NB
Pine	Pine Siskin			S3	4 Secure	120	3.8 ± 7.0	NB
m	Round Whitefish			S3	4 Secure	2	48 8 ± 10.0	NB
lsh	_ake Trout			S3	3 Sensitive	9	$3.8 \pm 0.0$	NB
is	Mari ime Shrew			S3	4 Secure	-	89.6 ± 1.0	NB
IS SI	Big Brown Bat			S3	3 Sensitive	37	$10.2 \pm 1.0$	NB
	Turkey Vulture			S3B,S3M	4 Secure	197	$0.9 \pm 5.0$	BB
	Virginia Rail			S3B,S3M	3 Sensitive	76	$7.1 \pm 0.0$	BR 2
s	Killdeer			S3B,S3M	3 Sensitive	623	$3.8 \pm 7.0$	
	Willet Diodr billod Cuckoo			03B,03M		041	10 9 ± 7 0	
uccyzus eryunopunannus blau Virao ailvus	Diack-Dilled CuckOO Marhling Mireo				4 Secure	00 85	0.0 ± 7.0	
Piranda Olivaçea Sca	Scarlet Tanager			S3B S3M	4 Secure	161	$10.7 \pm 7.0$	n m Z
a	Indiao Buntina			S3B,S3M	4 Secure	86	3.8 ± 7.0	BR
	Brown-headed Cowbird			S3B,S3M	2 May Be At Risk	145	3.8 ± 7.0	NB
Icterus galbula Balt	Baltimore Oriole			S3B,S3M	4 Secure	81	3.8 ± 7.0	NB
ima	Common Eider			S3B,S4M,S3N	4 Secure	1871	3.1 ± 16.0	NB
Setophaga tigrina Cap	Cape May Warbler			S3B,S4S5M	4 Secure	95	3.8 ± 7.0	NB
	Northern Pintail			S3B,S5M	3 Sensitive	19	44 3 ± 2.0	NB
	Red-breasted Merganser			S3B,S5M,S4S5N	4 Secure	359	3.1 ± 16.0	NB
	Ruddy Lurnstone			S3M	4 Secure	10/	8.7 ± 0.0	NB NB
"	Red Phalarope			S3M		121	$18.0 \pm 0.0$	BR 2
a	Black Scoter			53M,515ZN	3 Sensitive	1/4	3.1 ± 16.0	
la	Burrienead			0.01M,02N		6/0L	0.9 ± 8.0	
Calidris mantima Listo formulo This	Furple Sanapiper			OGINI,OGN CONI COM	4 Secure E Ladotorminod	1.07	0.0 ± 0 ZC	
	ck-billed Murre			001N,001N		10		
	Southern Bog Lemming			0004 00040 000404	4 Secure	7	003±1.0	
I yrainius tyrannus Eas Actitis macularius Sno	Castelli Niligbild Snotted Sandniner			COCAD, COCAIN		737	0.0 I /.U	
-	Mileon's Sning			COCH CEM		353	2 2 4 7 0	
	Ping-billed Gull			COCHE CEM	4 Secure		0.0 + 0.7	

of 22
10
Page

Taxonomic Group	Scientific Name	Common Name	COSEWIC	SARA	Prov Legal Prot	Prov Rarity Rank	Prov GS Rank	# recs	Distance (km)	Prov
۷.	Setophaga striata	Blackpoll Warbler				S3S4B,S5M	4 Secure	68	$15.9 \pm 7.0$	S R
A	Pluvialis squatarola	Black-bellied Plover				S3S4M	4 Secure	822	8.7 ± 0.0	NB NB
A	Limosa haemastica	Hudsonian Godwit				S3S4M	4 Secure	92	$36.7 \pm 1.0$	NB
A	Calidris pusilla	Semipalmated Sandpiper				S3S4M	4 Secure	2013	8.7 ± 0.0	NB
۷	Calidris melanotos	Pectoral Sandpiper				S3S4M	4 Secure	307	27 2 ± 2.0	NB
A	Calidris alba	Sanderling				S3S4M,S1N	3 Sensitive	809	$10.1 \pm 0.0$	BB
A	Morus bassanus	Northern Gannet				SHB,S5M	4 Secure	834	8.7 ± 0.0	NB
A	Lanius ludovicianus	Loggerhead Shrike				SXB,SXM	1 At Risk	-	$61 3 \pm 1.0$	BB
	Acer saccharinum / Onoclea	Silver Maple / Sensitive Fern								NB
U	sensibilis - Lysimachia	<ul> <li>Swamp Yellow Loosestrife</li> </ul>				S3		-	$725 \pm 0.0$	
	terrestris Forest	Forest								
_	Gomphus ventricosus	Skillet Clubtail	Endangered		Endangered	S1S2	2 May Be At Risk	39	93.7 ± 1.0	NB
_	Danaus plexippus	Monarch	Endangered	Special Concern	Special Concern	S3B,S3M	3 Sensitive	85	$10.1 \pm 0.0$	NB
_	Ophiogomphus howei	Pygmy Snaketail	Special Concern	Special Concern	Special Concern	S2	2 May Be At Risk	17	$23 8 \pm 0.0$	NB
_	Alasmidonta varicosa	Brook Floater	Special Concern		Special Concern	S2	3 Sensitive	-	$565 \pm 0.0$	NB
_	Lampsilis cariosa	Yellow Lampmussel	Special Concern	Special Concern	Special Concern	S2	3 Sensitive	54	$725 \pm 0.0$	NB
_	Bombus terricola	Yellow-banded Bumblebee	Special Concern			S3?	3 Sensitive	12	$7.4 \pm 0.0$	NB
_	Coccinella transversoguttata	Transition   odi Dootlo	Cuccool Concord			Ha		c	75 0 + 0 0	NB
_	richardsoni	I ransverse Lady beelle	special Concern			EO	∠ May be At Risk	N	0.0 ± 8 0/	
_	Appalachina sayana	Spike-lip Crater	Not At Risk			S3?		-	$90.2 \pm 1.0$	NB
	Haematopota rara	Shv Clea					5 Undetermined	<del>.</del>	$93 8 \pm 1.0$	NB
	Lycaena dorcas	Dorcas Copper					2 Mav Be At Risk	ŝ	$35.5 \pm 0.0$	RB
	Erora laeta	Early Hairstreak				S1	2 Mav Be At Risk	0	64.1 ± 7.0	BR
	Somatochlora sententrionalis	Musked Emerald					2 May Re At Risk	• -	82 1 + 1 0	RN
	Arizomatus functor						E Indotorminod	- ი		
	Politoc orizonaci							<del>،</del> ۵	29.1 ± 0.0	
							o Undetermined	- (	90./ ± 0.0	
	Plebejus saepiolus	Greenish Blue					4 Secure	ო	$31.1 \pm 0.0$	NB
	Ophiogomphus colubrinus	Boreal Snaketail				S1S2	2 May Be At Risk	34	$15.7 \pm 0.0$	NB
_	Brachyleptura circumdata	a Longhorned Beetle				S2		ო	$99 8 \pm 0.0$	NB
_	Satyrium calanus falacer	Banded Hairstreak				S2		15	93.6 ± 1.0	NB
_	Strymon melinus	Grey Hairstreak				S2	4 Secure	ო	63 2 ± 1.0	BB
_	Aeshna clepsydra	Mottled Darner				S2	3 Sensitive	12	$68 9 \pm 0.0$	NB
_	Somatochlora tenebrosa	Clamp-Tipped Emerald				S2	5 Undetermined	ъ	20 2 ± 1.0	NB
_	Ladona exusta	White Corporal				S2	5 Undetermined	6	3.4 ± 1.0	NB
_	Hetaerina americana	American Rubyspot				S2	3 Sensitive	14	$565 \pm 0.0$	NB
_	Coenagrion interrogatum	Subarctic Bluet				S2	3 Sensitive	-	$915 \pm 0.0$	NB
_	Ischnura posita	Fragile Forktail				S2		8	21.4 ± 1.0	NB
_	Callophrys henrici	Henry's Elfin				S2S3		12	78 8 ± 0.0	NB
	Celithemis martha	Martha's Pennant				S2S3	5 Undetermined	ო	$705 \pm 0.0$	NB
	Lepturopsis biforis	a Longhorned Beetle				S3		<del>,</del> -	87 0 ± 1.0	NB
	Elaphrus americanus	a Ground Beetle				S3	4 Secure	<del>,</del>	$100.0 \pm 0.0$	S NB
	Desmocerus palliatus	Elderberry Borer				S3		4	87 0 ± 1.0	NB
	Agonum excavatum	a Ground Beetle				S3		<del>.</del> -	$100.0 \pm 0.0$	NB
_	Clivina americana	a Ground Beetle				S3	4 Secure	-	$100.0 \pm 0.0$	NB
_	Paratachys scitulus	a Ground Beetle				S3	5 Undetermined	-	$100.0 \pm 0.0$	NB
_	Coccinella hieroglyphica	a Ladvbird Bee le				S3	4 Secure	Ţ	87 0 ± 1.0	NB
	Kirbyi									!
	Hippodamia parenthesis	Parenthesis Lady Beetle				S3	4 Secure	~ 5	87 0 ± 1.0	S B
	Stenocorus vittigera	a Longhorned Beetle				ES S		- 1	$100.0 \pm 0.0$	n n
	Gnathacmaeops pratensis	a Longhorned Beetle				S 23		<del>،</del> ۵	8/ 0 ± 1.0	
	Pogonocnerus mixtus	a Longnorned Beetle				ŝ			8/ U ± 1.0	
	Badister neopulchellus Seperato Interalis	a Ground Beetle				<u>5</u>	4 secure	- c	$100.0 \pm 0.0$	
	Japerua laterails Hesperia sassarris	a cuignonneu beene Indian Skinner				5 5	A Sacura	vα	76.2 ± 7.0	
	Funhves himacula	Two-spotted Skinner				3 6	4 Secure	o €	19 2 + 1 0	
	Lyraena hyllus	Ronze Conner				8.6	3 Sancitiva	2 ແ	326+00	
	Satvrium acadica	Acadian Hairstreak				8.5	4 Secure	<u>ب</u>	20.0 + 0.0	n n N
-	0402-1411					20	) 500) t	2	200	į

52
of
Π
Page

Group	Scientific Name	Common Name	COSEWIC	SARA	Prov Legal Prot	Prov Rarity Rank	Prov GS Rank	# recs	Distance (km)	Prov
	Callophrys polios	Hoary Elfin				S3	4 Secure	o	$53.6 \pm 7.0$	NB
_	Plebejus idas empetri	Crowberry Blue				S3	4 Secure	14	39 0 ± 7.0	NB
	Speyeria aphrodite	Aphrodite Fritillary				S3	4 Secure	23	$33.6 \pm 0.0$	NB
_	Boloria bellona	Meadow Fritillary				S3	4 Secure	35	$335 \pm 1.0$	NB
_	Polygonia satyrus	Satyr Comma				S3	4 Secure	6	30 9 ± 10.0	NB
_	Polygonia gracilis	Hoary Comma				S3	4 Secure	4	53.6 ± 7.0	NB
_	Nymphalis I-album	Compton Tortoiseshell				S3	4 Secure	17	$595 \pm 5.0$	NB
_	Gomphus vastus	Cobra Clubtail				S3	3 Sensitive	41	$87\ 0 \pm 0.0$	NB
_	Gomphus abbreviatus	Spine-crowned Clubtail				S3	4 Secure	33	30 0 ± 1.0	NB
_	Gomphaeschna furcillata	Harlequin Darner				S3	5 Undetermined	10	$20 2 \pm 1.0$	NB
_	Dorocordulia lepida	Petite Emerald				S3	4 Secure	20	$18\ 0 \pm 0.0$	NB
_	Somatochlora cinqulata	Lake Emerald				S3	4 Secure	11	8.5 ± 1.0	NB
_	Somatochlora forcipata	Forcipate Emerald				S3	4 Secure	19	$3.4 \pm 1.0$	NB
	Williamsonia fletcheri	Ebony Bodhaunter				S3	4 Secure	13	$20.9 \pm 1.0$	NB
	Lestes eurinus	Amber-Winged Spreadwing				88	4 Secure	2 00	41 1 + 0 0	E BN
	Lestes viailax	Swamp Spreadwing				SS		37	12 0 + 1 0	NB
	Enallarma reminatum	Skimming Bluet				S.3		; α	211+10	a R
	Enallarma signatum					8 %		÷ 4	21 1 + 1 0	n n
	Ctulinity sculder					000		2 4	220400	
	Alocaidonto unduloto	Trionalo Eloctor				3 5		+ 4	22 3 ± 0.0	
	l entodes ochraces	Tidowotor Muckot				3 5		200	77 5 4 1 0	
	Christiurs forres	Plack Striate				3 5		<u></u> -		
	Otriatura rerica Nocholiv alholohric					3 5				
	Perintin coloc	VVIIItelip Soltmorab Undraho				80		- 6		
	Doutolo humonoo						Contraction of the	ŝ		
	Pantala nymenaea	Spot-Winged Glider				00D,00M	4 Secure	0 4	12 3 H - U	
	Satyrium ilparops strigosum	Striped Hairstreak				0004	4 Secure	0 r	1/ 8 ± / .U	
_	Cupido corrignitas	Eastern Talleo Blue				0000	4 Secure		0.U ± I.CC	
z	Erioderrita pediceriatum (Atlantic non )	boreal Feit Licrieri - Auaritic non	Endangered	Endangered	Endangered	SH	1 At Risk	-	32 8 ± 1.0	
z	Decelia plumbea	Blue Felt Lichen	Special Concern	Snecial Concern	Special Concern	S.	2 May Re At Risk	~	33 4 + 5 0	NB
zz	Pseudevernia cladonia	Ghost Antler Lichen	Not At Risk			S2S3	5 Undetermined	17	$24.5 \pm 5.0$	n an
z	Brvum muehlenbeckii	Muehlenbeck's Bryum Moss				S1	2 Mav Be At Risk	:	78 8 ± 1.0	NB
z	Sphagnum macrophyllum	Sphannim					2 Mav Be At Risk	. ~	617+00	RN BN
zz	Coscinodon cribrosus	Sieve-Toothed Moss				S1	2 May Be At Risk	1 -	$84.0 \pm 0.0$	n en z
z	Pelticera collina	Tree Pelt Lichen					2 May Be At Risk	· <del>.</del> -	55 9 + 10.0	RB
z	Callieraon trifarium	Three-ranked Moss				S12	2 May Be At Risk		$73.9 \pm 0.0$	R B
z	Dichelvma falcatum	a Moss				S1?	2 May Be At Risk	5	72.4 ± 1.0	NB
z	Dicranum bonieanii	Boniean's Broom Moss				S12	2 May Be At Risk	- <del>ر</del>	$96.6 \pm 1.0$	NB
z	Eurhvnchium hians	Light Beaked Moss				S12	2 May Be At Risk	~	$98.3 \pm 1.0$	NB
z	Plagiothecium latebricola	Alder Silk Moss				S1?	2 May Be At Risk	~	80 8 ± 0.0	NB
z	Racomitrium ericoides	a Moss				S1?	2 May Be At Risk	-	$585 \pm 3.0$	NB
z	Splachnum pennsylvanicum	Southern Dung Moss				S1?	2 May Be At Risk	-	$81.7 \pm 0.0$	NB
z	Platylomella lescurii	a Moss				S1?	5 Undetermined	-	15 2 ± 1.0	NB
z	Jungermannia obovata	Egg Flapwort				S1S2	6 Not Assessed	-	$91 8 \pm 0.0$	NB
z	Pallavicinia lyellii	Lyell's Ribbonwort				S1S2	6 Not Assessed	-	$975 \pm 1.0$	NB
z:	Reboulia hemisphaerica	Purple-margined Liverwort				S1S2	6 Not Assessed	<del>~</del> (	2.1 ± 1.0	BN 1
zz	Bracnythecium acuminatum	Acuminate Ragged Moss				S1S2	5 Undetermined	N 7	$98.3 \pm 10.0$	n d Z
zz	Bryum sainum Communitium rodioolo	a Moss Lowe stalling Fine Wet Mone				2010	Z May be At RISK		48.0 ± 1.0	
2 2	Campynum raucae Ditrichum pallidum	Data Combain Moss				2010	2 May Be At Pick		30 3 1 1.0 78 1 4 1 0	
zz	Eiscidans ta vifolius	Vaw-lagved Docket Moss				2102	2 May Be At Pick		01 0 + 0 0	
zz	Sobactis taxiolius Sobactum platvobvillum	Flat-leaved Flocker Moss				S1S2	5 I Indatarminad	- 0	314+00	
z	Tomentvpnum falcifolium	Sickle-leaved Golden Moss				S1S2	2 Mav Be At Risk	1 -	1 +1	n en
Z	Pseudotaxiphyllum	o Moce				C1C7	2 May Be At Dick	ç	186410	NB
Z	distichaceum	a MUSS				7010	2 IVIAY DE AL NISK	V	н	
z	Cephaloziella elachista	Spurred Threadwort				S1S3	6 Not Assessed	<del>.</del> .	73 9 ± 5.0	8 u
z	Porella pinnata	Pinnate Scalewort				0100	6 Not Assessed	-	+I m	ΩN N

53	
of	
12	
Page	
_	

aroup	SCIETUTIC NALLE							
`	Amphidium mougeotii	a Moss		S2	3 Sensitive	~	$3.0 \pm 8.0$	NB
•	Anomodon viticulosus	a Moss		S2	2 May Be At Risk	-	83 5 ± 1.0	RB
5	Cynodontium strumiferum	Strumose Dogtooth Moss		S2	3 Sensitive	-	$3.0 \pm 8.0$	BB
*	Anomodon tristis	a Moss		S2	2 May Be At Risk	-	$54.4 \pm 1.0$	BN
4	Hvpnum pratense	Meadow Plait Moss		S2	3 Sensitive	-	$77 3 \pm 0.0$	NB
~	Meesia triauetra	Three-ranked Cold Moss		S2	2 Mav Be At Risk	~	$89.9 \pm 0.0$	NB
4	Physcomitrium immersum	a Moss		S2	3 Sensitive	LC.	98.3+1.0	ЯN
	Sohadnum centrale	Central Peat Moss		S	3 Sensitive	÷	30.0+0.0	Z
	Subachum lindhardii	Lindhard's Deat Mose		50	3 Sancitiva	· ư	48 6 + 1 O	
	Tetranlodon mulcides	Entire Lowed Nitroace Mee		100	2 Concitivo	) (	10.6 + 5.0	: 2
				25		<del>،</del> د		2 2
- •	l ortula mucronifolia	INUCTONATE SCREW MOSS		22	3 Sensitive	- •	83.4 ± U.U	Z .
_	Ulota phyllantha	a Moss		2.5	3 Sensitive	-	48.6 ± 1.0	Z
•	Anomobryum filiforme	a moss		S2	5 Undetermined	-	98 3 ± 1.0	z
4	Fuscopannaria leucosticta	Rimmed Shingles Lichen		S2	2 May Be At Risk	68	$30.0 \pm 0.0$	z
-	Nephroma laevidatum	Mustard Kidney Lichen		S2	2 May Be At Risk	<del>.</del>	559+100	Z
4	Brachvthacium dicastrum			<pre>C00</pre>	3 Sancitiva	• <del>•</del>	08 3 + 1 0	Z
					E Indotorminod	- c	56 0 + 1 O	: 2
				1 20		N 4		< 4
7	<i>ыспенута саршасеит</i>	Hairlike Dicnelyma Noss		576		_	/U 5 ± 4.U	Z
7	Dicranum spurium	Spurred Broom Moss		S2?	3 Sensitive	7	$7.8 \pm 0.0$	z
-,	Schistostega pennata	Luminous Moss		S2?	3 Sensitive	-	98 3 ± 1.0	2
	Sphagnum angermanicum	a Peatmoss		S27	3 Sensitive	2	$482 \pm 1.0$	2
4	Buxbaumia anhvlla	Brown Shield Moss		S2S3		~	30+80	z
•				0010		1		2
5	Calliergonella cuspidata			S2S3	3 Sensitive	4	$215 \pm 10.0$	Z
·		IVIUSS						4
				0070			0.1 ± 7 00	
7	Didymodon rigidulus	Rigid Screw Moss		S2S3	3 Sensitive	-	$74.7 \pm 8.0$	Z
5	Orthotrichum speciosum	Showy Bristle Moss		S2S3	5 Undetermined	ო	$162 \pm 2.0$	z
-	Racomitrium fasciculare	a Moss		S2S3	3 Sensitive	-	$7.4 \pm 0.0$	z
.,	Scorpidium scorpioides	Hooked Scorpion Moss		S2S3	3 Sensitive	4	$73.9 \pm 0.0$	NB
	Sobacoum subfulvium	a Deatmose		C7C3	2 May Be At Rick		31 2 + 0 0	Z
		Imbrinde Van Indiad Man		0200	2 Poincitius	•		2
- 1				0200		- 0	40.0 H 1.0	22
	zygoaon vinaissimus	a Moss		5253	Z May be At Risk	N	9.5 ± 5.0	Z
.,	Schistidium agassizii	EIT Bloom Moss		S2S3		N	9.5 ± 5.0	Z
2	Cynodontium tenellum	Delicate Dogtooth Moss		S3	3 Sensitive	-	$48.6 \pm 1.0$	z
-	Hypnum curvifolium	Curved-leaved Plait Moss		S3	3 Sensitive	-	$9.5 \pm 5.0$	2
	Schistidium maritimum	a Moss		S3	4 Secure	~	$48.6 \pm 1.0$	2
	Autacomnium androgvnum	Little Groove Mose		537			95+50	. 2
					F Indotorminod	1 C		2 2
		Lea Loi kiel Moss		300	o ninelei lilli laianin c	N	0.4 H C NO	<u> </u>
-	Khytidiadelphus loreus	Lanky Moss		S3?	2 May Be At Risk	-	$70.0 \pm 10.0$	Z
-,	Sphagnum lescurii	a Peatmoss		S3?	5 Undetermined	7	29.4 ± 1.0	z
	Deskide converse	Lesser Bird's-claw Beard		5254	1 S	•	001272	2
7	balbula collyoluta	Moss		0004	4 Secure	_	14.1 I 0.0	
4	Brachythecium velutinum	Velvet Ranned Moss		S3S4	4 Secure	c.	86+00	z
	Dicranella cenviculata	a Mose		6367			116+60	Z
						- T		2 2
7	Dicranum majus	Greater Broom Moss		0000	4 Secure	4	U.CI ± 8 I.I	Z
-	Fissidens bryoides	Lesser Pocket Moss		S3S4	4 Secure	<del>.</del>	$732 \pm 4.0$	z
-	Heterocladium dimorphum	Dimorphous Tangle Moss		S3S4	4 Secure	-	$16\ 2\pm 2.0$	z
1	Isoptervaiopsis muelleriana	a Moss		S3S4	4 Secure	9	$8.6 \pm 0.0$	Z
~	Mvurella iulacea	Small Mouse-tail Moss		S3S4	4 Secure	÷	30+80	Z
4	Physcomitrium pyriforme	Pear-shaped Urn Moss		S3S4	3 Sensitive	c.	0 0 + 2 26	Z
	Podonatum dentatum	Mountain Hair Moss		2354		, <del>.</del>	48 6 + 1 O	Z
	Cohadain domaian Cohadaim forraidan						0.1 + 9.00	2 2
, .	Opriagram torregaram Deboarum oriotiaii	a r caunoss Ametic's Doot Moon				t <del>,</del>	0.1 + 0.62	2 2
	spriagrum austimi			0004	4 Secure		0.1 ± 1.1	Z
	Sphagnum contortum	Twisted Peat Moss		S3S4	4 Secure	<del>, -</del> 1	$91 8 \pm 0.0$	Z
	Tetraphis geniculata	Geniculate Four-tooth Moss		S3S4	4 Secure	4	$48.2 \pm 0.0$	BR
•	Totania dan ananintatina	Toothed-leaved Nitrogen		1000				~

f 22
30
e 1
Pag

Tomentvonum nitens	Golden Fuzzv Fen Moss				S3S4	4 Secure		$90.9 \pm 3.0$	NB
Trichostomum tenuirostre	Acid-Soil Moss				S3S4	4 Secure	5	8.6 ± 0.0	BR
Limprichtia revolvens	a Moss				S3S4	4 Secure	7	$91.9 \pm 0.0$	8 Z Z
Protopannaria pezizoides	Brown-gray Moss-shingle Lichen				S3S4	4 Secure	-	24 9 ± 0.0	NB
Pseudocyphellaria perpetua	Gilded Specklebelly Lichen				S3S4	3 Sensitive	~	22.1±0.0	NB
Pannaria conoplea	Mealy-rimmed Shingle				S3S4	3 Sensitive	4	22 2 ± 0.0	NB
Grimmia anodon	Toothless Grimmia Moss				HS	5 Undetermined	2	+1	NB
Leucodon brachypus Indians cinerea	a Moss Butternut	Endangered	Endandered	Endangered	SH 21	2 May Be At Risk 1 At Rick	202	10.6±3.0 825+1.0	8 g
Polemonium vanbruntiae	Van Brunt's Jacob's-ladder	Threatened	Threatened	Threatened	S1	1 At Risk	22	29 3 ± 0.0	BB
Symphyotrichum anticostense	Anticosti Aster	Threatened	Threatened	Endangered	S2S3	1 At Risk	4	92 8 ± 0.0	NB
Symphyotrichum praealtum	Willow-leaved Aster	Threatened	Threatened		SNA	7 Exo ic	-	9.9 ± 1.0	NB
Isoetes prototypus	Prototype Quillwort	Special Concern	Special Concern	Endangered	S2	1 At Risk	21	67 3 ± 0.0	8 Z
rterospora arra orrieuca Sanicula trifoliata	Vy obularing Filled Ups Large-Fruited Sanicle			Ellualigereu	- 50 10	2 Mav Be At Risk	± ~	97 3 ± 0.0	a g
Antennaria parlinii	a Pussytoes				S1	May Be At	1 01	$262 \pm 0.0$	BB
Antennaria howellii ssp. neteloidee	Pussy-Toes				S1	2 May Be At Risk	4	62 5 ± 1.0	NB
Helianthus decapetalus	Ten-raved Sunflower				S1	2 Mav Be At Risk	20	$93.6 \pm 1.0$	NB
Hieracium paniculatum	Panicled Hawkweed				S1	May Be At	7	74 2 ± 1.0	BB
Senecio pseudoarnica	Seabeach Ragwort				S1	2 May Be At Risk	14	60 9 ± 10.0	NB
Symphyotrichum laeve	Smoo h Aster				51 20	5 Undetermined	ი ქ	$92 3 \pm 1.0$	8 a
Cardamine parvino a Cardamine concatenata	Cut-leaved Toothwort				200	2 May Be At Risk	<u>4</u> –	82.6 ± 1.0	n m
Draba arabisans	Rock Whitlow-Grass				S1	Maý Be At	9	33 3 ± 0.0	NB
Draba glabella	Rock Whitlow-Grass				S1	May Be At	2	$63.4 \pm 1.0$	BB
Mononeuria groenlandica Chanonodiastrum simulay	Greenland Stitchwort Manle-Jeaved Gonsefoot				s1 2	2 May Be At Risk 2 May Be At Risk	- 5	65 0 ± 0.0 64 2 + 1 0	82 g
Blitum capitatum	strawberry-blite				<u>s</u>	2 May Be At Risk	2 0	86 3 ± 1.0	n an
Callitriche terrestris	Terrestrial Water-Starwort				S1	5 Undetermined	-	$30.7 \pm 0.0$	8 NB
Hypericum virginicum	Virginia St. John's-wort				S1	May Be At	~ 7	77 3 ± 0.0	8 g
Viburnum aceritolium Drosera andlica	Mapie-leaved Viburnum Fridish Sundew				51 10 10	Z May Be At Risk 2 May Be At Risk	5 -	18.1 ± 0.0 89 9 + 0 0	n n
Drosera linearis	Slender-Leaved Sundew				S1 S1	May Be At		89 9 ± 0.0	n an
Corema conradii	Broom Crowberry				S1	2 May Be At Risk	-	84 2 ± 10.0	NB
Vaccinium boreale	Northern Blueberry				<u>5</u>	2 May Be At Risk	<del>.</del> - c	$47 0 \pm 0.0$	8 g
vaccinium corymousum Funhorbia polvoonifolia	Frigribusri Biueberry Seaside Spirrge				<u> </u>	2 Mav Re At Risk	ກແ	60.2 ± 0.0	
Hylodesmum glutinosum	Large Tick-trefoil				S1 S1	May Be At	) <del>-</del>	20 9 ± 1.0	n an
Gentiana rubricaulis	Purple-stemmed Gentian				S1	May Be At	14	7.4 ± 1.0	NB
Lomatogonium rotatum	Marsh Felwort				S1	May Be At	2 .	39.6±0.0	B Z Z
Proserpinaca pectinata	Comb-leaved Mermaldweed				51 2	2 May Be At Risk	- 0	44 5 ± 0.0	
Lecouori veriicinatus Lysimachia hybrida	owainp coosestille Lowland Yellow Loosestrife				2.0	May Be At May Be At	ں ت	00.7 ± 0.0 14 3 + 0 0	
Lysimachia quadrifolia	Whorled Yellow Loosestrife				S1	May Be At	10	58 2 ± 1.0	BB
Ranunculus sceleratus	Cursed Buttercup				S1	May Be At	9	12 5 ± 1.0	NB
Crataegus jonesiae	Jones' Hawthorn				S1		2	-	BR
Geum fragarioides	Barren Strawberry				S1 2	2 May Be At Risk	27	$925\pm0.0$	8 a
Gallum brevipes Savifraca naniculata ssn	LIMESTONE SWAMP BEDSITAW				0	May be Al	S	41 Z ± 0.0	
	Laestadius' Saxifrage				S1	2 May Be At Risk	7	91.7 ± 10.0	2
Agalinis tenuifolia	Slender Agalinis				S1	2 May Be At Risk	5	95 9 ± 0.0	BB
Action of the second se									

22
of
14
Page

Matchersts         Golden Heider/yssop         Sile					FLUV GS KALIK	1-1-002	חופומורה (אווו)	
Conduction         SI         ZiMay BeA Risk         20         SI         ZiMay BeA Risk         20         SI         20M BeA Risk         21         SI         SI         SI         20         SI         20M BeA Risk         21         SI         SI         20         SI         20         SI         20         SI         SI         SI         SI         SI         SI         20         SI	Gratiola lutea	Golden Hedge-hyssop		S1	Sensitive	2	$65 3 \pm 5.0$	BB
Attorner         State of Control         State of Contro	Pedicularis canadensis	Canada Lousewort		S1	May Be At	20	$19.1 \pm 0.0$	RB
Summer         Sumplex Resist         Sumplex Resist<	Viola sagittata var. ovata	Arrow-Leaved Violet		S1	2 May Be At Risk	12	$550 \pm 0.0$	2
This is a procession         Si         Si <td>Alisma subcordatum</td> <td>Southern Water Plantain</td> <td></td> <td>S1</td> <td>5 Undetermined</td> <td>2</td> <td><math>56.6 \pm 0.0</math></td> <td>NB</td>	Alisma subcordatum	Southern Water Plantain		S1	5 Undetermined	2	$56.6 \pm 0.0$	NB
Mentri Fisterioris Selge         S1         2.04/9 BeA TIGRX         5         5         5         5         5         10         5         5         10         5         5         10         5         5         10         5         5         10         5         5         10         10         10         10         10         10         10         10         10         <	Carex cephaloidea	Thin-leaved Sedge		S1	2 Mav Be At Risk	4	85 4 + 0 0	2
Series Series and Seri	Carey merritt-fernaldii	Merritt Fernald's Sedne		, V	May Re At	~	51+00	
Influencies         State         Z.May Be At Tisk         T.           Russifies         Sealer         State         Z.May Be At Tisk         T.           Russifies         Sealer         State         Z.May Be At Tisk         T.         State           Russifies         Sealer         State         Z.May Be At Tisk         T.         State           Russifies         State         Z.May Be At Tisk         T.         State         Z.May Be At Tisk         T.           Russifies         State         Z.May Be At Tisk         T.         State         Z.May Be At Tisk         T.         State           Russifies         State         Z.May Be At Tisk         T.         State         Z.May Be At Tisk         T.         State           Russifies         State         Z.May Be At Tisk         T.         Z.May Be At Tisk         T.         State           Russifies         State         Z.May Be At Tisk         T.         Z.May Be At Tisk         T.         Z.Z.Z.Z.Z.Z.Z.Z.Z.Z.Z.Z.Z.Z.Z.Z.Z.Z.Z.	Carex sterilis	Sterile Sedde		5.00	May Be At	ı <del></del>	92 1 + 0 0	E Z
Segis         Schwy Ber Nisk, 1         SG1         SUWy Ber Nisk, 1         SG1           Russis Seqie         Diny Fastende         S1         SUWy Ber Nisk, 1         SG1         SG1           Russis Seqie         Diny Fastende         S1         SUMy Ber Nisk, 1         SG1         SG1           Runsvierberd Blue-wyold         Stern Silver Law         S1         SUMy Ber Nisk, 1         SG1         SG1           Runsvierberd Blue-wyold         Stern Silver Law         S1         SUMy Ber Nisk, 1         SG1         SG1           Runsvierberd Blue-wyold         S1         SUMy Ber Nisk, 1         SG1         SG1         SG1         SG1           Comy Namovierberd Bar         S1         ZUMy Ber Nisk, 1         SG1         ZUMy Ber Nisk, 1         SG1           Comy Stered Carsis         Fast Carsis         S1         ZUMy Ber Nisk, 1         SG1         ZUMy Ber Nisk, 1         SG1           Carsis Law         Fast Carsis         S1         ZUMy Ber Nisk, 1         SG1         ZUMy Ber Nisk, 1         SG1           Carsis Law         Fast Rest         ZUMy Ber Nisk, 1         SG1         ZUMy Ber Nisk, 1         SG1           Carsis Law         Fast Rest         ZUMy Ber Nisk, 1         SG1         ZUMy Ber Nisk, 1         SG1<		Inflated Narrow-leaved		: i				. 2
Rest         S1         2 May BeA Risk         13         2 May BeA Risk         13         2 May BeA Risk         13         17.2           Render Behrush         Namov-Jaeod Blue-wyod-         S1         2 May BeA Risk         3         17.2           Render Behrush         Namov-Jaeod Blue-wyod-         S1         2 May BeA Risk         3         17.2           Render Shuth         S1         2 May BeA Risk         3         17.2         3         2           Render Shuth         Control American White         S1         2 May BeA Risk         3         17.2           Render Shuth         Control American White         S1         2 May BeA Risk         10         37.1           Render Shuth         Addrift American White         S1         2 May BeA Risk         10         37.1           Render Shuth         Control American White         S1         2 May BeA Risk         10         37.1           Render Shuth         Control American White         S1         2 May BeA Risk         10         37.1           Render Shuth         Control American Shuth         S1         2 May BeA Risk         10         37.2           Render Shuth         Control American Shuth         S1         2 May BeA Risk         17         <	Carex grisea	Sedre		S1	May Be At	-	95.6±1.0	-
Existing Existing         Existing Existing         F         Existing Existing         F         E           Bender Bakrusch         Bender Bakrusch         S1         Z May Bear Risk         7         2	Carex saxatilis	Russet Sedne		S.	Mav Be At	13	+	2
Bight-green Spientsh         Si         2 May Be At Risk         3           Simone Beakrush         Si         2 May Be At Risk         3           Narrow-land Bue-ayot- mans         Si         2 May Be At Risk         3           Simone Spientsh         Si         2 May Be At Risk         3           Simone Spientsh         Si         2 May Be At Risk         1           Simone Spientsh         Si         2 May Be At Risk         1           Simone Spientsh         Si         2 May Be At Risk         1           Addressmuch         Si         2 May Be At Risk         1           Si         Si Si Si Si Si Si Si Si Si Si Si Si Si S	Cvperus diandrus	Low Flatsedge		S1	May Be At	2		RB
Biglity-green Skelevach     2     May Be Ar Risk     3       Stind for Bakturah     5     2     May Be Ar Risk     3       Parse     Rand for Stand     5     2     May Be Ar Risk     3       Parse     Creenes Fran     5     2     May Be Ar Risk     3       Parse     Creenes Fran     5     2     May Be Ar Risk     13       Downy Atternation     5     2     May Be Ar Risk     13       Downy Atternation     5     2     May Be Ar Risk     13       Downy Atternation     5     2     May Be Ar Risk     14       Addres month     5     2     May Be Ar Risk     14       Addres month     5     2     May Be Ar Risk     14       Addres month     5     2     May Be Ar Risk     14       Addres month     5     2     May Be Ar Risk     14       Addres month     5     2     May Be Ar Risk     14       Addres month     5     2     May Be Ar Risk     14       Addres month     5     2     May Be Ar Risk     14       Cases to Indetermined     5     2     May Be Ar Risk     14       Fittee Pontoweed     1     1     2     May Be Ar Risk     14 <td>Flencharis flave scens var</td> <td></td> <td></td> <td></td> <td></td> <td></td> <td></td> <td>. 2</td>	Flencharis flave scens var							. 2
Namer Beakruch Namer Beakruch Namer stratt Rander Beakruch North Arteken Ruch Rander Stratt Carred Stratt	olivarea	Bright-green Spikerush		S1	May Be At	ო	2 ± 0	-
Narrow-leaved Blue-oped- marcowlased Blue-oped- Green's Rush Green's Rush Green's Rush Carers Rush Addrifs-mount North American While Downly Rathanch Addrifs-mount North American While North American While Addrifs-mount Rathan Galax Elamed Carlis Standing Beak Risk Faither Addrif Cares I addrift Cares Standing Beak Risk Faither Addrift Cares Standing Ca	Rhvnchosnora canillacea	Slender Beakrush		S.	Mav Be At	er.	+	2
grass much concepted and carries frammer concepted frame and carries frammer concentrates fra		Narrow-Jeaved Blue-eved-		5		)	1	
CurrentState <t< td=""><td>Sisyrinchium angustifolium</td><td></td><td></td><td>S1</td><td>May Be At</td><td>ო</td><td>+ 0</td><td>-</td></t<>	Sisyrinchium angustifolium			S1	May Be At	ო	+ 0	-
Caracter Schwart     Constrate Schwart     Si     Zwary Schwart     Si     Zwary Schwart       Downy Katterinster-Plantin North American Write     Si     Zwary Schwart     Si     Zwary Schwart     Si       Adder S-mouth     Si     Zwary Schwart     Si     Zwary Schwart     Si     Zwary Schwart       Adder S-mouth     Si     Zwary Schwart     Si     Zwary Schwart     Si     Zwary Schwart       Adder S-mouth     Si     Zwary Schwart     Si     Zwary Schwart     Si     Zwary Schwart       Adder S-mouth     Si     Zwary Schwart     Si     Zwary Schwart     Si     Zwary Schwart       Adder S-mouth     Si     Zwary Schwart     Si     Zwary Schwart     Si     Zwary Schwart       Caree's Ladies -Treeses     Swary Schwart     Si     Zwary Schwart     Si     Zwary Schwart     Si       Fixter Dordweed     Si     Zwary Schwart     Si     Zwary Schwart     Si     Zwary Schwart     Si       Singh/ Dropsed     Long/Iseact Pordweed     Si     Zwary Schwart     Si     Zwary Schwart     Si       Singh/ Bornes     Si     Zwary Schwart     Si     Zwary Schwart     Si     Zwary Schwart       Singh/ Dropsed     Linge-London     Si     Zwary Schwart     Zwary Schwart <td></td> <td></td> <td></td> <td>5</td> <td></td> <td>Ŧ</td> <td>-</td> <td>2</td>				5		Ŧ	-	2
Currand Mithe     51     2 May Be A Risk     10       Currand Mithe     2 May Be A Risk     13       North Amerian White     31     2 May Be A Risk     13       North Amerian White     31     2 May Be A Risk     13       Adder Smonth     31     2 May Be A Risk     13       Adder Smonth     31     2 May Be A Risk     14       Pale Green Orchid     31     2 May Be A Risk     14       Cases     2 May Be A Risk     14     14       Sheet Wood Peed Garas     31     2 May Be A Risk     14       Sheet Wood Peed Carrad     31     2 May Be A Risk     14       Sheet Wood Peed Carrad     31     2 May Be A Risk     14       Sheet Wood Peed Carrad     31     2 May Be A Risk     14       Sheet Wood Peed Carrad     31     2 May Be A Risk     14       Sheet Wood Peed Carrad     31     2 May Be A Risk     14       Sheet Wood Peed Carrad     31     2 May Be A Risk     14       Sheet Wood Peed Carrad     31     2 May Be A Risk     14       Sheet Carrade     31     2 May Be A Risk     14       Sheet Carrade     31     2 May Be A Risk     14       Sheet Carrade     31     2 May Be A Risk     14       Sheet Carra	Julicus greener			50		- 3	н·	
Downy Katerated-Pantan     51     2 May Be Ar Risk     1       Adder smuth     2     2 May Be Ar Risk     1       Adder smuth     2     2     2 May Be Ar Risk     1       Adder smuth     2     2     2     2 May Be Ar Risk     1       Adder smuth     2     2     2     2     2     2     2       Adder smuth     2	Allum canadense			0	Iviay be Al	2	н	<u> </u>
Neth American While     S1     2 May Be Ar Risk     5       AdderFanuuth     S1     2 May Be Ar Risk     13       Pale Green Orchid     S1     2 May Be Ar Risk     13       Carse Stander - Tresses     S1     2 May Be Ar Risk     14       Carse Stander - Tresses     S1     2 May Be Ar Risk     14       Carse Stander - Tresses     S1     2 May Be Ar Risk     14       Carse Stander - Tresses     S1     2 May Be Ar Risk     14       Carse Stander - Tresses     S1     2 May Be Ar Risk     14       Carse Stander - Tresses     S1     2 May Be Ar Risk     14       Carse Stander - Tresses     S1     2 May Be Ar Risk     14       Carse Stander - Tresses     S1     2 May Be Ar Risk     14       Stander Dankerd     S1     2 May Be Ar Risk     14       Carse Stander - Tresses     S1     2 May Be Ar Risk     14       Stander Dankerd     S1     2 May Be Ar Risk     14       Carse Stander Dankerd     S1     2 May Be Ar Risk     14       Carse Stander Dankerd     S1     2 May Be Ar Risk     14       Carse Stander Dankerd     S1     2 May Be Ar Risk     14       Rigulase Grapetern     Little Cunygrass Fern     S1     2 May Be Ar Risk     14	Goodyera pubescens	Downy Rattlesnake-Plantain		S1	May Be At	-	) +	NBN
Adder's-mouth     Adder's-mouth     adder's-mouth       Pale Green Orchid     Large Round-Leaved Orchid     51     2 May Be Ar Risk     17       Case's Ladres' Treases     S1     2 May Be Ar Risk     17       Steet Wood Reed Grass     Case's Ladres' Trease     2 May Be Ar Risk     18       Fattemed Oat Grass     S1     2 May Be Ar Risk     19       Stread Droid     S1     2 May Be Ar Risk     19       Stread Into Wild Ryee     S1     2 May Be Ar Risk     19       Stread Into Wild Ryee     S1     2 May Be Ar Risk     19       Stread Into Wild Ryee     S1     2 May Be Ar Risk     19       Stread Into Wild Ryee     S1     2 May Be Ar Risk     19       Stread Into Wild Ryee     S1     2 May Be Ar Risk     19       Stread Into Worked     S1     2 May Be Ar Risk     17       Stread Into Worked     S1     2 May Be Ar Risk     16       Stread Into Worked     S1     2 May Be Ar Risk     17       Stread Into Worked     S1     2 May Be Ar Risk     16       Stread Into Worked     S1     2 May Be Ar Risk     16       Stread Into Worked     S1     2 May Be Ar Risk     16       Stread Into Worked     S1     2 May Be Ar Risk     16       Runus S	Malaxis monophyllos var.	North American White		S1	May Ro	Ľ	о + Б С	~
Pale Green Orchid     51     2 May Be Ar Risk     13       Pale Green Orchid     51     2 May Be Ar Risk     14       Carses St addres' Tresses     51     2 May Be Ar Risk     14       Strest Extrest St addres' Tresses     51     2 May Be Ar Risk     14       Strest Extrest St addres' Tresses     51     2 May Be Ar Risk     14       Strest Extrest St addres' Tresses     51     2 May Be Ar Risk     14       Strest Extrest St addres' Tresses     51     2 May Be Ar Risk     14       Strest Extrest St addres' Tresses     51     2 May Be Ar Risk     16       Strest Extrest St addres' Tresses     51     2 May Be Ar Risk     16       Strest Produced     51     2 May Be Ar Risk     16       Big Velow-syst Strest Produced     51     2 May Be Ar Risk     17       Big Velow-syst Strest Produced     51     2 May Be Ar Risk     17       Big Velow-syst Strest Produced     51     2 May Be Ar Risk     17       Big Velow-syst Strest Risk     51     2 May Be Ar Risk     17       Big Velow-syst Strest Risk     51     2 May Be Ar Risk     17       Big Velow-syst Strest Risk     51     2 May Be Ar Risk     18       Big Velow-syst Strest Risk     51     2 May Be Ar Risk     18       Ruggulose Grapef	brachypoda	Adder's-mouth		5		2	-  -	
Part Cerebroticit     21     2 May Be Ar Risk     13       Large Found-Orend     21     2 May Be Ar Risk     14       Case St Jatidas Treased     21     2 May Be Ar Risk     14       Case St Jatidas Treased     21     2 May Be Ar Risk     14       Case St Jatidas Treased     21     2 May Be Ar Risk     14       Fateneric Od Grass     21     2 May Be Ar Risk     14       Fateneric Od Grass     21     2 May Be Ar Risk     14       Fateneric Od Grass     21     2 May Be Ar Risk     16       Streading Wild Ryee     21     2 May Be Ar Risk     16       Atlantic Manna Grass     21     2 May Be Ar Risk     17       Streading Wild Ryee     21     2 May Be Ar Risk     17       Streading Wild Ryee     21     2 May Be Ar Risk     13       Streading Haused Pondweed     21     2 May Be Ar Risk     13       Straight-leaved Pondweed     21     2 May Be Ar Risk     14       Right-leaved Pondweed     21     2 May Be Ar Risk     14       Right-leaved Pondweed     21     2 May Be Ar Risk     16       Straight-leaved Pondweed     21     2 May Be Ar Risk     16       Right-leaved Aron     2 May Be Ar Risk     16     2       Straight-leaved Pondweed </td <td>Platanthera flava var.</td> <td></td> <td></td> <td>ð</td> <td>0</td> <td>0</td> <td></td> <td>BN</td>	Platanthera flava var.			ð	0	0		BN
Large Rund-Leaved Orchid     51     2 May Be AR Risk     1       Cases Large-Tresses     51     2 May Be AR Risk     1       Sweet Wood Read Grass     Fraitersenes     51     2 May Be AR Risk     1       Streading Wild Rye     2 May Be AR Risk     1     1       Streading Wild Rye     2 May Be AR Risk     1       Streading Wild Rye     2 May Be AR Risk     1       Streading Wild Rye     2 May Be AR Risk     1       Streading Wild Rye     2 May Be AR Risk     1       Allow Dropseed     2 May Be AR Risk     1       Comp-leaved Pondweed     51     2 May Be AR Risk     1       Rough Dropseed     2 May Be AR Risk     1     3       Bay Yellow-synctycarss     51     2 May Be AR Risk     1       Burl-lobed Moonwort     51     2 May Be AR Risk     1       Burl-lobed Moonwort     51     2 May Be AR Risk     1       Rugulose Grapeferm     1     2 May Be AR Risk     1       Rugulose Grapeferm     1     2 May Be AR Risk     1       Rugulose Grapeferm     1     2 May Be AR Risk     1       Rugulose Grapeferm     1     2 May Be AR Risk     1       Rugulose Grapeferm     1     2 May Be AR Risk     1       Rugulose Grapeferm	herbiola	Pale Green Orchid		01	May be At	51	0 + 0	
Case's Lades'Tresses     States'Tresses     States'Tresses     States'Tresses     States'Tresses       Fattered Cases     Fates'Tresses     States'Tresses     States'Tresses     States'Tresses     States'Tresses       Fattered Cases     Forked Panic Grass     States'Tresses     States'Tresses     States'Tresses     States'Tresses       Spread Panic Grass     Spread Panic Grass     States'Tresses     States'Tresses     States'Tresses     States'Tresses       Spread Panic Grass     Spread Panic Grass     States'Tresses     States'Tresses     States'Tresses     States'Tresses       Spread Panic Grass     States'Tresses     States'Tresses     States'Tresses     States'Tresses     States'Tresses       Rough Jeaved Pontweed     States     States     States     States     States     States       Rough Jeaved Pontweed     States     States     States     States     States       Rough Jeaved Pontword     State	Platanthera macrophylla	Large Round-Leaved Orchid		S1	Mav Be At	-	2 ± 1.	2
Sweet Vhood Read Gass     Signation	Sniranthes casei	Case's Ladies'. Tresses		5	May Re At	. c	-   +	. 2
meet work work work work work work work work	Cippo or indiposed			5.0	May Do At	¢	10 4 4 0 0	- 2
Friedendar Grass     51     2 May Be A Risk     1       Friedendar Grass     51     2 May Be A Risk     1       Rough Unpresed     51     2 May Be A Risk     1       Rough Unpresed     51     2 May Be A Risk     1       Rough Unpresed     51     2 May Be A Risk     1       Rough Unpresed     51     2 May Be A Risk     1       Rough Unpresed     51     2 May Be A Risk     1       Straught-leaved Pondweed     51     2 May Be A Risk     1       Straught-leaved Pondweed     51     2 May Be A Risk     1       Straught-leaved Pondweed     51     2 May Be A Risk     1       Bog Yellow-eyed-grass     51     2 May Be A Risk     1       Bog Yellow-eyed-grass     51     2 May Be A Risk     1       Bruthobed Nonwort     51     2 May Be A Risk     1       Ruguose Grapeferin     51     2 May Be A Risk     1       Itilte Curlygrass Ferin     11     2 May Be A Risk     1       Nature Spleenwort     51     2 May Be A Risk     1       Ruguose Grapeferin     51     2 May Be A Risk     1       Ruguose Grapeferin     51     2 May Be A Risk     1       Ruguose Grapeferin     51     2 May Be A Risk     1				5 0		2 •		
Freeder Parici Class     Sind Edit Class     Sind Edit Class     Sind Edit Class       Freeder Parici Class     Revealed Monue Class     Sind Edit Class     Sind Edit Class     Sind Edit Class       Revealed Prondweed     Sind Edit Class       Revealed Prondweed     Sind Edit Class       Revealed Prondweed     Sind Edit Class       Revealed Prondweed     Sind Edit Class       Regulace Class     Sind Edit Class       Rugulace Class     Sind Edit Clas	Danmonia compressa			<u>- 0</u>	May be At	- !	0.0 ± 1.1	د _
Spreading Wild Kye     Stand Scass     <	Dichanthelium dichotomum	Forked Panic Grass		S1	May Be At	19	$13\ 2\pm0.0$	~ .
Altantic Marina Grass     Attantic Marina Grass       Antiditic Marina Grass     Attantic Marina Grass       Rough Dropseed     Fries Pontweed       Fries Pontweed     S1     2 May Be At Risk     1       Long-leaved Pondweed     S1     2 May Be At Risk     1       Statist Pontweed     S1     2 May Be At Risk     1       Statist Pontweed     S1     2 May Be At Risk     1       Borg Yellow-sptd-grass     S1     2 May Be At Risk     1       Borg Yellow-sptd-grass     S1     2 May Be At Risk     1       Burt-Lobed Moonwort     S1     2 May Be At Risk     1       Rugulose Grapefem     Lindetermined     S1     2 May Be At Risk     1       Rugulose Grapefem     Little Curlygrass Fern     S1     2 May Be At Risk     1       Narrow-leaved Knotweed     S1     2 May Be At Risk     1     3       Rugulose Grapefem     Lundetermined     E     6     5       Columbian Vatermeal     Early Saxifrage     S1?     2 May Be At Risk     1       Statige     S1?     S May Be At Risk     1     3       Statige     S1?     S May Be At Risk     1     3       Statige     S1?     S May Be At Risk     1     3       Statit Statige	Elymus hystrix	Spreading Wild Rye		S1	May Be At	18	$93.1 \pm 0.0$	~
Rough DiopsedEndogedFrees PondweedS1Long-leaved PondweedS1Long-leaved PondweedS1Long-leaved PondweedS1Bog Yellow-eyed-grassS1Bog Yellow-eyed-grassS1Bog Yellow-eyed-grassS1Bog Yellow-eyed-grassS1Bog Yellow-eyed-grassS1Bog Yellow-eyed-grassS1Bog Yellow-eyed-grassS1Bog Yellow-eyed-grassS1Bog Yellow-eyed-grassS1Burt-lobed MoonwortS1Ruguose GrapetimS1Little Curlygrass FernS1Narrow-leaved KnotweedS1Columbian WatermealS1Early SaxifrageS12SandreedS12SandreedS12SandreedS12Columbian WatermealS12Early SaxifrageS12SandreedS13SandreedS13SandreedS13SandreedS13SandreedS13SandreedS13SandreedS13SandreedS13SandreedS13SandreedS13SandreedS13SandreedS13SandreedS13SandreedS13SandreedS13SandreedS13SandreedS13SandreedS13SandreedS14SandreedS14SandreedS13SandreedS2Sandreed <td>Glyceria obtusa</td> <td>Atlantic Manna Grass</td> <td></td> <td>S1</td> <td>May Be At</td> <td>9</td> <td><math>10\ 2\pm 5.0</math></td> <td>~</td>	Glyceria obtusa	Atlantic Manna Grass		S1	May Be At	9	$10\ 2\pm 5.0$	~
Fondweed     S1     2 May Be Ar Risk     6       Inng-leaved Pondweed     S1     2 May Be Ar Risk     6       Straight-leaved Pondweed     S1     2 May Be Ar Risk     3       Straight-leaved Pondweed     S1     2 May Be Ar Risk     3       Bog Yellow-eyed-grass     S1     2 May Be Ar Risk     3       Walture Spleenwort     S1     2 May Be Ar Risk     3       Burnt-lobed Moorwort     S1     2 May Be Ar Risk     1       Ruunt-lobed Moorwort     S1     2 May Be Ar Risk     1       Ruunt-lobed Moorwort     S1     2 May Be Ar Risk     1       Ruunt-lobed Moorwort     S1     2 May Be Ar Risk     1       Ruunt-lobed Moorwort     S1     2 May Be Ar Risk     1       Ruunt-lobed Moorwort     S1     2 May Be Ar Risk     1       Ruunt-lobed Knotweed     S1     2 May Be Ar Risk     1       S1     2 Subsense     S1     2 May Be Ar Risk     1       S1     2 Subsense     S1     2 May Be Ar Risk     1       S1     2 Subsense     S1     2 May Be Ar Risk     1       S1     2 Startinge     S1     2 S1     2 May Be Ar Risk     1       S1     2 Southern Watermeal     S1     2 S1     2 May Be Ar Risk     1	Sporobolus compositus	Rough Dropseed		S1	May Be At	17	$915 \pm 0.0$	2
Long-leaved PondweedS12 May Be Ar Risk3Bo rgini-leaved PondweedS15 May Be Ar Risk3Bo rgini-leaved PondweedS15 May Be Ar Risk3Burt-Ibbe AlmonwortS12 May Be Ar Risk1Wallrue SpleenwortS12 May Be Ar Risk3Wallrue SpleenwortS12 May Be Ar Risk1Blurt-Ibbe AlmonwortS12 May Be Ar Risk16Rugulose GrapeferS12 May Be Ar Risk16Little Curlygrass FernS12 May Be Ar Risk16Narrow-leaved KnotweedS12 May Be Ar Risk14Siniseed PondweedS1322 May Be Ar Risk14Soniseed PondweedS1522 May Be Ar Risk14Siniseed PondweedS1522 May Be Ar Risk14Siniseed PondweedS1522 May Be Ar Risk14Siniseed AsterS1522 May Be Ar Risk14Siniseed AsterS1523 Sensitive5Siniseed AsterS23 Sensitive5Sinon h Sweet CicelyS2<	Potamogeton friesii	Fries' Pondweed		S1	May Be At	9	$752 \pm 5.0$	BB
Straight-leaved Pondweed       S1       2 May Be At Risk       1         Bog Yellow-eyed-grass       S1       5 Undetermined       3         Waltue Spleenwort       S1       2 May Be At Risk       3         Blunt-lobed Moonwort       S1       2 May Be At Risk       1         Ruunt-lobed Moonwort       S1       2 May Be At Risk       1         Ruunt-lobed Moonwort       S1       2 May Be At Risk       1         Ruunt-lobed Moonwort       S1       2 May Be At Risk       1         Ruunt-lobed Moonwort       S1       2 May Be At Risk       1         Ruunt-lobed Moonwort       S1       2 May Be At Risk       1         Ruunt-lobed Moonweed       S11?       2 May Be At Risk       1         Ruot Splitemos       S152       2 May Be At Risk       1         Ruot Splitemos       S152       2 May Be At Risk       1         Ruot Splitemos       S152       2 May Be At Risk       1         Ruot Splitemos       S152       2 May Be At Risk       1         Ruot Splitemos       S152       2 May Be At Risk       1         Ruot Splitemos       S152       2 May Be At Risk       1         Statistered Sancile       S13       3 Sensitive       1 <td>Potamogeton nodosus</td> <td>Long-leaved Pondweed</td> <td></td> <td>S1</td> <td>May Be At</td> <td>ო</td> <td><math>95.0 \pm 1.0</math></td> <td>2</td>	Potamogeton nodosus	Long-leaved Pondweed		S1	May Be At	ო	$95.0 \pm 1.0$	2
Bog Yellow-eyed-grass       S1       5 Undetermined       3         Walltue Spleenwort       S1       2 May Be At Risk       3         Walltue Spleenwort       S1       2 May Be At Risk       3         Wulltue Spleenwort       S1       2 May Be At Risk       3         Blunt-lobed Moonwort       S1       2 May Be At Risk       16         Rugulose Grapefern       Little Curlygrass Fern       S1       2 May Be At Risk       16         Narrow-leaved Knotweed       S1       2 May Be At Risk       16         Narrow-leaved Knotweed       S13       2 May Be At Risk       14         Narrow-leaved Knotweed       S13       2 May Be At Risk       14         Columbian Watermeal       S13       2 May Be At Risk       14         Early Saxfrage       S152       2 May Be At Risk       14         Snallseed Pondweed       S152       2 May Be At Risk       14         Rock of Sancle       S152       2 May Be At Risk       14         Snallseed Pondweed       S2       2 May Be At Risk       14         Rock of Sancle       S152       2 May Be At Risk       14         Snothhern Twayblade       S2       3 Sensitive       15         Snoth Alder       S2	Potamogeton strictifolius	Straight-leaved Pondweed		S1	May Be At	-	$96.9 \pm 0.0$	2
Walltue SpleerwortS12 May Be At Risk391 2Walltue SpleerwortBlurt-lobed MoorwortS12 May Be At Risk333Rugulose GrapefermLittle Curlygrass FernS12 May Be At Risk134 5Narrow-leaved KnotweedS12 May Be At Risk134 5Narrow-leaved KnotweedS1?5 Undetermined610 9Narrow-leaved KnotweedS1?5 Undetermined610 9Columbian WatermealS1?2 May Be At Risk394.7Early SaxifrageS1322 May Be At Risk543.4Snaliseed PondweedS1522 May Be At Risk791.6Rook SpikemossButtonbian WatermealS1522 May Be At Risk791.6Snaliseed ColdS1522 May Be At Risk791.6553.9Southern TwaybladeS1522 May Be At Risk791.655.9Southern TwaybladeS23 Sonstitve332.3330.3Southern TwaybladeS23 Sonstitve332.3330.3Southern TwaybladeS23 Sonstitve330.330.330.3Southern TwaybladeS23 Sonstitve330.330.3Southern TwaybladeS23 Sonstitve330.330.3Southern TwaybladeS23 Sonstitve330.330.3Southern TwaybladeS23 Sonstitve530.330.3<	Xvris difformis	Bog Yellow-eved-grass		S1	Undetermi	ო	$81.4 \pm 0.0$	2
Waltue Spleerwort       2 May Be At Risk       3       91 2         Burt-lobed Moonwort       S1       2 May Be At Risk       3       72 0         Rugulose Grapefern       Little Curlygrass Fern       S1       2 May Be At Risk       1       34 5         Rugulose Grapefern       Little Curlygrass Fern       S1       2 May Be At Risk       1       34 5         Narrow-leaved Knotweed       S11       2 May Be At Risk       1       34 7         Columbian Watermeal       S11       2 May Be At Risk       1       34 7         Early savifrage       S13       2 May Be At Risk       1       37 3         Stailseed Pondweed       Rock Spikemos       S152       2 May Be At Risk       7       31 4 7         Stailseed Pondweed       Rock Spikemos       S152       2 May Be At Risk       7       31 6 7         Rock Spikemos       Buttonbush Dodder       S152       2 May Be At Risk       7       31 6 7         Southern Twwyblade       S152       2 May Be At Risk       7       31 6 7       31 6 7         Southern Twwyblade       Southern Twwyblade       S152       2 May Be At Risk       7       31 6 7         Southern Twwyblade       Southern Twwyblade       S152       2 May Be At Risk	Asplenium ruta-muraria var							2
eidense       Blunt-lobed Moorwort       S1       2 May Be At Risk       3       72 0         and sum       Rugulose Grapefem       S1       2 May Be At Risk       1       34 5         an       Little Curlygrass Fern       S1       2 May Be At Risk       1       34 5         and       Little Curlygrass Fern       S1       2 May Be At Risk       1       34 7         and       Columbian Watermeal       S1       5 Undetermined       6       10 9         and       Columbian Watermeal       S13       2 May Be At Risk       3       94.7         and       Columbian Watermeal       S13       2 May Be At Risk       1       87 5         intensis       Earth       Buttonbush Dodder       S152       2 May Be At Risk       7       916         inthin       Buttonbush Dodder       S152       2 May Be At Risk       7       912       3         istylis       Southern Twayblade       S152       2 May Be At Risk       7       916       3       92.4         istylis       Southern Twayblade       S152       2 May Be At Risk       7       916         istylis       Southern Twayblade       S153       2 May Be At Risk       1       69.7       91.2 <td>crvntolenis</td> <td>Wallrue Spleenwort</td> <td></td> <td>S1</td> <td>2 May Be At Risk</td> <td>ო</td> <td><math>91\ 2\pm0.0</math></td> <td>•</td>	crvntolenis	Wallrue Spleenwort		S1	2 May Be At Risk	ო	$91\ 2\pm0.0$	•
ulosum       Ugurboucker module         ulosum       Ulosum         ulosum       Ulute Curlygrass Fern         ulosum       S1?       S Undetermined       6       10         ulosum       S1?       S May Be At Risk       1       87         intensis       Early Saxifrage       S13       2 May Be At Risk       5       43.4         intensis       Early Saxifrage       S152       2 May Be At Risk       5       43.4         intensis       Early Saxifrage       S152       2 May Be At Risk       7       91.6         intrihi       Buttonbush Doder       S152       2 May Be At Risk       7       91.6         intrihi       Buttonbush Doder       S152       2 May Be At Risk       7       91.6         intrihi       Buttonbush Doder       Sunthern Twayblade       S152       2 May Be At Risk       7       91.6         istrific       Suuthern Twayblade       Stast Risk       1       6       13       92.1      <	Scentridium oneidense	Blunt-Johed Moonwort		51	May Ba At	٣	72 0 + 0 0	2
and solution       2 may be At Risk       1       343         aulare ssp.       Narrow-leaved Knotweed       5       1       2       4       6       10       9         aulare ssp.       Narrow-leaved Knotweed       5       5       0       1       6       10       9       1 <t< td=""><td></td><td></td><td></td><td>2 2</td><td></td><td>, c</td><td></td><td></td></t<>				2 2		, c		
and       Luttle Cutrygrass Fern       2 Waty be At Risk       10       00 3         culare ssp.       Narrow-leaved Knotweed       5 Undetermined       6       10 9         and       Columbian Watermeal       51?       5 Undetermined       6       10 9         and       Columbian Watermeal       51?       2 May Be At Risk       14       87 5         iniensis       Early Saxifrage       5152       2 May Be At Risk       7       91.6         cicupulatus       Snailseed Pondweed       5152       2 May Be At Risk       7       91.6         strift       Buttonbush Dodder       5152       2 May Be At Risk       7       91.6         strift       Buttonbush Dodder       5153       2 May Be At Risk       7       91.6         strift       Southern Twayblade       5153       2 May Be At Risk       7       91.6         istylis       Southern Twayblade       52       3 Sensitive       3       9.2.4         istylis       Southern Twayblade       52       3 Sensitive       3       9.2.4         istylis       Southern Twayblade       52       3 Sensitive       3       9.2.4         istylis       Southern Twayblade       52       3 Sensitive				0.0		- 4		
ulare ssp.Narrow-leaved Knotweed5175 Undetermined6109anaColumbian Watermealintensis5172 May Be At Risk394.7intensisEarly SaxtirageS1322 May Be At Risk791.6intensisEarly SaxtirageS1522 May Be At Risk791.6intensisEarly SaxtirageS1522 May Be At Risk791.6intensisEarly SaxtirageS1522 May Be At Risk791.6intensisRock SplitemossS1522 May Be At Risk791.6istylisSouthern TwybladeS1522 May Be At Risk791.6istylisSouthern TwybladeS1532 May Be At Risk791.6istylisSouthern TwybladeS1532 May Be At Risk791.6istylisSono h Sweet CicelyS1532 May Be At Risk1167.4istylisSmoo h Sweet CicelyS23 Sensitive3 Sensitive90.9istylisSmoo h Sweet CicelyS23 Sensitive19.2,190.1istylisSmoo h AdlerS23 Sensitive555.5in macouniMacoun's CudweedS23 Sensitive555.6in macouniSmoo h AdlerS23 Sensitive555.6in macouniSconstrive53 Sensitive555.6in macouniSnoo h AdlerS23 Sensitive555.6in macouniSnoo h Adler	Scrizaea pusilia	LITTLE CURINGRASS FERD		<u>o</u> .	May be At	01	00 3 ± 0.0	
andColumbian Watermeal <i>ininersis</i> Early Saxifrage <i>ininersis</i> Early Saxifrage <i>icupulatus</i> Snalseed Pondweed <i>stris</i> Early Saxifrage <i>icupulatus</i> Snalseed Pondweed <i>stris</i> Snalseed Pondweed <i>stribis</i> </td <td>Polygonum aviculare ssp.</td> <td>Narrow-leaved Knotweed</td> <td></td> <td>S17</td> <td>5 Undetermined</td> <td>g</td> <td><math>10.9 \pm 0.0</math></td> <td>2</td>	Polygonum aviculare ssp.	Narrow-leaved Knotweed		S17	5 Undetermined	g	$10.9 \pm 0.0$	2
anaColumbian WatermealanaanaColumbian Watermeal2 May Be At Risk3 <i>iniensis</i> Early Savirage2 May Be At Risk1487 5 <i>icipulatus</i> Rock Spikemoss5 1322 May Be At Risk7SerfisButtonbush Dodder5 1322 May Be At Risk791.6 <i>istri</i> Buttonbush Dodder5 1322 May Be At Risk791.6SerfisSouthern Twayblade5 13.22 May Be At Risk791.6 <i>istri</i> Smoon Nawed Cicely5 13.52 May Be At Risk791.6 <i>istri</i> Smoon Nawet Cicely5 13.52 May Be At Risk1167.4 <i>istri</i> Smoon Nawet Cicely5 2 May Be At Risk1167.4 <i>istri</i> Clustered Sanicle3 2.213 Sensitive3 2.21 <i>istri</i> Flax-leaved Aster7 3 Sensitive5 55 9 <i>ina</i> Flax-leaved Aster1 3 90.990.7 <i>ina</i> Flax-leaved Aster1 3 90.990.7 <i>ina</i> Flax-leaved Aster1 3 90.990.7 <i>ina</i> Flax-leaved Aster1 3 90.790.9 <i>ina</i> Flax-leaved Aster1 90.790.7 <i>ina</i> Flax-leaved Aster1 90.790.9 <i>ina</i> Macoun's Cudweed5 23 Sensitive5 55 9 <i>ina</i> Smoot Nader5 2 3 Sensitive5 55 9Sensitive5 3 Sensitive5 5 55 95 55 9Sensitive5 3 5 55 95 55 95 55 9Smoot Nader<	neglectum							
<i>intensis</i> Early Saxifrage14875 <i>icupulatus</i> Sinalseed PondweedSi1522 May Be At Risk543.4 <i>icupulatus</i> Sinalseed PondweedSi1522 May Be At Risk791.6 <i>icupulatus</i> ButtonbusesSinalseed Pondweed543.44 <i>icupulatus</i> Rock SpikemossSinalseed Pondweed543.4 <i>icupulatus</i> ButtonbuseSinalseed Pondweed53.1522 May Be At Risk791.6 <i>icupulatus</i> Southern TwaybladeSouthern TwaybladeSinalseed Pondweed39.24 <i>icupulatus</i> Southern TwaybladeSouthern Twayblade39.24 <i>istylis</i> Smooth Sweet CicelySmooth Sweet Cicely33 <i>ica</i> Clustered SanicleS23 Sensitive39.24 <i>ica</i> Flax-Leaved AsterS23 Sensitive190.7 <i>ica</i> Flax-Leaved AsterS23 Sensitive555.9 <i>ica</i> Scons the AsterS23 Sensitive555.7	Wolffia columbiana	Columbian Watermeal		S1?	May Be At	ო	$94.7 \pm 0.0$	NB
<i>icupulatus</i> Snailseed Pondweed 51S2 2 May Be At Risk 5 43.4 5 4.4 4 2 8.15 2 and 2 8.15 2 May Be At Risk 5 4.3.4 5 4.11 67.4 11 67.4	Micranthes virginiensis	Early Saxifrage		S1S2	May Be At	14	$875 \pm 0.0$	~
stris Rock Spikemoss setris Rock Spikemoss stris Rock Spikemoss stris Rock Spikemoss stris buttonbush Dodder anthin Buttonbush Dodder Tax 2 83 5 2 May Be At Risk 7 91.6 7.4 81.6 7.6 7.6 7.6 7.6 7.6 7.6 7.6 7.6 7.6 7	Potamogeton bicupulatus	Snailseed Pondweed		S1S2	May Be At	2	$43.4 \pm 0.0$	~
anthiButtonbush DodderS1S32 May Be At Risk283 5Southern TwaybladeSouthern TwaybladeS21 At Risk1167.4Southern TwaybladeSmoo h Sweet CicelyS21 At Risk1167.4Sistered SanicleS23 Sensitive392 4Socare Recemose GoldenrodS22 May Be At Risk496 8Sistered SanicleS22 May Be At Risk496 8Socare Recemose GoldenrodS22 May Be At Risk1390 9Sa RastiveS23 Sensitive190 3Sa RadowedS23 Sensitive190 3Socon h AlderS23 Sensitive555 9Sono h AlderS23 Sensitive555 15 9Sa Durumond's RockcressS23 Sensitive555 15 9SonsitiveS23 Sensitive55 15 955 15 9SonsitiveS23 Sensitive55 15 9<	Selaginella rupestris	Rock Spikemoss		S1S2	May Be At	7	$91.6 \pm 0.0$	2
Southerm TwaybladeEndangeredS21 At Risk1167.4Southerm TwaybladeSoutherm TwaybladeSoutherm Twayblade3 Sensitive3 Sensitive3 Sensitive3 Sensitive3 Sensitive3 Sensitive3 Sensitive3 Sensitive3 Sensitive3 Sensitive1 Sensitive1 Sensitive3 Sensitive3 Sensitive3 Sensitive1 Sensitive3 Sensitive1 Sensitive3 Sensitive1 Sensitive3 Sensitive1 Sensitive3 Sensitive5 Sensitive7 Sensitive5 Sensitive7 Sensitive7 Sensitive5 Sensitive7 Sensitive7	Cuscuta cenhalanthi	Buttonhush Dodder		S1S3	May Be At	~	83.5+1.0	2
istylis       Smooth Sweet Clocky       3<	Neottia hifolia	Southern Twavhlade	Endandered	20	At Risk	ı ÷	7	. 2
Clustered Sancie         Construction         Construct	Osmorhiza Ionnistviis	Smoo h Sweet Circly		5				. 2
a         Clustered control         a <tha< th=""> <tha< th="">         a</tha<></tha<>	Conjointe adamta	Chinetered Sections		20	May Do At	) -	' 0	
iosa         Racemose Goldenrod         13         90 9 <i>lia</i> Flax-leaved Aster         13         90.1 <i>lia</i> Flax-leaved Aster         13         90.1 <i>nracemosum</i> Flax-leaved Aster         1         99.1 <i>nracemosum</i> Sensitive         5         55 <i>nracemosum</i> Macouris Cudweed         8         33 <i>Nan</i> Smooth Alder         5         55           a         Drummond's Rockress         5         55	Sarricula ouorala			22		4 ;	0 (	<u> </u>
Ita         Flax-leaved Aster         1         99.7 <i>n racemoun</i> Small White Aster         5         55 <i>n racemosun</i> Small White Aster         5         55 <i>n racemosun</i> Small White Aster         5         55 <i>lium macounii</i> Macoun's Cudweed         5         15           Smoo h Alder         52         3 Sensitive         55         15           a         Drummond's Rockcress         5         15         93.4	Solidago racemosa	Kacemose Goldenrod		2.5	May Be At	13	90 9 ± 1.0	< .
<i>n racemosum</i> Small White Aster 5 55 9 <i>flum macounii</i> Macoun's Cudweed 8 33 0 Smoo h Alder 55 15 9 Drummond's Rockcress 55 15 9 3 Sensitive 7 83.4	Ionactis linariitolia			S2		-	$99.7 \pm 0.0$	~
<i>lium macounii</i> Macoun's Cudweed S2 3 Sensitive 8 33 0 Smoo h Alder 55 15 9 Drummond's Rockcress 52 3 Sensitive 7 83.4	Symphyotrichum racemosur.			S2		2	ດ	2
Smooth Alder         S2         3 Sensitive         55         15 9 ± 0.           a         Drummond's Rockcress         22         3 Sensitive         7         83.4 ± 1.	Pseudognaphalium macoun			S2		8	0	2
Drummond's Rockcress 3 Sensitive 7 83.4±1.	Alnus serrulata			S2		55	0 + 6	2
	Roachara stricta	Drimmond'e Rockcrees		5			,     	2
	התכתובום מוותום						+	

# Data Report 6374: Bayside, NB

22
of
15
Page

		0.0			.0 NB	1.0 NB			.0 NB		1.0				0				O. U.													1							2.0 NB					.0 NB NB			0.0 NB
		83.0 ± 10.0	9.9 ± 1.0		31 3 ± 1.0	86 0 ±	0 12 8 + 0 0	10			85 5 ±		98 3 ± 5.0				21	419±0.0							5 13.1±0.0 19.8+0.0					6 492±1.0				85.4 ±			30 3 ±	88.6±	84 0 +	1 6 7 6 1 6 7 6	- I -		82 2 ± 1.0				96 0 ± 10.0
Prov GS Kank # recs		3 Sensitive 4	4 Secure 1	3 Sensitive 4	3 Sensitive 6	3 Sensitive 14	4 Secure 100	Secure	May Be At Risk		3 Sensitive 8	2 May Be At Risk 6		Sensitive	Sensitive	Secure	Sensitive		3 Sensitive 5		3 Sensitive	Sensitive	Sensitive	Sensitive		Sensitive	Sensitive		Sensitive	3 Sensitive 15 2 Mov Do At Dick 25	3 Sensitive 3	May Be At Risk	Sensitive	May Be At Risk	3 Sensitive 3	Sensitive	Sensitive	Sensitive		Sensitive		Sensitive	Sensitive	3 Sensitive 12 2 Mav Re At Risk 13			3 Sensitive 2
	S2 S2	25	S2	S2	S2	S2	S	20 20	S2	č	S2	S2	S2	S2	S2	S2	S2 S2	22	26 25	5	22	S2	S2 50 50	22	25	20 20	S2	S2	S2	52 53	25 S2	S2	S2	S2 52	26 25	S2	S2	S2	S2 52	26 25	20	92	S2	S2 S2	1 8	22	S2
	Knotted Pearlwort	Long-leaved starwort	Frankton's Saltbush	Red Goosefoot	Disguised St. John's-wort	Orange-fruited Tinker's	Nannyharry	Northern Arrow-Wood	Elegant Milk-vetch	, i	Field Locoweed	Bur Oak	Narrow-Leaved Gentian	Low Water Milfoil	Marsh Mermaidweed	American False Pennyroyal	Red-disk Yellow Pond-lily	one-flowered broomrape	Fririged Milkwort Seneca Snakeroot		Long-root Smartweed	Carey's Smartweed	Horn-leaved Riverweed	Cut-leaved Anemone	Kound-lobed Hepatica Vellow Water Buttercup	Rough Hawthorn	Fleshv Hawthorn	Common Buttonbush	Sage Willow	Nova Scotia Agalinis Bond's Evericet	Lance-leaved Figwort	Eastern Leatherwood	American Lopseed	White Vervain	new Erigiariu violet Fastern Sklink Cabbade	Limestone Meadow Sedge	Northern Bog Sedge	Pubescent Sedge	Livid Sedge	Prairia Sadra	Narrow-leaved Beaked	Sedge	Saltmarsh Sedge	Longbeak Sedge Snarse-Flowered Sedge			Awned Flatsedge
	Sagina nodosa ssp. borealis Stollaria landifolia	Stellara longirolla	Atripiex giabriuscula var. franktonii	Oxybasis rubra	Hypericum x dissimulatum	Triosteum aurantiacum	Vihumum lentado	Viburnum recoonitum	Astragalus eucosmus	Oxvtropis campestris var.	johannensis	Quercus macrocarpa	Gentiana linearis	Myriophyllum humile	Proserpinaca palustris	Hedeoma pulegioides	Nuphar x rubrodisca	Apnyllon unifiorum	Polygaloides pauciloila Polygala senega	Persicaria amphibia var.	emersa	Persicaria careyi	Podostemum ceratophyllum	Anemone multinda	Hepatica americana Raminculus flabellaris	Crataeous scabrida	Crataequs succulenta	Cephalanthus occidentalis	Salix candida	Agalinis neoscotica	Scrophularia lanceolata	Dirca palustris	Phryma leptostachya	Verbena urticifolia	Viola Ilovae-arigirae Symplocamus foeticlus	Carex granularis	Carex gynocrates	Carex hirtifolia	Carex livida	Carex prainaginea Carex prairea		Carex rostrata	Carex salina	Carex sprengelli Carex tenuiflora	Carex albicans var.	emmonsii	Cyperus squarrosus
Group	۹. מ	r	д.	٩	٩	д	٩	- 0	. െ	1	٩.	۵.	д.	۵.	۵.	۵.	ር በ	ב נ	۲ ۵		r	<u>م</u> ا	ם מ	ר נ	ב ם	_ @	. െ	٩.	۵.	L 0	- 0	с.	٩	۵. ۵	- 0	. െ	٩	٩	۵. ۵	۲ ۵	- (	r	۵.	ב ם		L	٩.

22
of
16
Page

	Common Name Wild Leek	COSEWIC	SARA	Prov Legal Prot		2 May Be At Risk	# Lecs	Distance (km) 97 0 ± 1.0	Prov NB
Thread-Like Naiad	ke Naiad				S2	3 Sensitive	80	4.3 ± 0.0	8 g
Calypso					S2	2 May Be At Risk	ю	89 0 ± 0.0	NB
Long-bract	_ong-bracted Frog Orchid				S2	2 May Be At Risk	e	84.4 ± 5.0	BN
Small Yell	Small Yellow Lady's-Slipper				S2	2 May Be At Risk	9	27.7 ± 1.0	NB
Showy Orchis	chis 				S2		4 (	$96.4 \pm 1.0$	BB 2
Vallow Lac	Shining Ladies'- I resses Vallow I adiae'-traccae				22	3 Sensitive 2 May Ba At Pick	х о	63 0 ± 1.0 38 8 + 5 0	A N
Narrow-lea	Narrow-leaved Panic Grass				S2		000	$13.1 \pm 0.0$	n n N N N
Canada Wild Rye	ld Rye				S2	2 May Be At Risk	14	90 5 ± 1.0	NB
White Cut Grass	Grass				S2 S2		ц 13	87.6±10.0	89 a
Carraua recegrass Glaucous Blue Grass	regrass lue Grass				sz S2	3 Serislive 4 Secure	o ←	40.0 ± 0.0 84 0 ± 2.0	a a
Creeping Alkali Grass	lkali Grass				S2	3 Sensitive	15	2.7 ± 10.0	NB
Alaska Alkaligrass Little Bluestem	uligrass em				S2 S2	3 Sensitive 3 Sensitive	7	$215\pm0.0$ 822±0.0	NB NB NB
Eastern Wild Rice	ld Rice				S2		5	88.6±0.0	BN
Vasey's Pondweed	ndweed				S2	3 Sensitive	10	44 0 ± 0.0	BB
Maidenhair Spleenwort	Spleenwort				S2		0 ç	80 2 ± 0.0	8 N N
Virginia chain tern Alnine Cliff Fern	In tern Tern				22	3 Sensitive 3 Sensitive	<u>ה ו</u> מ	0.1 ± 8 66	n n
Low Spikemoss	0SS				S2		94	58 2 ± 0.0	BB
eastern poison ivy	in ivy				S2?	3 Sensitive	9	94 3±0.0	NB
New York Aster	er				S2?	5 Undetermined	6	24 8 ± 0.0	NB
Common Hop	0				S27	3 Sensitive	ю	92 0 ± 0.0	BN
arching dewberry	irry				S2?		~ ~	$63 3 \pm 1.0$	BB :
Blunt-leaved Bedstraw Bavberry Willow	Bedstraw ow				52? S27	4 Secure 3 Sensitive	- «	97 0 ± 1.0 23 2 + 0 0	n n
Estuarine Sedge	dge				S2?	3 Sensitive	94	7.4 ± 10.0	2 82
Fragrant Green Orchid	en Orchid				S2?		5	$318 \pm 1.0$	BB
Tall Goldenrod Northern Water-starwort	id ier-starwort				S2S3 S2S3	4 Secure 4 Secure	υ c	50 9 ± 0.0 17 4 + 0 0	a n N N
Swamp Fly Honeysuckle	oneysuckle				S2S3		42	$24.7 \pm 0.0$	BB
American Waterwort	aterwort				S2S3	3 Sensitive	e	31 3 ± 0.0	8 Z Z
Branched Bartonia	Irtonia				S2S3	3 Sensitive	18	50 0 ± 1.0	NB
Herb Robert					S2S3	4 Secure	90	$9.9 \pm 5.0$	8 Z
Purple-veined Willow	Angean water Miliou Purnle-veined Willowherb				5253 S753	4 Secure 3 Sensitive	59	/ 5.4 ± 0.0 47 3 + 1 0	a a
Seabeach Dock	ock				S2S3		<u>ى</u> .	$27 2 \pm 0.0$	R B
Western Dock	÷.				S2S3		- ۱	88.7 ± 1.0	BB NB
Pennsylvania Black Labrador Bedstraw	Pennsylvania Blackberry Labrador Bedstraw				S2S3 S2S3	4 Secure 3 Sensitive	7 27	$8.5 \pm 3.0$ 7.3 ± 0.0	n n N n
Swamp Valerian	lerian				S2S3		14	$12 8 \pm 1.0$	BN
Lesser Brown Sec Small-Head Rush	Lesser Brown Sedge Small-Head Rush				S2S3 S2S3	4 Secure 3 Sensitive	~ ~	69.4 ± 10.0 93.7 + 0.0	B B
Spotted Coralroot	alroot				S2S3	3 Sensitive	9	5.1 ± 0.0	NB
Spotted Coralroot	alroot				S2S3	3 Sensitive	~	96.2 + 1.0	NB

2
of
Ē
e 1
ğ
Ц

Prov	AN N	NB	NB	NB	NB	NB	NB	NB	NB	RB	NB	BB	NB			NB	NB	BN	NB	NB	BR	NB	NB	NB	BB 2		a a	BB		NB	NB	BR	NB	BB	NB ND	a a	NB	NB	NB	BN D	N U N	a a	n an N a	NB	NB	BB	BN 2		n n Z
Distance (km)	3/ 9±0.0	$2.5 \pm 0.0$	$115 \pm 1.0$	84 0 ± 2.0	24.6±0.0	3.5 ± 1.0	24.1 ± 0.0	39.1 ± 1.0	74.6±0.0	60.4 ± 0.0	$590 \pm 0.0$	76 2 ± 1.0	85.4 ± 1.0	00+79	0.1 ± 0.0 33 4 + 0 0	88 0 ± 1.0	83.4 ± 0.0	86 0 ± 0.0	10 9 ± 0.0	12 7 + 0 0	$10.4 \pm 5.0$	$13\ 2\pm0.0$	$60 0 \pm 0.0$	12 5 ± 0.0	$609 \pm 0.0$	19.4 ± 1.0	12.6±0.0 44+00		83.1 ± 0.0	24 8 ± 0.0	$9.6 \pm 1.0$	29.6±0.0	73 2 ± 0.0	29.1 ± 0.0	$612 \pm 0.0$	32.4 ± 0.0 12.1 + 0.0	84 0 ± 0.0	53 0 ± 0.0	23 9 ± 0.0	80.4 ± 0.0	1/.1±0.0 12 0±00	16 9 ± 0.0	$10.9 \pm 1.0$	$63.7 \pm 0.0$	53 5 ± 0.0	$13\ 2\pm0.0$	919±0.0	14 8 ± 0.0	9.3 ± 1.0 5.4 ± 0.0
# recs	ת פ	13	13	9	12	10	-	9	4	7	7	35	14	ç	2 <del>2</del> 2		12	16	18	378	9	12	с	193	7	37	20 20	} -	4	10	4	- 61	7	o (	N 0	o 12	ъ	e	23	27	- 5	13	24	80	-	18	1 5	207	7 9
Prov GS Rank	3 Sensitive	3 Sensitive	4 Secure	3 Sensitive		3 Sensitive			3 Sensitive	4 Secure	4 Secure	4 Secure	4 Secure	2 Consisting		5 Undetermined	4 Secure	4 Secure	4 Secure	4 Secure	4 Secure	3 Sensitive	4 Secure	3 Sensitive	4 Secure	4 Secure	4 Secure 4 Secure		4 Secure	4 Secure	4 Secure	4 Secure	4 Secure	4 Secure	3 Sensitive	4 Secure	4 Secure	4 Secure			4 Secure	4 Secure 4 Secure	4 Secure	4 Secure	4 Secure	4 Secure	4 Secure		4 Secure 4 Secure
Prov Rarity Rank	5253	S2S3	S2S3	S2S3	S2S3	S2S3	S2S3	S2S3	S3	S3	S3	S3	S3	53	8 88	S3	S3	S3	S3	S3	S SS	S3	S3	S3	S3	22.5	S S	8	S.S	S3	S3	S3	S3	S3	S3	8 88	S3	S3	S3	S S	55 57	ი ი ი ი	S SS	S3	S3	S3	S S	3	ດີ
Prov Legal Prot																																																	
SARA																																																	
COSEWIC																																																	
Common Name	Auricied I wayblade	Nodding Ladies'-Tresses	Tufted Love Grass	Thread-leaved Pondweed	White-stemmed Pondweed	Acadian Quillwort	Swamp Moonwort	Northern Adder's-tongue	Dwarf Ginseng	Tall Wormwood	Hvssop-leaved Fleabane	Glaucous Rattlesnakeroot	Lake Huron Tansv	Borool Actor	Bord Birch	Tower Mustard	Cream-flowered Rockcress	Large Toothwort	American Water Awlwort	Cardinal Flower	Saltmarsh Starwort	Prickly Hornwort	Woolly Beach-heath	Silky Dogwood	Water Pygmyweed	Roseroot	Ulicn Stonecrop Small Waterwort		Alpine Milk-Vetch	Northern Gentian	Bicknell's Crane's-bill	Farwell's Water Milfoil	Variable-leaved Water Milfoil	Whorled Water Milfoil	Canada Germander Smoo b Lodgo No#Io	Little Floating Bladderwort	Small Yellow Pond-lily	Hornemann's Willowherb	Downy Willowherb	Blood Milkwort	Halberd-leaved Learthumb Dotted Smartweed	Uottea Smartweea Climbina False Buckwheat	American Shoreweed	Mistassini Primrose	Lesser Pyrola	Purple Clematis	Gmelin's Water Buttercup	Consta Service hour	Canada Serviceberry Swamo Pose
Scientific Name	Neottia auriculata	Spiranthes cernua	Eragrostis pectinacea	Stuckenia filiformis	Potamogeton praelongus	Isoetes acadiensis	Botrychium tenebrosum	Ophioglossum pusillum	Panax trifolius	Artemisia campestris ssp. caudata	Eriaeron hvssopifolius	Nabalus racemosus	Tanacetum bipinnatum ssp.	nuronense Svæshvetvehver herede	oympiryourcriain borearc Betula pumila	Turritis glabra	Arabis pycnocarpa	Cardamine maxima	Subularia aquatica ssp. amaricana	unchoana Lobelia cardinalis	Stellaria humifusa	Ceratophyllum echinatum	Hudsonia tomentosa	Cornus obliqua	Crassula aquatica	Rhoalola rosea	Pentnorum seaolaes Elatine minima	Astragalus alpinus var.	brunetianus	Gentianella amarella ssp. scrite	acuta Geranium bicknellii	Myriophyllum farwellii	Myriophyllum heterophyllum	Myriophyllum verticillatum	Teucrium canadense	otacriyo riispiua Utricularia radiata	Nuphar microphylla	Epilobium hornemannii	Epilobium strictum	Polygala sanguinea	Persicaria aritolia Dersicaria nunctata	Fersicaria punctata Fallopia scandens	Littorella americana	Primula mistassinica	Pyrola minor	Clematis occidentalis	Ranunculus gmelinii	I nalictrum conine Amolosopios conodosoio	Amelanchier canadensis
roup	-			-			۵			۵.	۵.		۵.			. Ф.	-	۵	<u>د</u>		. െ						ים		r	٩	۵.											r a							

2
f 2
of
18
Page

And solution         State sector         State         State <th></th> <th></th> <th>COJEMIC JANA</th> <th>I LOV IXALILY IXALIN</th> <th>FIUV GO NAIIN</th> <th>50014</th> <th>LING AND</th> <th>2</th>			COJEMIC JANA	I LOV IXALILY IXALIN	FIUV GO NAIIN	50014	LING AND	2
Monterni Backtime         53         3 Sensure         5           Standar Villow         53         4 Sensure         5           Standar Villow         53         4 Sensure         1           Nomerin Clustowed         53         4 Sensure         1           N	Rubus occidentalis	Black Raspberry		S3	4 Secure	19	$51.1 \pm 0.0$	BB
Biol Willow         Simolic Millow         Simolic Milow         Simolic Millow         Simolic Mil	Galium boreale	Northern Bedstraw		S3	4 Secure	5	$59.1 \pm 0.0$	Ë
300 Willow         300 Wil	Salix nigra	Black Willow		S3	3 Sensitive	14	$67.4 \pm 0.0$	BN
2         Sindhar (Mindows)         Sindhar (Mindows)         Sindhar (Mindows)         Sindhar (Mindows)           2         Sindhar (Mindows)         Sindha	Salix pedicellaris	Bog Willow		S3	4 Secure	33	$7.4 \pm 5.0$	Z
Terri Classic/Formastis         Simplify         4 Secure         1           Simplify         Classic/Formastis         Simplify         4 Secure         1           Simplify         Classic/Formastis         Simplify         4 Secure         1           Simplify         Classic/Formastis         Simplify         4 Secure         1           Notify         Classic/Formastis         Simplify         Simplify         1           Notify         Classic/Formastis         Simplify         Simplify	Salix interior	Sandbar Willow		S3	4 Secure	22	919+10	Ż
Smither Merion         5	Parnassia dlauca	Fan Grase-of-Darnassiis		23		<del>-</del>	82 0 + 10 0	Ż
3         Sundrivation         Simple According         Si				8.6		- ;	10 6 4 5 0.0	2
an antisplicit Falschelle         an antisplicit Falschelle         an antisplicit Falschelle         before           Nethen Rolation				200		2 6		z
Norter         Devided (Teameed Clearmeed Clearmeed Vision Nortern Disy Viciet         S         4 Secure         9           Nortern Disy Viciet         Nortern Disy Viciet         S         4 Secure         9           Nortern Disy Viciet         Steps         S         4 Secure         9           Nortern Disy Viciet         Steps         Secure         9           Nortern Disy Viciet         Steps         Secure         19           Nortern Disy Viciet         Steps         Secure         19           Nortern Disy Viciet         Steps         Secure         19           Nortern Disy Secie         Steps         Secure         19           Nortern Sine Secie         Steps         Secure         19           Nortern Sine Secie         Steps         Secure         19           Nortern Sine Secie         Stecure         10	boenmena cylinanca	Small-spike False-nettle		53	3 Sensitive	130	12.6 ± 0.0	Z
Nordiert         S         4 Secure         3           Nordient         Sound         4 Secure         1           Handle Sodge         Sound         4 Secure         1           Handle Sodge         Sound         1         4 Secure         1           Handle Sodge         Sound         1         4 Secure         1           Field Sodge         Sound         5         5         5         5           Field Sodge         Sound         5         5         5         5         5           Sound	Pilea pumila	Dwarf Clearweed		S3	4 Secure	თ	$855 \pm 5.0$	z
Number Claimed Sodge         4 Secure         2           Number Claimed Sodge         4 Secure         1           Halling Setige         4 Secure         1           Canadial Sodge         3 Secure         1           Canadia Sodge         3 Secure         1           Number Sodge         3 Secure         3           Secure	Viola adunca	Hooked Violet		S3	4 Secure	c.	197+10	ЯN
Nonterim Cardination Service         25         250000         250000           Nonterim Service         25         250000         2500000           Nonterim Service	Viiola nanhronhulla	Northern Bod Violet		22	A Cocirco	• a		Z
Montenti colge         33         4 Secure         12           Cresping Sedge         53         4 Secure         13           Field Sedge         53         4 Secure         13           Field Sedge         54         4 Secure         13           Field Sedge         54         55         4 Secure         14           Field Sedge         56         33         4 Secure         14           Montent's Sedge         56         33         4 Secure         14           Montent's Sedge         56         33         4 Secure         14           Montent's Sedge         56         33         4 Secure         14           Notation's Sedge         56         35         4 Secure         14           Notation's Sedge         56         53         4 Secure         14           Notation's Sedge         56         53         4 Secure         14           Notation's Sedge         56						с ;		23
Full         Sector         2           Full         Sector         2           Full         Sector         2           Crearing Sector         Sector         2           Neckace Sector         S         4 Secure         1           Sector         S         4 Secure         1           Sector         S         4 Secure	Carex arcta	Northern Clustered Sedge		S.3	4 Secure	21	$319 \pm 0.0$	Z
Field Sedge         4 Secure         10           Field Sedge         53         4 Secure         11           Field Sedge         54         4 Secure         11           Field Sedge         54         55         4 Secure         11           Field Sedge         54         55         4 Secure         11           Field Sedge         55         55         55         55         55           Status In Secies         55         55         55         55         55           Status In Secies         55         55         4 Secure         51           Status In Secies         55         5	Carex capillaris	Hairlike Sedge		S3	4 Secure	2	$84.0 \pm 2.0$	z
Tend Solge         3         4 Sector         1           Tend Solge         3         4 Sector         1           Catalant Solge         3         4 Sector         1           Hop Solge         3         4 Sector         1           Hop Solge         3         4 Sector         1           Hop Solge         3         4 Sector         1           Norwis Solge         3         4 Sector         1           Revise Solge         3         4 Sector         1           Stathul Solge         3         4 Sector         1	Carex chordorrhiza	Creening Sedge		S3	4 Secure	10	326+00	Z
Constances     5     5     5     5       Constances     5     5     5     5       Hayten's Sedge     5     5     5     5       Nichtars Shelp     Fayten's Sedge     5     5     5       Nichtars Shelp     5     5     5     5       Status Shelp     5     5     5     5       Status Shelp     5     5     5 <t< td=""><td>Carex consides</td><td></td><td></td><td>200</td><td></td><td>2 7</td><td>56410</td><td>: 2</td></t<>	Carex consides			200		2 7	56410	: 2
Caracteris Sedge     53     3 Secure     1       Hoy Sedge     Hoy Sedge     53     3 Secure     1       Hoy Sedge     Hoy Sedge     53     4 Secure     1       Hoy Sedge     Hoy Sedge     53     4 Secure     1       Hoy Sedge     Sedge     53     4 Secure     1       Hoy Sedge     Sedge     53     4 Secure     1       Nethands Sedge     53     4 Secure     1       Status Sedge     53     53     4 Secure     1       Status Sedge     53     53     4 Secure     1       Status Sedge     53     53     4 Secure     1       Status Sedge     54     53     53     53						± ;		<u> </u>
Garber's Sedge     33     3 Sensitive     1       Hayden's Sedge     4 Secure     51       Michard's Sedge     53     4 Secure     51       Michard's Sedge     53     4 Secure     51       Roy Sedge     53     4 Secure     51       Tucker Sedge     53     4 Secure     51       Witgant's Sedge     53     4 Secure     51       Settors Back     53     5     5     5       Settors Back     53     5     5     5       Settors Back     53     5     5     5       Settors Back     5     5     5     5	Carex exilis	Coastal Sedge		53		<u>م.</u>	43 Z ± 0.0	2
Haydra's Sedge     Haydra's Sedge     13       Haydra's Sedge     S3     4 Secure     14       Non-Named's Side     S3     4 Secure     14       Rony Sedge     S3     4 Secure     24       Starbus Biak Sedge     S3     4 Secure     25       Starbus Biak Sedge     S3     4 Secure     26       Rony Sedge     S3     4 Secure     27       Rong Matted Spikensh     S3     4 Secure     37       Rong Matted Spikensh     Sanathe     35     3 Senath	Carex garberi	Garber's Sedge		S3		-	$62 8 \pm 1.0$	2
Hor Sedge     45 Sedge       Hor Sedge     55 Sedge       Nextlace Splite Sedge     55 Sedge       Tender Sedge     55 Sedge       Nextlace Splite Sedge     55 Sedge       Tender Sedge     55 Sedge       Stream is Sedge     55 Secure       Stream is Secure     55 Secure <td>Carex havdenii</td> <td>Havden's Sedde</td> <td></td> <td>S3</td> <td></td> <td>13</td> <td>148+10</td> <td>2</td>	Carex havdenii	Havden's Sedde		S3		13	148+10	2
montanework     montanework     montanework     montanework     montanework       montanex     Sadge     Sadge     Sadge     Sadge       montanex     Sadge     Sadge     Sadge     Sature     Sature       montanex     Sadge     Sature     Sature     Sature     Sature       montanex     Sature     Sature     Sature     Sature     Sature       montanex     Sature     Sature     Sature     Sature     Sature       Satury     Sadge     Sature     Sature     Sature     Sature       Satury     Sadge     Sature     Sature     Sature     Sature       Satury     Sadge     Sature     Sature     Sature     Sature       Sature     Sature     Sature     Sature     Sature     Sature       Mater     Deterring     Veloce     Sature     Sature     Sature       Sature     Sature     Sature     Sature     Sature     Sature       Mater     Sature     Sature     Sature     Sature     Sature       Sature     Sature     Sature     Sature     Sature     Sature       Sature     Sature     Sature     Sature     Sature     Sature       Sature <td< td=""><td></td><td></td><td></td><td></td><td></td><td>2</td><td></td><td></td></td<>						2		
michaes Splis Sedge     33     4 Secure     54       Revs Sedge     33     4 Secure     54       Stations Back Sedge     33     4 Secure     54       Revs Monserd Spleentsh     33     4 Secure     57       Revs Monserd Spleentsh     33     4 Secure     57       Revs Bulush     33     3 Secure     54       Revs Bulush     33     3 Secure     57       Revs Bulush     33     3 Secure     57 <t< td=""><td>Carex Iupulina</td><td>Hop Sedge</td><td></td><td>0.0</td><td>4 Secure</td><td>0</td><td>12.0 ± 0.0</td><td>Z</td></t<>	Carex Iupulina	Hop Sedge		0.0	4 Secure	0	12.0 ± 0.0	Z
In besidise Stiles Sedge         S3         4 Secure         15           Tender Sedge         S3         4 Secure         15           Tender Sedge         S3         4 Secure         15           Tender Sedge         S3         4 Secure         16           Tender Sedge         S3         4 Secure         16           Tender Sedge         S3         4 Secure         17           Weremans Sedge         S3         4 Secure         16           Verkemans Sedge         S3         4 Secure         17           Sathous Steps         Sathous Steps         S3         4 Secure         16           Sathous Steps         Sathous Steps         S3         4 Secure         17           Mate States         Sathous Steps         S3         4 Secure         16           Mate States         Sathous Steps         Sathous	Carex michauxiana	Michaux's Sedge		S3	4 Secure	54	$5.3 \pm 0.0$	z
Row Sedge     45eure     11       Tarver Sodge     33     45eure     12       Tarver Sodge     33     45eure     24       Tarver Sodge     33     45eure     24       Sheath Sodge     33     45eure     24       Sheath Sodge     33     45eure     26       Sheath Sodge     33     45eure     26       Subous Black Sodge     33     45eure     26       Ret Bultush     53     45eure     31       Brand Diskeush     53     45eure     31       Brand Diskeush     53     45eure     31       Brand Ducked     53     45eure     31       Brand Ducked     53     45eure     31       Brand Ducked     53     45eure     32       Brand Ducked     53     45eure     32       Brand Ducked     53     45eure     32       Brand Ducked     53     45eure	Carex ormostachva	Necklace Spike Sedge		S3		9	$33.1 \pm 0.0$	Z
Trady reside     53     4 Secure     51       Trady reside     53     4 Secure     51       Nethand Sedge     53     3 Sensitive     24       Status Sedge     53     3 Secure     55       Status Sedge     53     3 Secure     55       Status Sedge     53     3 Secure     55       Status Sedge     53     4 Secure     61       Refact     54     55     55     55     55       Refact     54     55     55     55     55       Refact     54     55     55     55     55       Refact     54     55     55     55	Carev meas	Docy Codao		22	A Secure	Ť	87 F ± 1 0	Z
Interformands         Standards         Sector         10           National Sedge         Standards         Sector         10           National Sedge         Standards         Sector         10           National Sedge         Standards         Sector         10           Standards         Sector         10         Sensitive         10           National Sedge         Standards         Sector         10         Sensitive         10           Standards         Sector         Sensitive         10         Sensitive         10         Sensitive         10           Standards         Toolhed Falsedge         SS         4 Secure         3         4 Secure         3           Mated Sixtersh         Sixter Subrus Subrush         SS         4 Secure         3         3           Mated Sixtersh         Subrush         SS         4 Secure         3         3           Mated Sixtersh         Subrush         SS         4 Secure         3         3           Mated Sixtersh         Standards         Standards         3         3         3         3           Mated Sixtersh         Sixtor         SS         4 Secure         3         3         3						= !		<u> </u>
Turkerman's Sedge     S3     Secure     24       Viegand's Sedge     Sadge     S3     Secure     24       Viegand's Sedge     S3     Secure     24       Statuty Sedge     Sadge     S3     Secure     26       Survis     Peremial Yellow Musedge     S3     4 Secure     26       Satorus Black Sedge     S3     4 Secure     37       Satorus Black Sedge     S3     4 Secure     37       Satorus Black Sedge     S3     4 Secure     37       Satifies     Fewnland Spikerush     S3     4 Secure     37       Satifies     Torny's Bulush     S3     4 Secure     37       Sicky False-Asphode     Sicky False-Asphode     S3     4 Secure     31       Sicky False-Asphode     S3     4 Secure     32       Sicky False-Asphode     S3     4 Secure     31       Sicky False-Asphode     S3     4 Secure     31       Sicky False-Asphode     S3     4 Secure     31       Sicky False-Asphode </td <td>Carex tenera</td> <td>I ender Sedge</td> <td></td> <td>53</td> <td>4 Secure</td> <td>c l</td> <td>9.U ± 1.U</td> <td>Z</td>	Carex tenera	I ender Sedge		53	4 Secure	c l	9.U ± 1.U	Z
Stantistic Sedge         S3         Sanstitive         10           Wiegand's Sedge         S3         4 Secure         23           Extan'y Sedge         S3         4 Secure         3           Extany Sedge         S3         4 Secure         3           Ban         Matel Spikerush         S3         4 Secure         3           Ban         Fewind Spikerush         S3         4 Secure         3           Ban         Fewind Spikerush         S3         4 Secure         3           Batik         Reve Bulush         S3         4 Secure         3           Batik         Reve Bulush         S3         4 Secure         3           Batik         Cinnon's Bulush         S3         4 Secure         3           Batik         Cinnon's Bulush         S3         4 Secure         3           Batik         Revel Puller         S3         4 Secure         3           Batik         Revel Puller<	Carex tuckermanii	Tuckerman's Sedge		S3	4 Secure	24	$12.6 \pm 0.0$	2
Wiegand's Sedge     Sedge     Secure     5       Wiegand's Sedge     Sabous Black Sedge     Signed Sedge     Secure     6       Statut     Perennial Y ellow Musedge     Signed Sedge     Secure     6       Scatorus Black Sedge     Signed Splerush     Signed Splerush     Signed Splerush     5       Oran Markush     Fewnhal Y ellow Musedge     Signed Splerush     Signed Splerush     5       Öran Markush     Signed Splerush     Signed Splerush     Signed Splerush     5       Öran Markush     Signed Splerush     Signed Splerush     Signed Splerush     5       Öran Markush     Signed Splerush     Signed Splerush     Signed Splerush     5       Öran Kunhon     Clinton's Clubrush     Signed Splerush     Signed Splerush     5       Öran Kunhon     Clinton's Clubrush     Signed Splerush     Signed Splerush     5       Öran Lardy-Siliper     Signed Purple Finged Orchid     Signed Purple Finged Orchid     Signed Purple Finged Orchid       Öran Lardy-Siliper     Signed Purple Finged Orchid     Signed Purple Finged Orchid     Signed Purple Finged Orchid       Öran Lardy-Siliper     Signed Purple Finged Orchid     Signed Purple Finged Orchid     Signed Purple Finged Orchid       Öran Lardy-Siliper     Signed Purple Finged Orchid     Signed Purple Finged Orchid     Signed Purple	Carex vacinata	Sheathed Sedue		S3		10	168+60	z
Kirk     Fermial Yelder     So     4 Secure     5       Kirk     Permial Yelder     Solde     5     4 Secure     5       Kirk     Permial Yelder     Solder     5     4 Secure     5       Matted Spikensh     Statistics     5     4 Secure     7       Matted Spikensh     Statistics     5     4 Secure     7       Matted Spikensh     S     4 Secure     7       Matted Spikensh     S     4 Secure     7       Matted Spikensh     S     4 Secure     7       Statistics     Clinned Beakush     S     4 Secure     7       Matted Spikensh     S     S     4 Secure     7       Statistics     S     3 Sensitive     10     5       Statistics     S     3 Sensitive     10       Statistics     S     3 Sensitive     10       Statistics     S     3 Sensitive     10       Statistics     S     S     Secure     10						0.0		. 2
Estantous Black Sedge     53     4 Secure     6       Sver.     Perennial Yellow Nutsedge     53     4 Secure     6       Star     Perennial Yellow Nutsedge     53     4 Secure     7       Star     Matted Spikeursh     53     4 Secure     3       Star     Matted Spikeursh     53     4 Secure     3       Star     Matted Spikeursh     53     4 Secure     3       Star     Dictored Flatsedge     53     4 Secure     3       Star     Dictored Spikeursh     53     4 Secure     16       Smalt-headed Beakrash     53     4 Secure     16       Star     Dictored Science     53     4 Secure     16       Star     Dictored Spikeursh     53     4 Secure     16       Star     Dictored Science	Carex wegarian			20		22	20 Z I U.U	Z
Sver.       Seabrous Black Sedge       3         Sver.       Todnad Flatsedge       3         Todnad Flatsedge       3       4 Secure       1         Affer Flatsedge       3       4 Secure       1         Affer Flatsedge       3       4 Secure       1         Affer Flatsedge       53       4 Secure       1         Affer Flatsedge       53       4 Secure       1         Affer Flatse       Ferninal Yellowsh       53       4 Secure       1         Affer Flatse       Brown Beakrush       53       4 Secure       1         Affer Flatse       Brown Beakrush       53       4 Secure       1         Affer Flatse       Brown Beakrush       53       4 Secure       1         Affer Renter       53       3 Sensitive       16       1	Carex recta	Estuary Sedge		S.3	4 Secure	9	$7.4 \pm 0.0$	Z
Toothed Flatsedge         33         4 Secure         35           Svert.         Perennial Yellow Nutsedge         33         4 Secure         31           Affa         Faultow Nutsedge         33         4 Secure         10           Affa         Faultowered Spikerush         33         4 Secure         17           Affa         Small-Iheaded Bekrush         53         4 Secure         17           affis         Small-Iheaded Bekrush         53         4 Secure         17           affis         Small-Iheaded Bekrush         53         4 Secure         17           affis         River Burush         53         4 Secure         16           Torney S Burush         53         5 Senst	Carex atratiformis	Scabrous Black Sedge		S3	4 Secure	-	$84.0 \pm 0.0$	z
Sver.       Freeminis Velow Nutsedge       3         Bind       Tereminis Velow Nutsedge       3         Bind       Few-flowered Spikerush       3         Bind       Few-flowered Spikerush       3         Bindita       Few-flowered Spikerush       3         Bindita       Few-flowered Spikerush       3         Bindita       Few-flowered Spikerush       3         Brown Bakrush       5       4         Brown Bakrush       5       4         Brown Bakrush       5       4         Brown Bakrush       5       4         Brown Scubrush       5       4         Rown Subursh       5       4         Rown Subursh       5       4         Rown Subursh       5       5         Rown Subursh       5       5         Star Duckweed       5 <td>Cynerus dentatus</td> <td>Toothed Flatsedge</td> <td></td> <td>S3</td> <td>4 Secure</td> <td>35</td> <td>125+00</td> <td>Z</td>	Cynerus dentatus	Toothed Flatsedge		S3	4 Secure	35	125+00	Z
Marted Spikerush     4 Secure     10       Marted Spikerush     33     4 Secure     3       Marted Spikerush     53     4 Secure     16       Park     Torreys Bulrush     53     4 Secure     16       River Bultush     53     4 Secure     16       Torreys Bultush     53     4 Secure     16       River Bultush     53     53     55     55       River Bultush     53     55     55     55 </td <td></td> <td></td> <td></td> <td>0</td> <td>0000</td> <td>8</td> <td>2.24</td> <td>2</td>				0	0000	8	2.24	2
file     Matted Spikensh     3       filiate     Small-bracked Beakrush     3       filiation     Culmon's Culturah     3       filiation     Torrey's Bultush     3       filiation     Torrey's Bultush     3       filiation     Torrey's Bultush     3       filiation     Torrey's Bultush     3       filiation     Star Duckweed     3       Star Duckweed     3     4       for yes bultush     3     4       filiation     Star Duckweed     3       filiation     Star Duckweed     3       filiation     Star Duckweed     18       filiation     Star Duckweed     18       filiation     Star Duckweed     18       filiation     Star Duckweed     18       filiation     Lorest Starte     18       filiation     Lorest Starte     18       filiation     Lorest Starte     28       filiation     Lorest Starte     28   <	Cyperus escureritus var.	Perennial Yellow Nutsedge		S3	4 Secure	10	$90.3 \pm 1.0$	Z
dia         Matted Spikensh         4 Secure         3           dir         Fewflowred Spikensh         53         4 Secure         3           affat         Fewflowred Spikensh         53         4 Secure         3           affat         Rown Beakrush         53         4 Secure         3           affat         Rown Beakrush         53         4 Secure         3           affat         River Bulnush         53         4 Secure         3           revi         Torrev's Bulnush         53         4 Secure         3           revisit         Endoptik         Write Fringed Orchid         53         3 Sensitive         2           figutik         Unded Gume         Sized Gume         3         3 Sensitive         2           figotik         Unded Stass         Unded Gume         53         4 Secure         16	leptostachyus			)	0	2		
fora         Few-flowered Spikerush         S3         4 Secure         3           reidiata         Small-waded Beakrush         S3         4 Secure         7           nii         Clinton's Clubrush         S3         4 Secure         7           nii         Clinton's Clubrush         S3         4 Secure         7           ravin Beakrush         S3         4 Secure         7           ravin Sultush         S3         4 Secure         7           ravin Sultush         S3         4 Secure         7           Revolutish         S3         4 Secure         7           Revolutish         S3         4 Secure         7           Revolutish         S3         4 Secure         7           Star Duckweld         Dockel         S3         4 Secure         7           Revolutish         S3         Siteky False-Asphodel         3         3           Revolution         Siteky False-Asphodel         3         3         5           Revolution         Vinite Fringed Orchid         Non-Large Propertion         3         3           Nitite Fringed Orchid         Winite Fringed Orchid         S3         4         5           Revolution	Eleocharis intermedia	Matted Spikerush		S3	4 Secure	ო	$28.9 \pm 0.0$	Z
Anis     Smarthmaded Beaktush     33     4 Secure     7       Anii     Clinton's Cubrush     33     4 Secure     7       Anii     Clinton's Cubrush     33     4 Secure     7       Anii     Clinton's Cubrush     33     4 Secure     7       Anii     Torrey's Bultush     53     4 Secure     7       Teyr     Star Duckweed     53     4 Secure     7       Sitar Duckweed     53     3 Sensitive     16       Roud Gluned Brone     7     3 Sensitive     16       Roud Gluned Brone     53     3 Secure     16       Roud Gluned Brone     53     3 Secure     16       Roud Gluned Brone     53     3 Secure     16       Roud Gluned Brone     53     4 Secure     16       Roud Gluned Bro	Electric animal officers	Four floword Children			1 Cooling			2
initiality     Simily headed beakrush       initiality     Simily headed beakrush       initiality     Simily headed beakrush       initiality     Simily clinton's Clubrush       initiality     Clinton's Clubrush       initiality     Simon Sclubrush       revi     Torver Bulush       revi     Torver Bulush       revi     Simon Sclubrush       revi     Simon Sclubrush       revi     Simon Sclubrush       sinton Sclubrush     Simon Sclubrush       revi     Simon Sclubrush       sinton Sclubrush     Simon						ו כ		<u> </u>
a     Birown Beakrush     37       onfin     Clinon's Clubrush     33       revit     Torrey's Bulrush     33       revit     Torrey's Bulrush     33       revit     Torrey's Bulrush     33       revit     Torrey's Bulrush     33       Sitar Duckwed     53     4 Secure     14       Sitar Duckwed     53     4 Secure     16       Sitar Duckwed     53     3 Sensitive     29       rigotit     Large Punple Fringed Orchid     53     3 Sensitive     21       Road-Glumed Brome     53     3 Sensitive     21       Broad-Glumed Brome     53     3 Sensitive     29       Robiniz     Pinckering's Reed Grass     3     3 Sensitive     29       Broad-Glumed Brome     53     3 Sensitive     21       Broad-Glumed Brome     53     3 Sensitive     29       Robiniz     Nath Muhy     53     4 Secure     20       Robiniz     Nath Muhy     53     3 Secure	Knyncnospora capitellata	Small-headed Beakrush		53	4 Secure	-	64 U ± U.U	2
min     Clinton's Clubrush     23     4 Secure     14       rabilis     River Bulrush     23     3 Sensitive     16       ray     Tarky Surtush     23     4 Secure     16       ray     Star Duckwend     23     4 Secure     16       Star Duckwend     23     4 Secure     16       Star Duckwend     23     3 Sensitive     16       Star Duckwend     23     3 Sensitive     16       Star Duckwend     23     3 Sensitive     16       Starbuckwend     23     3 Sensitive     16       Robard Sumed Solumed Brome     23     3 Sensitive     16       Robard Solumed Brome     23     3 Sensitive     16       Robard Solumed Brome     33     3 Sensitive     17       Robard Solumed Brome     33     3 Sensitive     10       Robard Solumed Brome     33     3 Sensitive     10       Robard Solumed Brome     33     3 Sensitive     10       Robard Stared Stares     33     4 Secure     10       Robard Stared Stares     33     3 Sensitive     2       Stared Parked Stares     33     4 Secure     2       Robard Stares     33     3 Sensitive     3       Robard Stares     <	Rhynchospora fusca	Brown Beakrush		S3	4 Secure	37	$5.4 \pm 1.0$	z
<i>Tevis</i> River Bultush <i>Tevis</i> Bultush <i>Tevis</i> Bultush <i>Tevis</i> Bultush <i>Tevis</i> Bultush <i>Tevis</i> Bultush <i>Tevis</i> Bultush <i>Tevis</i> Bultush <i>Tevis</i> Bultush <i>Tevis</i> Bultush <i>Star Duckweed</i> <i>Star Star Star Star Star Star Star Star </i>	Trichonhorum clintonii	Clinton'e Clubruch		23	4 Secure	11	16 1 + 10 0	Z
riams       Traver burden       5         reyi       Toriver burden       5         reyi       Star Duckweed       5         istar Duckweed       5         star Duckweed       5         istar Duckweed       5         Story Lady-Siliper       5         Dora       Large Purple Fringed Orchid         Nhite Fringed Orchid       5         Bord-Glumed Brome       7         Broad-Glumed Brome       7         Broad-Glumed Brome       7         Starved Panic Grass       5         Starved Panic Grass       5         Mat Muhy       5         Mater Stargers       4         Northern Yellow-Eyed-Grass       5         Stornik       5         Stornik       5         Stornik       5         Storne       5         Storne       5         Storeare       5         Storne <td></td> <td></td> <td></td> <td>200</td> <td></td> <td><u>t</u> ;</td> <td></td> <td>2 2</td>				200		<u>t</u> ;		2 2
Terry's Bultush       Torrey's Bultush       S3       4 Secure       19         Star Duckweed       S3       4 Secure       19         Star Duckweed       S3       4 Secure       16         Story Lady-Slipper       Sisty Slipper       S3       4 Secure       5         rightits       Winte Fringed Orchid       S3       3 Sensitive       29         rightits       Winte Fringed Orchid       S3       3 Sensitive       29         Parad-Burned Fringed Orchid       S3       3 Sensitive       2         Parad-Burned Stranged Orchid       S3       3 Sensitive       2         Pringrin       Pickering's Reed Grass       3 Sensitive       2         Broad-Burned Strand Panic Grass       S3       4 Secure       104         Starved Panic Grass       S3       4 Secure       104         Starved Panic Grass       S3       4 Secure       2         Nuther Starved Panic Grass       S3       4 Secure       104         Starved Panic Grass       S3       4 Secure       2         Starved Panic Grass       S3       4 Secure       2         Starved Panic Grass       S3       4 Secure       3         Starved Panic Grass       S3	Bolboschoenus Tluviatilis	River Bulrush		53	3 Sensitive	16	/4.1 ± 1.0	Z
Star Duckweed       Star Duckweed       3         if Star Duckweed       Star Duckweed       3         if Sticky False-Asphodel       S3       4 Secure       5         Sticky False-Asphodel       S3       4 Secure       5         Sticky False-Asphodel       S3       4 Secure       6         Sticky False-Asphodel       S3       4 Secure       78         Dran Large Purple Fringed Orchid       S3       4 Secure       16         Drad Large Purple Fringed Orchid       S3       3 Sensitive       2         Broad-Glumed Brome       S3       3 Sensitive       3         Broad-Glumed Brome       S3       3 Sensitive       3         Broad-Glumed Brome       S3       4 Secure       104         Broad-Glumed Brome       S3       4 Secure       104         Broad-Glumed Brome       S3       4 Secure       2         Broad-Glumed Brome       S3       4 Secure       2         Broad-Glumed Brome       S3       4 Secure       36         Broad-Glumed Brome       S3       4 Secure       2         Broad-Glumed Brome       S3       4 Secure       2         Broad-Glumed Brome       S3       4 Secure       36	Schoenoplectus torreyi	Torrey's Bulrush		S3	4 Secure	19	$20.0 \pm 0.0$	2
Stick y False-Asphodel       5         Restrict and ye-slipper       5         Stick years-Asphodel       5         Stick years-Asphodel       5         Stick years-Asphodel       5         Showy Ladys-Slipper       18 <i>riglottis</i> Unesel's Twayblade <i>niglottis</i> White Fringed Orchid         Dora       Large Purple Fringed Orchid         Broad-Glumed Brome       53         Broad-Glumed Brome       53         Broad-Glumed Brome       53         Starved Panic Grass       3         Mat Muhy       53         Nat Muhy       53         Mat Muhy       53         Starved Panic Grass       4         Starved Panic Grass       3         Mat Muhy       53         Mat Muhy       53         Mat Muhy       53         Starved Panic Grass       4         Starved Panic Grass       4         Starved Panic Grass       5         Mat Muhy       53         Mat Muhy       53         Kater       53         Starved Panic Grass       4         Starved Panic Grass       5         Starved	l emna trisulca	Star Duckweed		S3	4 Secure	c.	93 9 + 1 0	2
right       Stansitive       3       3 Sensitive       3         right       Fringed Orchid       33       3 Sensitive       16         fightts       White Fringed Orchid       33       3 Sensitive       16         fightts       White Fringed Orchid       33       3 Sensitive       16         fight       Picerel       18       3 Sensitive       16         fight       Picerel       18       3 Sensitive       17         Broad-Glumed Brome       53       3 Sensitive       2         Broad-Glumed Brome       53       3 Sensitive       2         Broad-Glumed Brome       53       4 Secure       104         Broad-Glumed Brome       53       4 Secure       104         Statestatum       Starved Panic Grass       3       4 Secure       104         Statestatum       Starved Panic Grass       53       4 Secure       104         Statestatum       Statestatum	Triontho all tinoco	Cticky Ecleo Acabodol		500		) ц	0.1 + 1 00	. 2
in Showy Lady's-Slipper     3 Sensitive     29       inglottis     Ucesel's Twayblade     29       inglottis     White Fringed Orchid     53     4 Secure     16       inglottis     Unseel's Twayblade     53     4 Secure     16       inglottis     Unseel's Twayblade     53     4 Secure     16       inglottis     Rioad-Glumed Brome     53     3 Sensitive     2       Broad-Glumed Brome     Sa     3 Sensitive     2       auperatum     Starved Parine     53     4 Secure     104       Starved Paris     Starved Parine Grass     53     4 Secure     104       auperatum     Starved Parine Grass     53     4 Secure     2       auperatum     Starved Parine Grass     53     4 Secure     36       auperatum     Starved Parine Grass     53     4 Secure     6       auperatum     Starved Parine Grass     53     4 Secure     6       auperatum     Starved Parine Grass     53     4 Secure     6       autoriani     Richardson's Pondweed     53     4 Secure     6       adsonii     Richardson's Pondweed     53     4 Secure     6       adsonii     Northern Yelloweed     53     4 Secure     75       <		ollony raise-Aspirouer		00	4 Secure	0	0.1 ± 1.00	2 :
Identifying     Loesel's Twayblade     18 <i>righottis</i> White Fringed Orchid     53     4 Secure     16       Iora     Large Urple Fringed Orchid     53     3 Sensitive     31       Broad-Burned Fringed Orchid     53     3 Sensitive     31       Broad-Burned Fringed Orchid     53     3 Sensitive     2       Broad-Burned Fringed Orchid     53     3 Sensitive     2       Broad-Burned Fanic Grass     53     4 Secure     104       Starved Panic Grass     53     4 Secure     104       Starved Panic Grass     53     4 Secure     104       Starved Panic Grass     53     4 Secure     104       Nater Stargrass     53     4 Secure     10       Stopilus     Blunt-leaved Pondweed     53     4 Secure     10       Northern Velow-Eyed-Grass     53     4 Secure     5       Sin     Northern Maidenhair Fern     53     4 Secure     5       Green Spleerwort     53     4 Secure     5     5       Green Spleerwort     53     4 Secure     5       Green Spleerwort     53     4 Secure     5       Green Spleerwort     53     4 Secure     5       Sistion     53     5     5     5	Cypripedium reginae	Showy Lady's-Slipper		S3	3 Sensitive	29	$24 9 \pm 0.0$	Z
riglottis     White Fringed Orchid     16       Ora     Large Purple Fringed Orchid     33       Broad-Glumed Brome     33       Sansitive     3       Sansitive     3       Sansitive     3       Sansitive     3       Brone Grass     3       Aster Stagrass     4       Nater Stagrass     4       Nater Stagrass     4       Sansitive     3       Sansitive     3       Mat Muhly     3       Nater Stagrass     4       Sansitive     3       S	Liparis loeselii	Loesel's Twayblade		S3	4 Secure	18	$24 \ 3 \pm 0.0$	z
Ora     Large Purple Fringed Orchid     53     3 Sensitive     31       eringri     Pickering's Reed Grass     3 Sensitive     2       eringri     Pickering's Reed Grass     3 Sensitive     2       eringri     Pickering's Reed Grass     3 Sensitive     2       auperatum     Starved Paric     3 Sensitive     3       auperatum     Starved Paric     3 Sensitive     3       autor     Natt Muhy     3 Sensitive     3       autor     Natt Muhy     3 Sensitive     3       autor     Starved Paric     3 Sensitive     3       autor     Natt Starved Paric     3 Sensitive     3       autor     Natter     Starved     3     3       autor     Natter     Starved     3     3       autor     Natter     Starved     5       adsonii     Natter     Starved     5       adsonii     Starved     5     5       adsonii     Green Spleenwort     5<	Platanthera blephariolottis	White Fringed Orchid		S3		16	$22.9 \pm 1.0$	z
augerature     Compared Forme     Compared Forme     Compared Forme     Compared Forme       eringri     Pickering's Reed Grass     Samsitive     Compared Forme     Compared Forme       Buperaturn     Starved Panic Grass     Samsitive     Compared Forme     Compared Forme       Buperaturn     Starved Forme     Samsitive     Compared Forme     Compared Forme     Compared Forme       Starved Panic Grass     Mat Muhy     Samsitive     Samsitive     Compared Forme     Compared Forme       Vater Stargrass     Water Stargrass     Samsitive     Samsitive     Compared Forme     Compared Forme       Nothern Melon Somo Water Stargrass     Water Stargrass     Samsitive     Compared Forme     Compared Forme     Compared Forme       Sind Nuclean     Nothern Maidenhair Fern     Samsitive     Compared Forme     Compared Forme     Compared Forme       Sind Nuclean     Samsitive     Samsitive     Samsitive     Compared Forme     Compared Forme       Sind Northern Maidenhair Fern     Samsitive     Samsitive     Samsitive     Compared Forme       Sind Sind Northern     Samsitive     Samsitive     Samsitive     Compare       Sind Sind Northern     Samsitive     Samsitive     Samsitive     Samsitive       Sind Sind Northern     Samsitive     Samsitive     <	Distanthera arandiflora	Larde Durale Erinded Orchid		23		, c	147400	Z
eringii     Biroad-Glumed Brome     2       eringii     Pickering's Reed Grass     3 Sensitive     2       auperatum     Starwed Panic Grass     3     4 Secure     2       auperatum     Starwed Panic Grass     3     4 Secure     2       auperatum     Starwed Panic Grass     33     4 Secure     2       rdsonis     Water Stargrass     4 Secure     36       infolus     Blunt-leaved Pondweed     53     4 Secure     36       rdsonii     Richardsor's Pondweed     53     4 Secure     6       rdsonii     Richardsor's Pondweed     53     4 Secure     5       rdson respleenwort     S3     4 Secure     5       rdsordsordsord     53     4 Secure     5       rdsordsord     53     5				20		5		2
eringii Pickering's Reed Grass eringii Pickering's Reed Grass eringii Pickering's Reed Grass auperatum Starved Panic Grass Mat Muhy Panic Grass Mat Muhy Panic Mat Mat Mat Mat Mat Mat Mat Mat Muhy Panic Mat	Bromus latiglumis	Broad-Glumed Brome		S3		N	$67.4 \pm 0.0$	z
auperaturn     Starved Panic Grass     S3     4 Secure     2     67 9 ±       rdsonis     Mat Muhly     S3     4 Secure     9     92 9 ±       rdsonis     Water Stargrass     S3     4 Secure     9     92 9 ± <i>infolus</i> Blunt-leaved Pondweed     S3     4 Secure     9     92 9 ± <i>infolus</i> Blunt-leaved Pondweed     S3     4 Secure     19     13.1 ± <i>infolus</i> Blunt-leaved     S3     4 Secure     19     13.1 ± <i>infolus</i> Blunt-leaved     S3     4 Secure     19     13.1 ± <i>infolus</i> Blunt-leaved     S3     4 Secure     25     12 8 ± <i>infolus</i> Northern Vaidenhair Fern     S3     4 Secure     5     75 9 ± <i>infolus</i> Standidenhair Fern     S3     4 Secure     5     76.7 ±       Fagant Wood Fern     S3     4 Secure     3     36.4 ± <i>infolus</i> Sinantifern     S3     4 Secure     5     76.7 ± <i>infolus</i> Sinantifern     S3     4 Secure     15     76.7 ± <i>infolus</i> Sinantifern     S3     4 Secure     15     76.7 ± <i>infolus</i> S3     4 Secure     15     76.7 ± <td>Calamaarostis pickerinaii</td> <td>Pickerina's Reed Grass</td> <td></td> <td>S3</td> <td>4 Secure</td> <td>104</td> <td><math>43.0 \pm 0.0</math></td> <td>z</td>	Calamaarostis pickerinaii	Pickerina's Reed Grass		S3	4 Secure	104	$43.0 \pm 0.0$	z
and mutual         and mut	Dichanthalium danaunaratum			50	1 Control	c	670+00	Z
rdsonis Mat Muhy Water Stagrass 4 Secure 9 9 <i>sifolius</i> Blunt-leaved 753 4 Secure 36 7 <i>dsonii</i> Richardson's Pondweed 35 3 4 Secure 19 northern Yellow-Eyed-Grass 35 4 Secure 19 <i>fis</i> Horned Pondweed 5 <i>fis</i> Horned Pondweed 6 <i>fis</i> Horned Pondweed 7 <i>fis</i> Horned Pondweed				000	4 000010	4 (	01 3 1 0.0	2 2
water Stargrass     33     4 Secure     36 <i>ifolius</i> Blunt-leaved Pondweed     33     4 Secure     36 <i>risonii</i> Richardson's Pondweed     33     4 Secure     19 <i>risonii</i> Northern Vallow-Eyed-Grass     33     4 Secure     19 <i>risonii</i> Northern Maldenhair Fern     53     4 Secure     5       rison of the pondweed     53     4 Secure     5	Muhlenbergia richardsonis	Mat Muhly		S3	4 Secure	6	$92 \ 9 \pm 0.0$	z
<i>ifolius</i> Biunt-leaved Pondweed rdsonii Richardson's Pondweed Northern Yellow-Eyed-Grass fis Horned Pondweed Northern Maidenhair Fern Green Spleerwort Fragrant Wood Fern Coldio: Woodfern S3 4 Secure 15 4 Secure 25 4 Secure 6 7 4 Secure 6 7 4 Secure 6 7 4 Secure 15 4 Secure 15 7 4 Secure 6 7 5 7 5 7 5 7 5 7 5 7 5 7 5 7 5 7 5 7 5	Heteranthera dubia	Water Stargrass		S3	4 Secure	36	82 9 ± 0.0	z
indication     indicators     a contract of the contract of	Potamoreton obtusifolius	Rlint-leaved Pondweed		53	A Secure	19	13 1 + 0 0	Z
rasonii     Nichardson's Pondweed     3 Sensitive     5       Richardson's Pondweed     3 Sensitive     5       ris     Horned Pondweed     25       Northern Maidenhair Fern     53     4 Secure     25       Green Spleenwort     53     4 Secure     15       Fragrant Wood Fern     53     4 Secure     3       Coldio: Wood Fern     53     4 Secure     3				) ( )		<u>;</u> c		: 2
ris     Northern Yellow-Eyed-Grass     25       ris     Horned Pondweed     25       Northern Maidenhair Fern     53     4 Secure     5       Green Spleenwort     53     4 Secure     8       Fragrant Wood Fern     53     4 Secure     15       October Wood Fern     53     4 Secure     15				00	3 DELISILIVE	ם נ <mark>י</mark>		23
ris Horned Pondweed 5 Northern Maidenhair Fern 53 4 Secure 5 Green Spleenwort 6 Fragrant Wood Fern 5 A Secure 15 4 Secure 15 4 Secure 3 4 Secure 3 4 Secure 3 4 Secure 3 5 A S	Xyris montana	Northern Yellow-Eyed-Grass		S3		25	$12 8 \pm 6.0$	z
Northern Maidenhair Fern     S3     4 Secure     8       Green Spleenwort     S3     4 Secure     15       Fragrant Wood Fern     S3     4 Secure     3       Coldian Wood Fern     S3     4 Secure     3	Zannichellia palustris	Horned Pondweed		S3		5	$759 \pm 0.0$	z
Green Spleenwort Fragrant Wood Fern 53 4 Secure 15 Coldio Wood Fern 53 2 A Secure 3 5 2 A Secure 3 5 2 A Secure 3 5 2 5 2 5 2 5 5 5 5 5 5 5 5 5 5 5 5 5 5	Adiantium nedatium	Northern Maidenhair Fern		63	A Secure	00	74 8 + 1 0	Z
Freen Spreenwort 53 4 Secure 15 / 6./ Fragrant Wood Fern 3 80.4 Cradiers Woodfern 53 4 Secure 3 80.4	Andreine production			) ( ) (	1 00001	, <del>,</del>		: 2
Fragrant Wood Fern S3 4 Secure 3 80.4 Coldine Woodfern 53 80.4	Aspienium viriue			03	4 Secure	<u>0</u>	/0./ ± 1.0/	
Coldia's Woodfam S3 Sensitive 15 80.0	Dryopteris fragrans	Fragrant Wood Fern		S3	4 Secure	~	80 4 + 0 0	z
		)		))	> 5>>>	>	>>> + F.>>	-

Scientific Name	Common Name	COSEWIC	SARA	Prov Legal Prot	Prov Rarity Rank	Prov GS Rank	# recs	Distance (km)	Prov
Equisetum palustre	Marsh Horsetail				S3	4 Secure	9	$94.1 \pm 0.0$	NB
soetes tuckermanii	Tuckerman's Quillwort				S3	4 Secure	17	$3.5 \pm 1.0$	NB
Diphasiastrum x sabinifolium	Savin-leaved Ground-cedar				S3	4 Secure	S	$27.6 \pm 1.0$	NB
Huperzia appressa	Mountain Firmoss				S3	3 Sensitive	2	85.4 ± 1.0	NB
Sceptridium dissectum	Dissected Moonwort				S3	4 Secure	16	22 8 ± 5.0	NB
Botrychium lanceolatum ssp. angustisegmentum	Narrow Triangle Moonwort				S3	3 Sensitive	12	57 3±0.0	NB
Botrychium simplex	Least Moonwort				S3	4 Secure	10	39 0 ± 0.0	NB
Polypodium appalachianum	Appalachian Polypody				S3	4 Secure	12	$24.7 \pm 0.0$	NB
Utricularia resupinata	Inverted Bladderwort				S3?	4 Secure	16	$40 8 \pm 0.0$	NB
Crataegus submollis	Quebec Hawthorn				S3?	3 Sensitive	12	2.4 ± 1.0	NB
<i><b>Mertensia maritima</b></i>	Sea Lungwort				S3S4	4 Secure	24	$10\ 2\pm 1.0$	NB
Lobelia kalmii	Brook Lobelia				S3S4	4 Secure	20	$10.5 \pm 0.0$	NB
Suaeda calceoliformis	Horned Sea-blite				S3S4	4 Secure	4	$9.9 \pm 5.0$	NB
Myriophyllum sibiricum	Siberian Water Milfoil				S3S4	4 Secure	13	$11.6 \pm 1.0$	NB
Stachys pilosa	Hairy Hedge-Nettle				S3S4	5 Undetermined	-	$94.1 \pm 0.0$	NB
Utricularia gibba	Humped Bladderwort				S3S4	4 Secure	40	$12 \ 3 \pm 0.0$	NB
Rumex fueginus	Tierra del Fuego Dock				S3S4	4 Secure	7	$21.7 \pm 1.0$	BB
Drymocallis arguta	Tall Wood Beauty				S3S4	4 Secure	32	$19.7 \pm 1.0$	NB
Rubus chamaemorus	Cloudberry				S3S4	4 Secure	55	$25 \ 2 \pm 1.0$	NB
Geocaulon lividum	Northern Comandra				S3S4	4 Secure	6	$39 \ 3 \pm 0.0$	NB
Juniperus horizontalis	Creeping Juniper				S3S4	4 Secure	17	$19.7 \pm 1.0$	NB
Cladium mariscoides	Smoo h Twigrush				S3S4	4 Secure	47	$5.4 \pm 0.0$	BB
Eriophorum russeolum	Russet Cottongrass				S3S4	4 Secure	-	74 9 ± 1.0	NB
Triglochin gaspensis	Gasp				S3S4	4 Secure	13	7.4 ± 1.0	NB
Spirodela polyrhiza	great duckweed				S3S4	4 Secure	6	$14.6 \pm 0.0$	NB
Corallorhiza maculata	Spotted Coralroot				S3S4	3 Sensitive	9	$24.9 \pm 0.0$	BB
Calamagrostis stricta	Slim-stemmed Reed Grass				S3S4	4 Secure	-	$762 \pm 2.0$	BB
Potamogeton oakesianus	Oakes' Pondweed				S3S4	4 Secure	36	$9.9 \pm 0.0$	BB
Montia fontana	Water Blinks				SH	2 May Be At Risk	-	38 9 ± 1.0	BB
Solidago caesia	Blue-stemmed Goldenrod				SX	0.1 Extirpated	2	86 3 ± 1.0	BB
Celastrus scandens	Climbing Bittersweet				SX	0.1 Extirpated	ო	83.4 ± 100 0	NB
							,		ç

# 5.1 SOURCE BIBLIOGRAPHY (100 km)

The recipient of these data shall acknowledge the AC CDC and the data sources listed below in any documents, reports, publications or presentations, in which this dataset makes a significant contribution.

- eBird. 2014. eBird Basic Dataset. Version: EBD\_relNov-2014. Ithaca, New York. Nov 2014. Cornell Lab of Ornithology, 25036 recs. Morrison, Guy. 2011. Maritime Shorebird Survey (MSS) database. Canadian Wildlife Service, Ottawa, 15939 surveys. 86171 recs. 13768 5298 3490 2105 1008 671 561
- Lepage, D. 2014. Maritime Breeding Bird Atlas Database. Bird Studies Canada, Sackville NB, 407,838 recs.

- Erskine, A.J. 1992. Maritime Breeding Bird Atlas Database. NS Museum & Nimbus Publ., Halifax, 82,125 recs. Blaney, C.S. & Mazerolle, D.M. 2011. NB WTF Fieldwork on Magaguadavic & Lower St Croix Rivers. Atlantic Canada Conservation Data Centre, 4585 recs. Hicks, Andrew. 2009. Coastal Waterfowl Surveys Database, 2000-08. Canadian Wildlife Service, Sackville, 46488 recs (11149 non-zero). Benedict, B. Connell Herbarium Specimens. University New Brunswick, Fredericton. 2003. Pardieck, K.L. & Ziolkowski Jr., D.J.; Hudson, M.-A.R. 2014. North American Breeding Bird Survey Dataset 1966 2013. version 2013.0. U.S. Geological Survey. Patuxent Wildlife Research Center <www.pwrc.usgs.gov/BBS/RawData/>. 472

- - Clayden, S. R. 1998. NBM Science Collections databases: vascular plants. New Brunswick Museum, Saint John NB, 19759 recs. Brunelle, P.-M. (compiler). 2009. ADIP/MDDS Odonata Database: data to 2006 inclusive. Atlantic Dragonfly Inventory Program (ADIP), 24200 recs. Tims, J. & Craig, N. 1995. Environmentally Significant Areas in New Brunswick (NBESA). NB Dept of Environment & Nature Trust of New Brunswick Inc, 6042 recs. Jollows, M.C., 2008. NBM Science Collections databases: mammals. New Brunswick Museum, Saint John NB, download Jan. 2008, 4983 recs. Blaney, C.S., Mazerolle, D.M.; Klymko, J; Spicer, C.D. 2006. Fieldwork 2006. A lantic Canada Conservation Data Centre. Sackville NB, 8399 recs. Benedict, J.P. 2012. Field Notes, 1989-2005., 1091 recs.
  - 404 346 325 321 252 252

CITATION
t recs

- Hinds, H.R. 1986. Notes on New Brunswick plant collections. Connell Memorial Herbarium, unpubl, 739 recs
- Wilhelm, S.I. et al. 2011. Colonial Waterbird Database. Canadian Wildlife Service, Sackville, 2698 sites, 9718 recs (8192 obs).
- Blanev, C.S. & Mazerolle, D.M. 2011, Field data from NCC properties at Musquash Harbour NB & Goose Lake NS. Atlantic Canada Conservation Data Centre, 1739 recs.
  - Blaney, C.S.; Mazerolle, D.M. 2009. Fieldwork 2009. Atlantic Canada Conservation Data Centre. Sackville NB, 13395 recs
    - Blaney, C.S. 2003. Fieldwork 2003. Atlantic Canada Conservation Data Centre. Sackville NB, 1042 recs.
- Boyne, A.W. 2000. Tern Surveys. Canadian Wildlife Service, Sackville, unpublished data. 168 recs. Blaney, C.S.; Mazerolle, D.M. 2012. Fieldwork 2012. Atlantic Canada Conservation Data Centre, 13,278 recs.
- Bateman, M.C. 2001. Coastal Waterfowl Surveys Database, 1965-2001. Canadian Wildlife Service, Sackville, 667 recs.
- Sollows, M.C. 2008. NBM Science Collections databases: herpetiles. New Brunswick Museum. Saint John NB, download Jan. 2008. 8636 recs
- Clayden, S.R. 2007. NBM Science Collections databases: vascular plants. New Brunswick Museum, Saint John NB, download Mar. 2007, 6914 recs.
- Blaney, C.S.; Mazerolle, D.M.; Belliveau, A.B. 2014. A lantic Canada Conservation Data Centre Fieldwork 2014. Atlantic Canada Conservation Data Centre, # recs.
  - Blaney, C.S.; Mazerolle, D.M. 2008. Fieldwork 2008. Atlantic Canada Conservation Data Centre. Sackville NB, 13343 recs.
    - Benedict, B. Connell Herbarium Specimen Database Download 2004. Connell Memorial Herbarium, University of New Brunswick. 2004
      - Blaney, C.S. 2000. Fieldwork 2000. Atlantic Canada Conservation Data Centre. Sackville NB, 1265 recs.
- Franquilla, L. 2015. Maritimes Marsh Monitoring Project 2015 data. Bird Studies Canada, Sackville NB, 5062 recs.
- Sollows, M.C., 2009. NBM Science Collections databases: molluscs. New Brunswick Museum, Saint John NB, download Jan. 2009, 6951 recs (2957 in Atlantic Canada). Blaney, C.S.; Spicer, C.D.; Mazerolle, D M. 2005. Fieldwork 2005. A lantic Canada Conservation Data Centre. Sackville NB, 2333 recs.
  - Bagnell, B.A. 2001. New Brunswick Bryophyte Occurrences. B&B Botanical, Sussex, 478 recs.
- Haughian, S.R. 2018. Description of Fuscopannaria leucosticta field work in 2017. New Brunswick Museum, 314 recs.
- Speers, L. 2008. Butterflies of Canada database: New Brunswick 1897-1999. Agriculture & Agri-Food Canada, Biological Resources Program, Ottawa, 2048 recs
  - Erskine, A.J. 1999. Maritime Nest Records Scheme (MNRS) 1937-1999. Canadian Wildlife Service, Sackville, 313 recs.
    - Belland, R.J. Maritimes moss records from various herbarium databases. 2014.
- Blaney, C.S.; Spicer, C.D. 2001. Fieldwork 2001. A lantic Canada Conservation Data Centre. Sackville NB, 981 recs. Cowie, Faye. 2007. Surveyed Lakes in New Brunswick. Canadian Rivers Institute, 781 recs.
  - Alymko, J.J.D. 2018. 2017 field data. Atlantic Canada Conservation Data Centre.
- Fhomas, A.W. 1996. A preliminary atlas of the butterflies of New Brunswick. New Brunswick Museum.
- Blaney, C.S.; Spicer, C.D.; Popma, T.M.; Hanel, C. 2002. Fieldwork 2002. Atlantic Canada Conservation Data Centre. Sackville NB, 2252 recs.
  - tiymko, J.J.D. 2014. Maritimes Butterfly Atlas, 2012 submissions. Atlantic Canada Conservation Data Centre, 8552 records.

    - Stewart, J.I. 2010. Peregrine Falcon Surveys in New Brunswick, 2002-09. Canadian Wildlife Service, Sackville, 58 recs
- Blaney, C.S.; Spicer, C.D.; Rothfels, C. 2004. Fieldwork 2004. Atlantic Canada Conservation Data Centre. Sackville NB, 1343 recs. Sabine, D.L. 2005. 2001 Freshwater Mussel Surveys. New Brunswick Dept of Natural Resources & Energy, 590 recs.
  - - McAlpine, D.F. 1998. NBM Science Collections databases to 1998. New Brunswick Museum, Saint John NB, 241 recs.
- Scott, Fred W. 1998. Updated Status Report on the Cougar (Puma Concolor couguar) [Eastern population]. Committee on the Status of Endangered Wildlife in Canada, 298 recs.
  - McAlpine, D.F. 1998. NBM Science Collections: Wood Turtle records. New Brunswick Museum, Saint John NB, 329 recs
    - Kennedy, Joseph. 2010. New Brunswick Peregrine records, 2009. New Brunswick Dept Natural Resources, 19 recs (14 active).
      - Klymko, J. 2016. Atlantic Canada Conservation Data Centre Fieldwork 2016. Atlantic Canada Conservation Data Centre.
- Pike, E., Tingley, S. & Christie, D.S. 2000. Nature NB Listserve. University of New Brunswick, listserv.unb.ca/archives/naturenb. 68 recs.
  - Robinson, S.L. 2015. 2014 field data.
- Fingley, S. (compiler). 2001. Butterflies of New Brunswick., Web site: www.geocities.com/Yosemite/8425/buttrfly. 142 recs.
- Hinds, H.R. 1999. Connell Herbarium Database. University New Brunswick, Fredericton, 131 recs
- Mazerolle, D.M. 2017. Atlantic Canada Conservation Data Centre Fieldwork 2017. Atlantic Canada Conservation Data Centre.
- Doucet, D.A. & Edsall, J.; Brunelle, P.-M. 2007. Miramichi Watershed Rare Odonata Survey. New Brunswick ETF & WTF Report, 1211 recs.
- Sollows, M.C., 2009. NBM Science Collections databases: Coccinellid & Cerambycid Beetles. New Brunswick Museum, Saint John NB, download Feb. 2009, 569 recs.
  - Belliveau, A.G. 2018. Atlantic Canada Conservation Data Centre Fieldwork 2017. Atlantic Canada Conserva ion Data Centre.
    - Klymko, J.J.D. 2012. Maritimes Butterfly Atlas, 2010 and 2011 records. Atlantic Canada Conservation Data Centre, 6318 recs.
    - Manthorne, A. 2014. MaritimesSwiftwatch Project database 2013-2014. Bird Studies Canada, Sackville NB, 326 recs.
      - Benedict, B. Connell Herbarium Specimens, Digital photos. University New Brunswick, Fredericton. 2005.
        - Wills, E. Connell Herbarium Specimens, 1957-2009. University New Brunswick, Fredericton. 2012.
- Blaney, C.S.; Mazerolle, D.M. 2010. Fieldwork 2010. Atlantic Canada Conservation Data Centre. Sackville NB, 15508 recs.
- Clayden, S.R. 2005. Confidential supplement to Status Report on Ghost Antlet Lichen (Pseudevernia cladonia). Committee on he Status of Endangered Wildlife in Canada, 27 recs.
  - Doucet, D.A. 2008. Fieldwork 2008: Odonata. ACCDC Staff, 625 recs.
- Edsall, J. 2001. Lepidopteran records in New Brunswick, 1997-99. , Pers. comm. to K.A. Bredin. 91 recs.
- Spicer, C.D. 2001. Powerline Corridor Botanical Surveys, Charlotte & Saint John Counties. A M E C International, 1269 recs.
  - Benedict, B. Connell Herbarium Specimens. University New Brunswick, Fredericton. 2000.
- Blaney, C.S.; Mazerolle, D.M.; Belliveau, A.B. 2015. Atlantic Canada Conservation Data Centre Fieldwork 2015. Atlantic Canada Conservation Data Centre, # recs.
  - Speers, L. 2001. Butterflies of Canada database. Agriculture & Agri-Food Canada, Biological Resources Program, Ottawa, 190 recs.
- Nosewor hy, J. 2013. Van Brunt's Jacob's-ladder observations along tributary of Dipper Harbour Ck. Nature Conservancy of Canada, 10 recs.
- - Edsall, J. 2007. Personal Butterfly Collection: specimens collected in the Canadian Mari imes, 1961-2007. J. Edsall, unpubl. report, 137 recs.

- Kennedy, Joseph. 2010. New Brunswick Peregrine records, 2010. New Brunswick Dept Natural Resources, 16 recs (11 active)
  - Webster, R.P. 2004. Lepidopteran Records for National Wildlife Areas in New Brunswick. Webster, 1101 recs.
    - Chris ie, D.S. 2000. Christmas Bird Count Data, 1997-2000. Nature NB, 54 recs
- Clayden, S.R. 2012. NBM Science Collections databases: vascular plants. New Brunswick Museum, Saint John NB, 57 recs.
- Doucet, D.A. 2007. Lepidopteran Records, 1988-2006. Doucet, 700 recs.
- Goltz, J.P. & Bishop, G. 2005. Confidential supplement to Status Report on Prototype Quillwort (Iscetes prototypus). Committee on the Status of Endangered Wildlife in Canada, 111 recs.
- Goltz, J.P. 1994. In the Footsteps of Our Ancestors. NB Naturalists, 21 (2-4): 20. 8 recs.
  - Klymko, J.J.D. 2012. Insect fieldwork & submissions, 2003-11. Atlantic Canada Conservation Data Centre. Sackville NB, 1337 recs.
    - Bateman, M.C. 2000. Waterfowl Brood Surveys Database, 1990-2000
      - Canadian Wildlife Service, Sackville, unpublished data. 149 recs.
- Brunelle, P.-M. (compiler). 2010. ADIP/MDDS Odonata Database: NB, NS Update 1900-09. A lantic Dragonfly Inventory Program (ADIP), 935 recs.
  - Klymko, J.J.D. 2016. 2014 field data. Atlantic Canada Conservation Data Centre.
- McAlpine, D.F. 1983. Status & Conservation of Solution Caves in New Brunswick. New Brunswick Museum, Publications in Natural Science, no. 1, 28pp.
- Munro, Marian K. Nova Scotia Provincial Museum of Natural History Herbarium Database. Nova Scotia Provincial Museum of Natural History, Halifax, Nova Scotia. 2013.
  - Whittam, R.M. 1999. Status Report on the Roseate Tern (update) in Canada. Committee on the Status of Endangered Wildlife in Canada, 36 recs. Popma, T.M. 2003. Fieldwork 2003. Atlantic Canada Conservation Data Centre. Sackville NB, 113 recs.

    - Boyne, A.W. 2000. Harlequin Duck Surveys. Canadian Wildlife Service, Sackville, unpublished data. 5 recs.
- Croin, P. & Ayer, C.; Dubee, B.; Hooper, W.C.; LeBlanc, E.; Madden, A.; Pettigrew, T.; Seymour, P. 1998. Fish Species Management Plans (draft). NB DNRE Internal Report. Fredericton, 164pp. Bredin, K.A. 2003. NB Freshwater Mussel Fieldwork. Atlantic Canada Conservation Data Centere, 20 recs.

  - Clayden, S.R. 2003. NS lichen ranks, locations. Pers. comm to C.S. Blaney. 1p, 5 recs, 5 recs.
- Hicklin, P.W. 1999. The Maritime Shorebird Survey Newsletter. Calidris, No. 7. 6 recs.
- Klymko, J.J.D. 2012. Odonata specimens & observations, 2010. Atlantic Canada Conservation Data Centre, 425 recs.
- Sabine, D.L. 2011. Dorcas Copper records from 2001 Fieldwork. New Brunswick Dept of Natural Resources, 4 recs.
- Bishop, G., Bagnell, B.A. 2004. Site Assessment of Musquash Harbour, Nature Conservancy of Canada Property Preliminary Botanical Survey. B&B Botanical, 12pp.
  - Blaney, C.S.; Mazerolle, D.M. 2011. Fieldwork 2011. Atlantic Canada Conservation Data Centre. Sackville NB
    - Clavden, S.R. 2006. Pseudevernia cladonia records. NB Museum. Pers. comm. to S. Blaney, Dec, 4 recs.
      - Downes, C. 1998-2000. Breeding Bird Survey Data. Canadian Wildlife Service, Ottawa, 111 recs
        - Layberry, R.A. 2012. Lepidopteran records for the Maritimes, 1974-2008. Layberry Collection, 1060 recs.
- Marshall, L. 1998. Atlantic Salmon: Southwest New Brunswick outer-Fundy SFA 23. Dept of Fisheries & Oceans, Atlantic Region, Science. Stock Status Report D3-13. 6 recs.
  - Amirault, D.L. & Stewart, J. 2007. Piping Plover Database 1894-2006. Canadian Wildlife Service, Sackville, 3344 recs, 1228 new
    - Amirault, D.L. 1997-2000. Unpublished files. Canadian Wildlife Service, Sackville, 470 recs.
      - Bishop, G. 2012. Field data from September 2012 Anticosti Aster collection trip., 135 rec.
- Blaney, C.S.; Mazerolle, D.M.; Oberndorfer, E. 2007. Fieldwork 2007. Atlantic Canada Conservation Data Centre. Sackville NB, 13770 recs.
  - Brunelle, P.-M. 2005. Wood Turtle observations. Pers. comm. to S.H. Gerriets, 21 Sep. 3 recs, 3 recs.
- Chaput, G. 2002. Atlantic Salmon: Maritime Provinces Overview for 2001. Dept of Fisheries & Oceans, Atlantic Region, Science Stock Status Report D3-14. 39 recs.

  - Cowie, F. 2007. Electrofishing Population Estimates 1979-98. Canadian Rivers Institute, 2698 recs
- Goltz, J.P. 2002. Botany Ramblings: 1 July to 30 September, 2002. N.B. Naturalist, 29 (3):84-92. 7 recs.
- Hay, G.U. 1883. Botany of the Upper St. John. Bulletin of the Natural History Society of New Brunswick, 2:21-31. 2 recs
  - Hinds, H.R. 1999. A Vascular Plant Survey of the Musquash Estuary in New Brunswick. , 12pp.
    - Warx, M. & Kenney, R.D. 2001. North Atlantic Right Whale Database. University of Rhode Island, 4 recs.
- Newell, R.E. 2000. E.C. Smith Herbarium Database. Acadia University, Wolfville NS, 7139 recs.
- Walker, E.M. 1942. Additions to the List of Odonates of the Maritime Provinces. Proc. Nova Scotian Inst. Sci., 20. 4: 159-176. 2 recs.
  - Benedict, B. 2006. Argus annotation: Salix pedicellaris. Pers. comm to C.S. Blaney, June 21, 1 rec.
    - Benedict, B. Agalinis neoscotica specimen from Grand Manan. 2009.
- Brunton, D. F. & McIntosh, K. L. Agalinis neoscotica herbarium record from D. F. Brunton Herbarium. D.F. Brunton Herbarium, Ottawa. 2005.
  - Clayden, S.R. 2007. NBM Science Collections. Pers. comm. to D. Mazerolle, 1 rec.
- Dadswell, M.J. 1979. Status Report on Shorthose Sturgeon (Acipenser brevirostrum) in Canada. Committee on the Status of Endangered Wildlife in Canada, 15 pp.
- Dept of Fisheries & Oceans. 1999. Status of Wild Striped Bass, & Interaction between Wild & Cultured Striped Bass in the Maritime Provinces., Science Stock Status Report D3-22. 13 recs. Edsall, J. 1992. Summer 1992 Report. New Brunswick Bird Info Line, 2 recs.
  - Edsall, J. 1993. Spring 1993 Report. New Brunswick Bird Info Line, 3 recs.
- Goltz, J.P. 2001. Botany Ramblings April 29-June 30, 2001. N.B. Naturalist, 28 (2): 51-2. 8 recs.
- Hinds, H.R. 2000. Flora of New Brunswick (2nd Ed.). University New Brunswick, 694 pp.
- Holder, M. & Kingsley, A.L. 2000. Peatland Insects in NB & NS: Results of surveys in 10 bogs during summer 2000. Atlantic Canada Conservation Data Centre, Sackville, 118 recs.
  - Jessop, B. 2004. Acipenser oxyrinchus locations. Dept of Fisheries & Oceans, Atlantic Region, Pers. comm. to K. Bredin. 1 rec.
    - Jolicoeur, G. 2008. Anticosti Aster at Chapel Bar, St John River. QC DOE? Pers. comm. to D.M. Mazerolle, 1 rec.
      - 2001. Shorthose Sturgeon records in four NB rivers. UNB Saint John NB. Pers. comm. to K. Bredin, 6 recs. Litvak, M.K.
- Maass, W.S.G. & Yetman, D. 2002. Assessment and status report on the boreal felt lichen (Erioderma pedicellatum) in Canada. Committee on the Status of Endangered Wildlife in Canada, 1 rec. McAlpine, D.F. & Cox, S.L., McCabe, D.A., Schnare, J.-L. 2004. Occurrence of the Long-tailed Shrew (Sorex dispar) in the Nerepis Hills NB. Northeastern Naturalist, vol 11 (4) 383-386. 1 rec.

- Sabine, D.L. & Goltz, J.P. 2006. Discovery of Utricularia resuptinata at Little Otter Lake, CFB Gagetown. Pers. comm. to D.M. Mazerolle, 1 rec. Sabine, D.L. 2012. Bronze Copper records, 2003-06. New Brunswick Dept of Natural Resources, 5 recs. Sabine, D.L. 2013. Dwaine Sabine butterfly records, 2009 and earlier. Taylor, Eric B. 1997. Status of the Sympatric Smelt (genus Osmerus) Populations of Lake Utopia, New Brunswick. Committee on the Status of Endangered Wildlife in Canada, 1 rec. Toner, M. 2001. Lynx Records 1973-2000. NB Dept of Natural Resources, 29 recs. Toner, M. 2001. Lynx Records 1973-2000. NB Dept of Natural Resources, 29 recs. Toner, M. 2001. Wood Turtle Sightings. NB Dept of Natural Resources, Pers. comm. to S. Gerriets, Jul 13 & Sep 2, 2 recs. Toner, M. 2010. Wood Turtle roadkill. NB Dept of Natural Resources, Pers. com. to S. Gerriets, Sep 2, photo, 1 rec. Torenvliet, Ed. 2010. Wood Turtle roadkill. NB Dept of Natural Resources. Pers. com. to S. Gerriets, Supto, 1 rec. Torenvliet, R.P. & Edsall, J. 2007. 2005 New Brunswick Rare Butterfly Survey. Environmental Trust Fund, unpublished report, 232 recs.
- <del>~ ~</del>

## Appendix D

Breeding Bird Survey Data

Date	Туре	Weather	Temp	Beaufort	Common Name	Scientific Name	Number	X Coord	Y Coord	NB NRED	S Rank	Breeding Code	Status
13-Jun-21	Area search	Sunny	8 to 14	0	White-throated Sparrow	Zonotrichia albicollis	1	2450052.2	7350443.9	Secure	S5B,S5M	S	PO
13-Jun-21	Area search	Sunny	8 to 14	0	Song Sparrow	Melospiza melodia	4	2450040.9	7350441.5	Secure	S5B,S5M	P	PR
13-Jun-21	Area search	Sunny	8 to 14	0	American Goldfinch	Carduelis tristis	1	2450032.9	7350437.0	Secure	S5	x	PO
13-Jun-21	Area search	Sunny	8 to 14	0	Black-throated Green Warbler	Dendroica virens	1	2450021.8	7350427.9	Secure	S5B,S5M	s	PO
13-Jun-21	Area search	Sunny	8 to 14	0	Alder Flycatcher	Empidonax alnorum	1	2450061.2	7350403.1	Secure	S5B,S5M	S	PO
13-Jun-21	Area search	Sunny	8 to 14	0	Alder Flycatcher	Empidonax alnorum	1	2449994.9	7350358.7	Secure	S5B,S5M	S	PO
13-Jun-21	Area search	Sunny	8 to 14	0	Chestnut-sided Warbler	Dendroica pensylvanica	1	2450093.6	7350422.8	Secure	S5B,S5M	S	PO
13-Jun-21	Area search	Sunny	8 to 14	0	Cedar Waxwing	Bom bycilla cedrorum	1	2450051.1	7350326.6	Secure	S5B,S5M	S	PO
13-Jun-21	Area search	Sunny	8 to 14	0	Cedar Waxwing	Bom bycilla cedro rum	1	2450102.0	7350366.6	Secure	S5B,S5M	S	PO
13-Jun-21	Area search	Sunny	8 to 14	0	American Redstart	Setophaga ruticilla	1	2450136.6	7350389.7	Secure	S5B,S5M	s	PO
13-Jun-21	Area search	Sunny	8 to 14	0	Common Yellowthroat	Geothlypis trichas	1	2450162.1	7350389.0	Secure	S5B,S5M	S	PO
13-Jun-21	Area search	Sunny	8 to 14	0	Downy Woodpecker	Picoides pubescens	1	2450145.9	7350362.8	Secure	<b>S5</b>	S	PO
13-Jun-21	Area search	Sunny	8 to 14	0	Cedar Waxwing	Bom bycilla cedro rum	3	2449933.3	7350345.1	Secure	S5B,S5M	S	PO
13-Jun-21	Area search	Sunny	8 to 14	0	Ovenbird	Seiurus aurocapilla	1	2449957.2	7350310.4	Secure	S5B,S5M	S	PO
13-Jun-21	Area search	Sunny	8 to 14	0	Black-capped Chickadee	Poecile atricapilla	1	2449934.1	7350318.9	Secure	S5	S	PO
13-Jun-21	Area search	Sunny	8 to 14	0	Black-and-white Warbler	Mniotilta varia	1	2449969.5	7350347.7	Secure	S5B,S5M	S	PO
13-Jun-21	Area search	Sunny	8 to 14	0	Song Sparrow	Melospiza melodia	4	2449964.1	7350352.4	Secure	S5B,S5M	P	PR
13-Jun-21	Area search	Sunny	8 to 14	0	Veery	Catharus fuscescens	1	2450035.0	7350353.1	Secure	S4B,S4M	s	PO
13-Jun-21	Area search	Sunny	8 to 14	0	American Robin	Turdus migratorius	1	2450112.1	7350404.5	Secure	S5B,S5M	S	PO
13-Jun-21	Area search	Sunny	8 to 14	0	Northern Parula	Parula americana	1	2450119.9	7350375.7	Secure	S5B,S5M	S	PO
13-Jun-21	Area search	Sunny	8 to 14	0	Black-and-white Warbler	Mniotilta varia	1	2450187.6	7350375.7	Secure	S5B,S5M	S	PO
13-Jun-21	Area search	Sunny	8 to 14	0	Red-eyed Vireo	Vireo olivaceus	1	2450211.0	7350381.2	Secure	S5B,S5M	S	PO
13-Jun-21	Area search	Sunny	8 to 14	0	American Robin	Turdus migratorius	1	2450246.1	7350393.6	Secure	S5B,S5M	s	PO
13-Jun-21	Area search	Sunny	8 to 14	0	Song Sparrow	Melospiza melodia	1	2450285.0	7350412.3	Secure	S5B,S5M	s	PO
13-Jun-21	Area search	Sunny	8 to 14	0	Northern Cardinal	Cardinalis cardinalis	1	2450345.0	7350436.5	Secure	54	s	PO
13-Jun-21	Area search	Sunny	8 to 14	0	Downy Woodpecker	Picoides pubescens	1	2450375.4	7350459.1	Secure	<b>S</b> 5	×	PO
13-Jun-21	Area search	Sunny	8 to 14	0	Yellow Warbler	Dendroica petechia	1	2450422.1	7350481.7	Secure	S5B,S5M	S	PO
13-Jun-21	Area search	Sunny	8 to 14	0	American Redstart	Setophaga ruticilla	1	2450433.0	7350487.1	Secure	S5B,S5M	x	PO
13-Jun-21	Area search	Sunny	8 to 14	0	Northern Parula	Parula americana	1	2450442.5	7350492.4	Secure	S5B, S5M	S	PO
13-Jun-21	Area search	Sunny	8 to 14	0	Northern Parula	Parula americana	1	2450533.2	7350548.7	Secure	S5B,S5M	S	PO
13-Jun-21	Area search	Sunny	8 to 14	0	Red-eyed Vireo	Vireo olivaceus	1	2450654.0	7350597.0	Secure	S5B,S5M	s	PO
13-Jun-21	Area search	Sunny	8 to 14	0	Cedar Waxwing	Bom bycilla ced rorum	2	2450497.0	7350532.6	Secure	55B,55M	S	PO
13-Jun-21	Area search	Sunny	8 to 14	0	Cedar Waxwing	Bom bycilla ced rorum	1	2450688.3	7350613.1	Secure	S5B,S5M	S	PO
13-Jun-21	Area search	Sunny	8 to 14	0	Least Flycatcher	Empidonax minimus	1	2450740.6	7350629.2	Secure	S5B,S5M	s	PO
13-Jun-21	Area search	Sunny	8 to 14	0	Swamp Sparrow	Melospiza georgiana	1	2450720.5	7350627.2	Secure	S5B,S5M	S	PO
13-Jun-21	Area search	Sunny	8 to 14	0	Yellow Warbler	Dendroica petechia	1	2450760.7	7350641.3	Secure	S5B,S5M	x	PO
13-Jun-21	Area search	Sunny	8 to 14	0	Purple Finch	Carpodacus purpureus	1	2450605.7	7350592.9	Secure	S4S5B,SUN,S5M	S	PO
13-Jun-21	Area search	Sunny	8 to 14	0	Hairy Woodpecker	Picoides villosus	1	2450732.5	7350649.3	Secure	<b>S5</b>	S	PO
13-Jun-21	Area search	Sunny	8 to 14	0	Red-winged Blackbird	Agelaius phoeniceus	4	2450845.3	7350675.5	Secure	S4B, S4M	Ρ	PR
13-Jun-21	Area search	Sunny	8 to 14	0	Black-throated Green Warbler	Dendroica virens	1	2450941.9	7350729.8	Secure	S5B,S5M	S	PO
13-Jun-21	Area search	Sunny	8 to 14	0	Ovenbird	Seiurus aurocapilla	1	2451067.6	7350794.2	Secure	S5B,S5M	S	PO
13-Jun-21	Area search	Sunny	8 to 14	0	Yellow warbler	Dendroica petechia	1	2451134.0	7350808.3	Secure	S5B,S5M	S	PO

Date	Туре	Weather	Temp	Beaufort	Common Name	Scientific Name	Number	X Coord	Y Coord	NB NRED	S Rank	Breeding Code	Status
13-Jun-21	Area search	Sunny	8 to 14	0	Red-eyed Vireo	Vireo olivaceus	1	2451204.5	7350828.4	Secure	S5B,S5M	S	PO
13-Jun-21	Area search	Sunny	8 to 14	0	Black-throated Green Warbler	Dendroica virens	1	2451288.0	7350850.6	Secure	S5B,S5M	s	PO
13-Jun-21	Area search	Sunny	8 to 14	0	Northern Parula	Parula americana	1	2451223.8	7350903.1	Secure	S5B,S5M	S	PO
13-Jun-21	Area search	Sunny	8 to 14	0	American Redstart	Setophaga ruticilla	1	2451185.8	7350919.6	Secure	S5B,S5M	S	PO
13-Jun-21	Area search	Sunny	8 to 14	0	White-throated Sparrow	Zonotrichia albicollis	1	2451211.6	7350957.6	Secure	S5B,S5M	S	PO
13-Jun-21	Area search	Sunny	8 to 14	0	Veery	Catharus fuscescens	1	2451260.2	7350837.0	Secure	S4B, S4M	S	PO
13-Jun-21	Area search	Sunny	8 to 14	0	Black-and-white Warbler	Mniotilta varia	1	2451255.9	7350908.9	Secure	S5B,S5M	S	PO
13-Jun-21	Area search	Sunny	8 to 14	0	Blue-headed Vireo	Vireo solitarius	1	2451218.4	7350928.9	Secure	S5B,S5M	S	PO
13-Jun-21	Area search	Sunny	8 to 14	0	Northern Parula	Parula americana	1	2451285.5	7350949.8	Secure	S5B,S5M	S	PO
13-Jun-21	Area search	Sunny	8 to 14	0	Ovenbird	Seiurus aurocapilla	1	2451321.0	7350952.7	Secure	S5B,S5M	S	PO
13-Jun-21	Area search	Sunny	8 to 14	0	Hermit Thrush	Catharus guttatus	1	2451202.9	7350883.6	Secure	S5B,S5M	s	PO
13-Jun-21	Area search	Sunny	8 to 14	0	Hairy Woodpecker	Picoides villosus	1	2451296.7	7350927.4	Secure	S5	x	PO
13-Jun-21	Area search	Sunny	8 to 14	0	Hermit Thrush	Catharus guttatus	1	2451297.2	7350894.8	Secure	S5B,S5M	S	PO
13-Jun-21	Area search	Sunny	8 to 14	0	Black-throated Green Warbler	Dendroica virens	1	2451316.7	7350840.4	Secure	S5B,S5M	S	PO
13-Jun-21	Area search	Sunny	8 to 14	0	American Redstart	Setophaga ruticilla	1	2451262.2	7350871.0	Secure	S5B,S5M	S	PO
13-Jun-21	Area search	Sunny	8 to 14	0	Black-and-White Warbler	Mniotilta varia	1	2451328.3	7350808.8	Secure	S5B,S5M	S	PO
13-Jun-21	Area search	Sunny	8 to 14	0	Swamp Sparrow	Melospiza georgiana	1	2451129.5	7350792.2	Secure	S5B,S5M	S	PO
13-Jun-21	Area search	Sunny	8 to 14	0	Song Sparrow	Melospiza melodia	1	2450941.2	7350712.7	Secure	S5B,S5M	CF	со
13-Jun-21	Area search	Sunny	8 to 14	0	Magnolia Warbler	Dendroica magnolia	1	2450916.1	7350737.7	Secure	S5B,S5M	s	PO
13-Jun-21	Area search	Sunny	8 to 14	0	Swamp Sparrow	Melospiza georgiana	1	2450874.1	7350699.1	Secure	S5B,S5M	S	PO
13-Jun-21	Area search	Sunny	8 to 14	0	Hermit Thrush	Catharus guttatus	1	2450896.8	7350733.7	Secure	S5B,S5M	S	PO
13-Jun-21	Area search	Sunny	8 to 14	0	American Goldfinch	Carduelis tristis	1	2450884.9	7350688.3	Secure	<b>S</b> 5	х	PO
13-Jun-21	Area search	Sunny	8 to 14	0	Black-throated Blue Warbler	Dendroica caerulescens	1	2450932.4	7350752.7	Secure	S5B,S5M	S	PO
13-Jun-21	Area search	Sunny	8 to 14	0	Black-capped Chickadee	Poecile atricapilla	1	2450926.5	7350741.3	Secure	S5	S	PO
13-Jun-21	Area search	Sunny	8 to 14	0	Ovenbird	Seiurus aurocapilla	1	2450900.5	7350752.7	Secure	S5B,S5M	S	PO
13-Jun-21	Area search	Sunny	8 to 14	0	Golden-crowned Kinglet	Regulus satrapa	1	2450907.5	7350719.1	Secure	<b>S</b> 5	S	PO
13-Jun-21	Area search	Sunny	8 to 14	0	Common Grackle	Quiscalus quiscula	1	2450561.2	7350538.5	Secure	S5B,S5M	CF	со
13-Jun-21	Area search	Sunny	8 to 14	0	Common Yellowthroat	Geothlypis trichas	1	2450532.9	7350517.9	Secure	S5B,S5M	S	PO
13-Jun-21	Area search	Sunny	8 to 14	0	House wren	Troglodytes aedon	1	2450418.0	7350477.6	Undetermined	S1S2B,S1S2M	S	PO
13-Jun-21	Area search	Sunny	8 to 14	0	Northern Cardinal	Cardinalis cardinalis	1	2450070.0	7350442.5	Secure	<b>S4</b>	S	PO

May 2022



Appendix G Marine Environment Report

# Revised Environmental Report

Bayside Post-Smolt Facility County of Charlotte Province of New Brunswick

May 2, 2022

Prepared for: Kelly Cove Salmon Ltd. 669 Main St. Black's Harbour, NB E5H 1K1

Prepared by: Sweeney International Marine Corp. 46 Milltown Blvd. St. Stephen, N.B. E3L 1G3 Canada Tel: (506) 467-9014 Fax: (506) 467-9503 www.simcorp.ca

New Brunswick

Newfoundland

Nova Scotia

SIMCorp File #SW2017-128



46 Milltown Blvd. St. Stephen, N. B. Canada, E3L 1G3 **Tel: (506) 467-9014** Fax: (506) 467-9503 www.simcorp.ca

May 2, 2022

SIMCorp File # SW2017-128

Mitchell Dickie Project Manager for Freshwater Systems Kelly Cove Salmon Ltd. 669 Main St. Black's Harbour, NB E5H 1K1

Dear Mr. Dickie,

#### Reference: Environmental report for Bayside Post-Smolt Facility

Please find enclosed the above-noted report. If you have any questions or comments regarding this report, please feel free to contact our office at 506-467-9014.

Sincerely, Tara Daggett, M.Sc.

Senior Marine Environmental Biologist Sweeney International Marine Corp. tdaggett@simcorp.ca

cc: Bob Sweeney (SIMCorp) Jake Elliott (KCS)

# TABLE OF CONTENTS

	PA	GE
1.0	INTRODUCTION	1
1.1	Project Rationale	
1.2	Scope of Data Collection	. 1
2.0	CONTACT INFORMATION	2
2.1	Proponent	
2.2	Project Management	
	T I: TEMPERATURE, SALINITY, DISSOLVED OXYGEN	
3.0	MATERIALS AND METHODS	
3.1 3.2	Buoy Placement Logger Placement	
3.3	Data collection dates	
4.0	RESULTS AND OBSERVATIONS	5
4.1	Temperature	
4.2	Salinity	
4.3	Dissolved Oxygen	0
PAR	T II: BATHYMETRIC SURVEY1	1
5.0	BATHYMETRIC SURVEY1	1
PAR	T III: CURRENT DATA1	2
6.0	CURRENT REPORT1	2
6.1	Introduction	12
6.2	Physical Location and Deployment	12
-	.2.1 Deployment Location & Site Conditions	
	.2.2 Deployment Setup and Procedures	
6.3	.2.3 Data Verification & Analyses	
	.3.1 Deployment Results	
6.4		
6.5	References	
PAR	T IV: BENTHIC SURVEY	32
7.0	FISH AND FISH HABITAT	2
7.1		
	.1.1 Sampling Locations	
	.1.2 Methods	
7.2	Results and Observations of Fish Habitat Survey	34

# LIST OF TABLES

Table 1. Project Team Members	2
Table 2. Coordinates of logger deployments	3
Table 3. Temperature minimums and maximums for first profile station	5
Table 4. Temperature minimums and maximums for second profile station	6
Table 5. Temperature minimums and maximums for third profile station	7
Table 6. Salinity values from the three profile stations	9
Table 7. Summary of current velocities and directions recorded in each depth cell	
throughout the water column at Bayside, NB	. 27
Table 8. Baseline video observations of substrate type from the Bayside survey,	
February 26, 2018	. 36
Table 9. Baseline video observations of benthic indicators from the Bayside survey,	
February 26, 2018	. 38
Table 10. List of flora and fauna observed within the lease boundaries during the bent	thic
video survey of Bayside	. 41

# LIST OF FIGURES

Figure 1. Locations of loggers	
Figure 2. Logger and buoy configuration	4
Figure 3. Temperatures of the first profile station	5
Figure 4. Temperatures of the second profile station	6
Figure 5. Temperatures of the third profile station	
Figure 6. Salinity values of the first profile station	8
Figure 7. Salinity values of the second profile station	8
Figure 8. Salinity values of the third profile station	9
Figure 9. Bathymetry off Bayside (plan view)	
Figure 10. Location of ADP deployment at Bayside, NB	
Figure 11. Acoustic Doppler Profiler Beam Geometry	
Figure 12. Pitch and roll (degrees) of the Sontek ADP® at Bayside, NB	
Figure 13. Beam check of the Sontek ADP® at Bayside, NB	
Figure 14. Frequency distribution of current speed and direction 2 m from the bottom a Bayside, NB	
Figure 15. Frequency distribution of current speed and direction 3 m from the bottom	
Bayside, NB	
Figure 16. Frequency distribution of current speed and direction 4 m from the bottom a	at
Bayside, NB	. 18
Figure 17. Frequency distribution of current speed and direction 5 m from the bottom a Bayside, NB	at
Figure 18. Frequency distribution of current speed and direction 6 m from the bottom a Bayside, NB	
Figure 19. Frequency distribution of current speed and direction 7 m from the bottom	
Bayside, NB	
Figure 20. Frequency distribution of current speed and direction 8 m from the bottom a Bayside, NB	at

ii

Figure 21. Frequency distribution of current speed and direction 9 m from the bottom at	_
Bayside, NB23	3
Figure 22. Frequency distribution of current speed and direction 10 m from the bottom a	it
Bayside, NB	4
Figure 23. Frequency distribution of current speed and direction 11 m from the bottom a	
Bayside, NB	5
Figure 24. Depth-averaged frequency distribution of current speed and direction at	
Bayside, NB	6
Figure 25. Average and maximum current velocities recorded in each depth cell	
throughout the water column at Bayside, NB28	8
Figure 26. Summary of depth-averaged current speeds and directions at Bayside, NB 29	
Figure 27. Marine chart data adjacent to a planned post-smolt facility proposed for	
construction in Bayside, including the locations of the data loggers and video	
stations	3

# LIST OF APPENDICES

Appendix A – Bathymetric map with 0.5-m isobaths
Appendix B – Still images from benthic video
Appendix C – Habitat map



# 1.0 INTRODUCTION

The following report and accompanying video have been prepared by Sweeney International Marine Corp. (SIMCorp) for Cooke Aquaculture Inc. (CAI). This report describes the marine environment adjacent to a planned post-smolt facility proposed for construction in the Champlain Industrial Park, Bayside, NB. The plans include the construction of a state-of-the-art recirculating aquaculture system (RAS), which will boast near-zero water exchange, to house a post-smolt grow-out system. Additionally, associated infrastructure, such as a floating dock and water-intake pipe, will also need to be constructed.

# 1.1 Project Rationale

CAI needs to manage a 5-year growth plan that would see the Company's harvest from its east-coast marine farms rise to 65,000 tonnes, annually. To achieve this objective, CAI is looking to increase the average smolt size introduced to marine cages and implement a managed, sustainable increase in numbers. With the need to increase annual production, there is a requirement to increase the freshwater capacity and production of the operations, which can only be achieved by increasing the Company's physical capacity through the development of new and additional facilities. Thus a post-smolt facility is proposed for the Champlain Industrial Park.

The proposal specifies large parr or pre-smolt entering this facility at weights of up to 120 grams where they will remain until they are 300+ grams (for spring stocking) and 900+ grams (for fall stocking). The grow-out period in the post-smolt unit will significantly shorten the time fish spend in sea cages before harvest and allow the company to achieve its harvest production targets. This reduced time in saltwater will also provide a much easier way to manage biological and environmental challenges like sea lice, severe environmental conditions, and disease. When fish are ready for stocking, the large smolts will be loaded directly on well boats and taken to marine farming pens. Therefore, the facility is best situated close to seawater, so that the transfer to well boats is simplified.

# 1.2 Scope of Data Collection

Part I of this report includes temperature and salinity data. Data were collected between the dates February 16, 2018 and July 26, 2019, approximately 17 months. The data were collected to acquire a better understanding of the environmental conditions of the water adjacent to the proposed post-smolt facility. Data was collected from three locations along the shore next to the proposed facility.

Part II of this report displays results of a bathymetric survey. Bathymetric data were collected by SIMCorp on February 21, 2018.

Part III of this report is a current data report. Data were collected between the dates February 16, 2018 and March 21, 2018, approximately 33 days.

Part IV of this report includes a fish-and-fish-habitat benthic survey, which was conducted by video. Observations from the survey were used to construct a habitat map.

SW2017-128



### 2.0 CONTACT INFORMATION

### 2.1 Proponent

Company Name:	Cooke Aquaculture Inc.
Principal Contact:	Mitchell Dickie
Mailing Address:	Kelly Cove Salmon Ltd.
	669 Main St.
	Black's Harbour, NB
	E5H 1K1
Telephone:	(506) 755-5282
E-mail:	mitchell.dickie@cookeaqua.com

# 2.2 Project Management

Company Name:	SIMCorp Marine Environmental Inc.			
Principal Contact:	Bob Sweeney			
Mailing Address:	46 Milltown Blvd.			
	St. Stephen, New Brunswick, E3L 1G3			
Telephone:	(506) 467-9014			
Cellular:	(506) 469-0344			
Facsimile:	(506) 467-9503			
E-mail:	<u>bsweeney@simcorp.ca</u>			

#### 2.2.1 Project Team

The following table outlines the members of the project team and their contact information.

Personnel	Position	<b>Contact Information</b>		
Bob Sweeney	President & Sr. Project Manager	bsweeney@simcorp.ca		
Amanda Smith	Marine Environmental Biologist	asmith@simcorp.ca		
Marshall Elsemore	Marine Environmental Biologist	melsemore@simcorp.ca		
Joel McLeod	Field Technician	jmcleod@simcorp.ca		
Dave Hyslop	Project Manager - Freshwater	dhyslop@simcorp.ca		
Tara Daggett	Sr. Marine Environmental Biologist	tdaggett@simcorp.ca		

#### Table 1. Project Team Members



# PART I: TEMPERATURE, SALINITY, DISSOLVED OXYGEN

### 3.0 MATERIALS AND METHODS

#### 3.1 Buoy Placement

Three, yellow, navigation spars (Profile 1, Profile 2, and Profile 3) were set out along the shore next to the proposed post-smolt facility (Fig. 1). Profile 2 buoy was placed in line with the proposed location for the intake/discharge pipe(s). Profile 1 buoy was placed 250 m north of this and Profile 3 buoy was placed 250 m south of Profile 2 buoy. The coordinates for each placement are located in Table 1.

Logger	Latitude	Longitude
Profile 1	45° 09' 11.7"	67° 08' 25.8"
Profile 2	45° 09' 04.1"	67° 08' 21.8"
Profile 3	45° 08' 56.4"	67° 08' 17.9"

### Figure 1. Locations of loggers

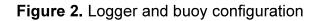


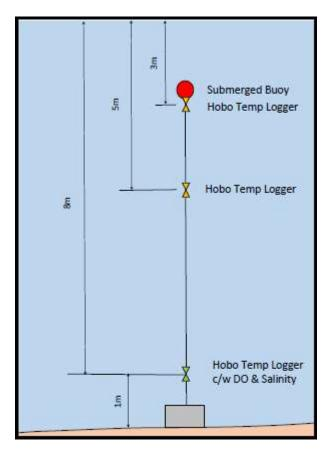
### 3.2 Logger Placement

Data-collecting loggers were placed on buoy lines as shown in Figure 2. A Star Oddi salinity logger and a HOBO dissolved oxygen logger were placed just above the anchor on the seafloor, placing the loggers approximately 1 m off the seafloor. A HOBO temperature



logger was placed approximately 5 m below the surface and another was placed approximately 3 m below the surface.





### 3.3 Data collection dates

February 16, 2018 was the first date of deployment; all loggers were set out on this date, except for the dissolved oxygen logger on Profile 1, which was not deployed until May 29, 2018. Dissolved oxygen and salinity loggers were collected on March 21, 2018 for uploading data; they were redeployed from March 28 to May 14, 2018 and redeployed on May 29 until July 13, 2018 when all loggers were retrieved. On August 17, 2018, the loggers were deployed again until retrieval and upload of data on February 12, 2019. On February 22, 2019, the loggers were deployed for the final time until retrieval on July 26, 2019. Unfortunately, the salinity logger deployed at profile station 1 was not found during the May 14, 2018 retrieval and the salinity logger at profile station 3 was not found during retrieval on February 12, 2019.



## 4.0 RESULTS AND OBSERVATIONS

The information collected by data logger is presented in graphical format in the following figures. Minimums and maximums are presented in tables following the graphs in each section.

#### 4.1 Temperature

Figure 3. Temperatures of the first profile station

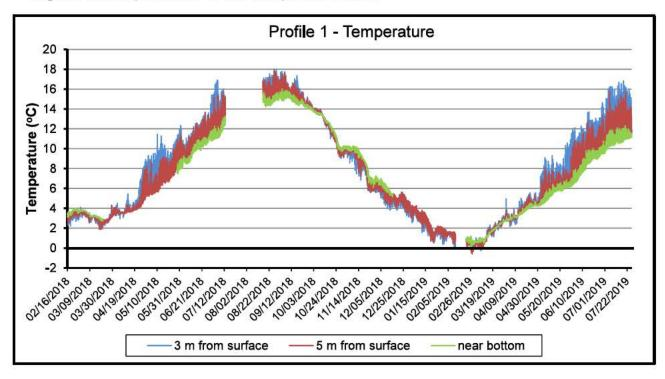
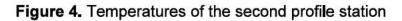


Table 3. Temperature minimums and maximums for first profile station

Temperature (°C)	3 m from surface	5 m from surface	bottom
Minimum	<b>-0.45</b> (27-Feb-19)	<b>-0.59</b> (28-Feb-19)	+0.08 (27-Feb-19)
Maximum	+17.99 (27-Aug-18)	+17.84 (27-Aug-18)	<b>+16.00</b> (4-Sep-18)





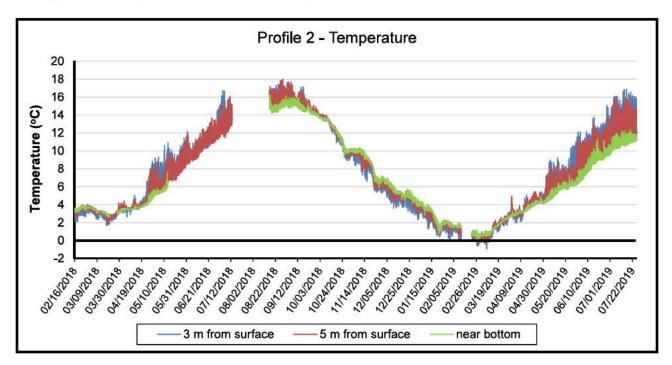
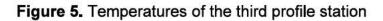


Table 4. Temperature minimums and maximums for second profile station

Temperature (°C)	3 m from surface	5 m from surface	bottom
Minimum	<b>-0.93</b> (8-Mar-19)	<b>-0.48</b> (28-Feb-19)	<b>-0.18</b> (27-Feb-19)
Maximum	+18.01 (29-Aug-18)	+17.96 (29-Aug-18)	<b>+16.30</b> (18-Aug-18)





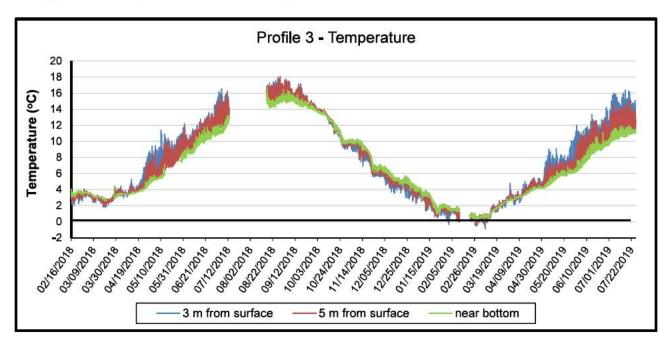


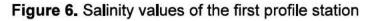
 Table 5. Temperature minimums and maximums for third profile station

Temperature (°C)	3 m from surface	5 m from surface	bottom
Minimum	<b>-0.87</b> (8-Mar-19)	<b>-0.48</b> (28-Feb-19)	<b>-0.06</b> (27-Feb-19)
Maximum	+18.08 (29-Aug-18)	+18.06 (29-Aug-18)	+16.60 (17-Aug-18)

Temperatures at all three profile stations followed expected seasonal patterns. Winter lows occurred in February or March and were slightly lower near the surface than at deeper depths, with differences of 0.53 (station 1) to 0.81°C (station 3). Minimum winter temperatures were below 0°C at all three profile stations with the exception of the bottom temperature at profile station 1. Summer highs occurred in August and were slightly higher in surface waters than at deeper locations, with differences of 1.48 (station 3) to 1.99°C (station 1).



### 4.2 Salinity



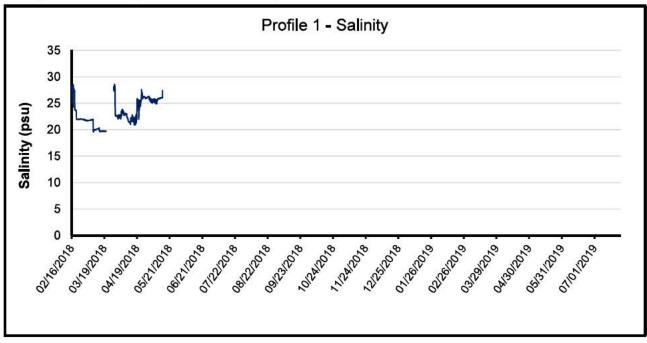
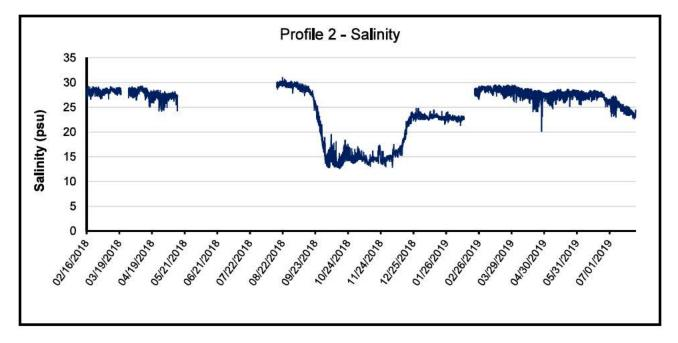
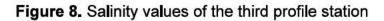
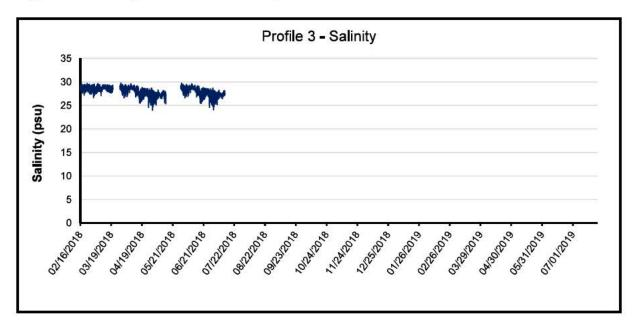


Figure 7. Salinity values of the second profile station









#### Table 6. Salinity values from the three profile stations

Salinity (psu)	Profile 1	Profile 2	Profile 3
Minimum	<b>19.64</b> (9-Mar-18)	12.65 (16-Oct-18)	<b>24.03</b> (30-Apr-18)
Maximum	28.60 (29-Mar-18)	<b>31_00</b> (22-Aug-18)	<b>29.79</b> (29-Mar-18)

Salinity values were in good agreement between stations 2 and 3 from the middle of February to the middle of May 2018, with values ranging between 24.0 and 29.5 psu. The salinity logger from station 1, however, did not track similar values or a similar pattern, thus it is questionable the logger was performing accurately. The logger from station 1 was lost before retrieval on May 14, 2018, so the data from this buoy only ranges from February 16 to March 21, 2018. The salinity at station 2 fluctuated considerably with lows of ~ 15 psu from early October to mid-December 2018 to highs of ~ 30 psu in mid-August to mid-September 2018. Unfortunately, the salinity logger for station 3 was lost after July 13, 2018 so there are few data to compare with station 2 and validate the measured values. However, the February-to-May salinity values for profile station 2 were similar in both 2018 and 2019, thus we believe the logger was functioning correctly and salinity values are quite variable at the Bayside location.



# 4.3 Dissolved Oxygen

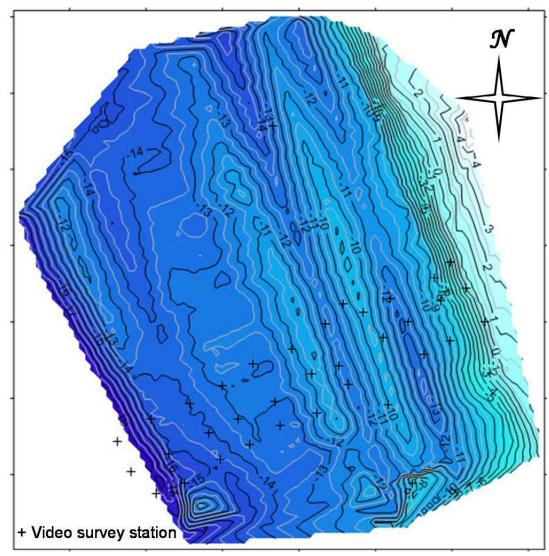
Dissolved-oxygen loggers did not perform as expected during the deployment period. Much of the dissolved-oxygen data for stations 1 and 2 appear to be unreliable. Data from profile station 1 were plagued by multiple negative values, an indication that the logger was not performing well. The data from station 2 also did not appear to be reliable. Station 3 yielded the most reasonable-looking data; however, it was still punctuated with precipitous declines that sometimes dipped below zero. The reason for this is unknown, but we hypothesize that the loggers, being deployed near the seafloor, were often dropped into the mud on the low tide, coating the sensors with mud and/or biofilms and rendering them dysfunctional. Because of their unreliable nature, data are not presented.



# PART II: BATHYMETRIC SURVEY

# 5.0 BATHYMETRIC SURVEY

During the bathymetric survey, depth data was collected using a Humminbird Helix 5 SI-GPS and Garmin sounder unit. Survey transects were spaced 50 m apart and covered a section of seafloor adjacent to the proposed Bayside facility. The sounder and GPS collected data as the vessel travelled the transect lines. Water depths were corrected for tidal stage using ReefMaster software to show water depths at low tide. Using Surfer<sup>®</sup> mapping software, a two-dimensional contour diagram (Fig. 9) was produced from this data. A full bathymetric map showing 0.5-m depth contours is available in Appendix A. Water depth ranged from approximately 0 m on the east where the surveyed area met the shore to 19 m in the offshore section of the area surveyed.



#### Figure 9. Bathymetry off Bayside (plan view)



# PART III: CURRENT DATA

### 6.0 CURRENT REPORT

### 6.1 Introduction

Current speed and direction data presented in this document were collected with the use of one (1), upward-facing, 500-kHz, Sontek Acoustic Doppler Current Profiler (ADP®, S/N M797), deployed by Marine Environmental Biologists Marshall Elsemore, B.Sc. and Joel McCleod, B.Sc. The ADCP unit was deployed on February 15 and retrieved on March 21 of 2018 for a total deployment period of 34 days.

# 6.2 Physical Location and Deployment

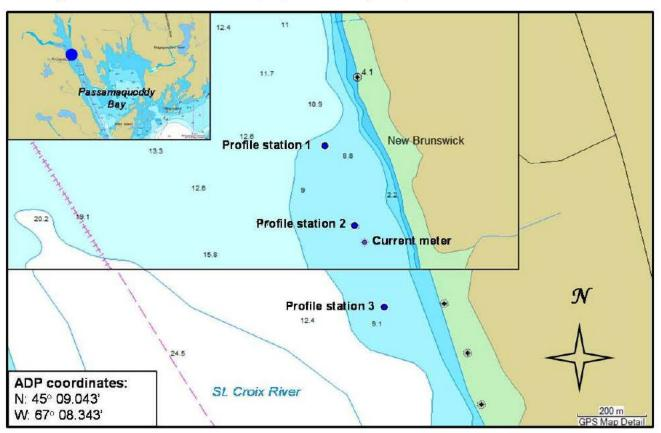
#### 6.2.1 Deployment Location & Site Conditions

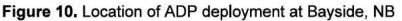
The Bayside ADP deployment location is situated along the eastern side of the St. Croix River leading into Passamaquoddy Bay, to the south of the Oak Bay/Oak Haven communities and west of Chamcook Lake. The site is sheltered from the east and the west by the land on either side of the river. The site is significantly exposed to the southsoutheast and the north-northwest (Fig. 10).

#### 6.2.2 Deployment Setup and Procedures

Calibration of the ADCP unit was performed at the Bayside Port wharf, approximately 1.1 km northwest of the deployment location. The calibration was conducted away from any ferro-magnetic materials or structures and immediately prior to the deployment, as per the manufacturer's instructions (ADP® Operation Manual, 2001). Following the calibration, the ADP unit was configured to record the current speed and direction of the water column in 1-m bins throughout the water column, averaging its recordings every fifteen (15) minutes (i.e., 200 pings each 1.5 seconds over 5 minutes and averaged every 15 minutes).







#### 6.2.3 Data Verification & Analyses

#### 6.2.3.1 Side-lobe Contamination

The ADP® unit primarily functions by collecting current velocities with each of three (3) beams, orientated 25 degrees from the vertical axis, in combination with the relative orientation of the transducer, to calculate the three-dimensional water velocity in each identified cell or depth bin (Acoustic Doppler Profiler, 2000), as demonstrated in Figure 11.

#### 6.2.3.2 Pitch and Roll QA/QC

Although the positions of the ADP beams are specifically configured to limit errors associated with the natural tilting of the unit during data collection (Symonds, 2006), part of the verification process for quality assurance and quality control (QA/QC) purposes is to ensure the instrument was not tipped at excessive angles for long periods of time. Therefore, pitch and roll measured by the ADP were plotted for the entire deployment period (Fig. 12) to assess the relative positioning of the beams in comparison to the surface. Pitch and roll of  $0 \pm 5$  degrees is generally considered as the optimal positioning of the ADP; however, it is not a strict threshold (pers. comm. with Sontek personnel). Any exceedances are noted and further examined. *SW2017-128* 



The pitch of the data was quite variable for the first six days of the deployment. On the sixth day, the surface buoy marking the location of the meter was sunk to prevent vandalism. We believe the surface buoy had been affecting the frame of the sea spider, which held the current meter, shifting its position. When the surface buoy was sunk, the pitch and roll stabilized. Although the pitch of the unit was outside of the ideal zone, for most of the deployment, the deviation from the ideal range was small and the data still passed all of the other trimming processes built into the SonUtils software. This would suggest that the data is usable.

Figure 11. Acoustic Doppler Profiler Beam Geometry

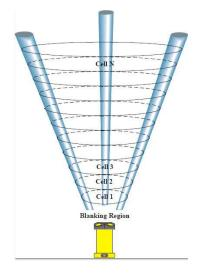
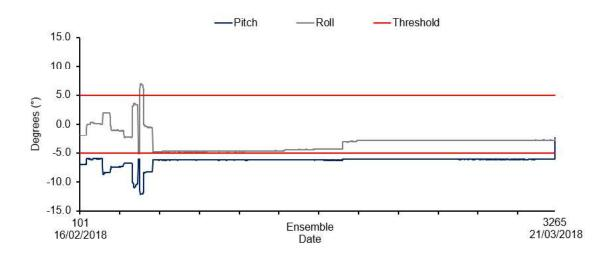


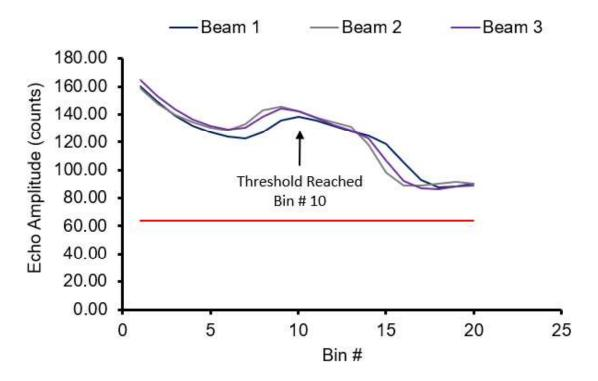
Figure 12. Pitch and roll (degrees) of the Sontek ADP® at Bayside, NB





#### 6.2.3.3 Echo Intensity QA/QC

Raw data were also verified with a beam check by plotting the average echo intensity for each depth bin for the four beams (Fig. 13). This QA/QC data trimming method evaluates the entire profile and identifies the range of valid data. The presence of a large peak generally indicates interference in the beams' echo intensity, such as a response to the surface, and likely represents the side-lobe contamination zone. Data near and past the peak should be discarded. The previously trimmed data from the Rmax equation were compared to the beams' echo intensity to ensure the data discarded corresponded with the bins in which the peak was observed. This ensures that data deemed unreliable due to side-lobe contamination or interference from obstructions are omitted from further analyses.



#### Figure 13. Beam check of the Sontek ADP® at Bayside, NB

#### 6.2.3.4 Trimmed Speed and Direction Data

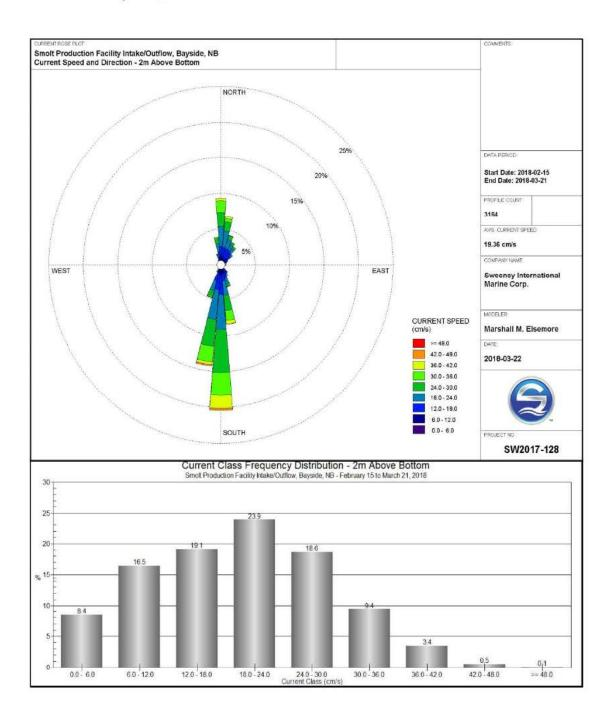
Once the data were trimmed based on the previously described QA/QC processes, the data were compiled into frequency distributions as current roses and histograms for current direction and speed, respectively, for every recorded depth (each 1-m depth bin) containing reliable data (Figs. 14 - 23). The depth-averaged frequency distribution of current direction and speed is also presented in Figure 27, and a summary of the data is also presented in Figure 29 and Table 8. Trimmed speed and direction data are presented in the supplementary material included with this report (Bayside.xls).



### 6.3 RESULTS

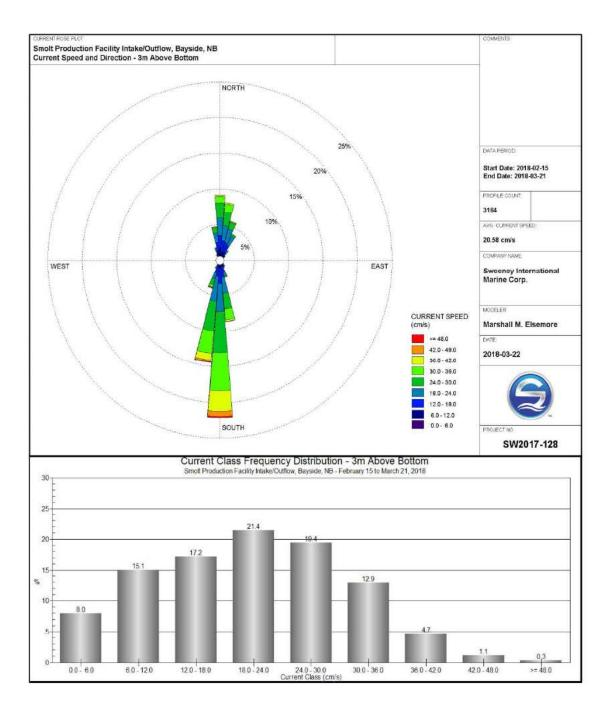
#### 6.3.1 Deployment Results

Figure 14. Frequency distribution of current speed and direction 2 m from the bottom at Bayside, NB



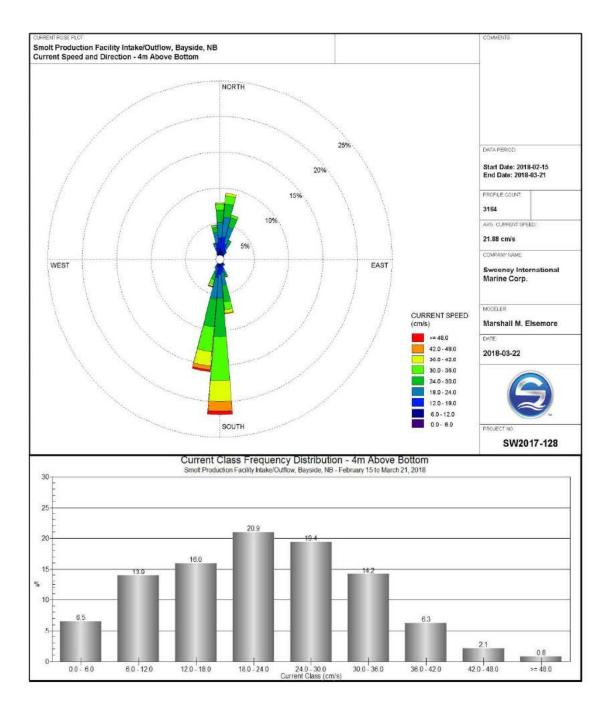


# Figure 15. Frequency distribution of current speed and direction 3 m from the bottom at Bayside, NB



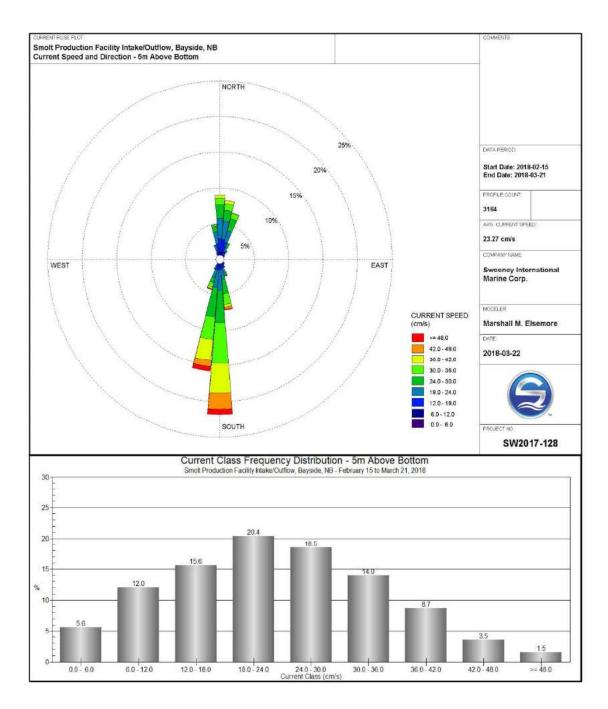


# Figure 16. Frequency distribution of current speed and direction 4 m from the bottom at Bayside, NB



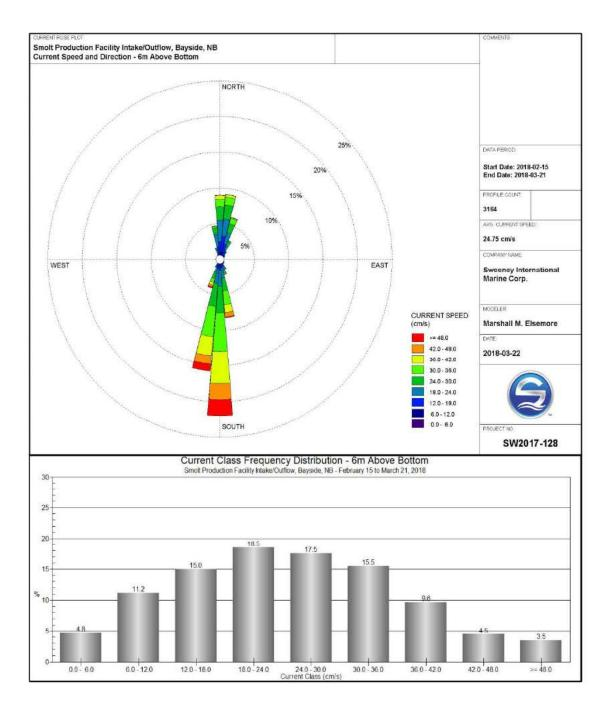


# Figure 17. Frequency distribution of current speed and direction 5 m from the bottom at Bayside, NB



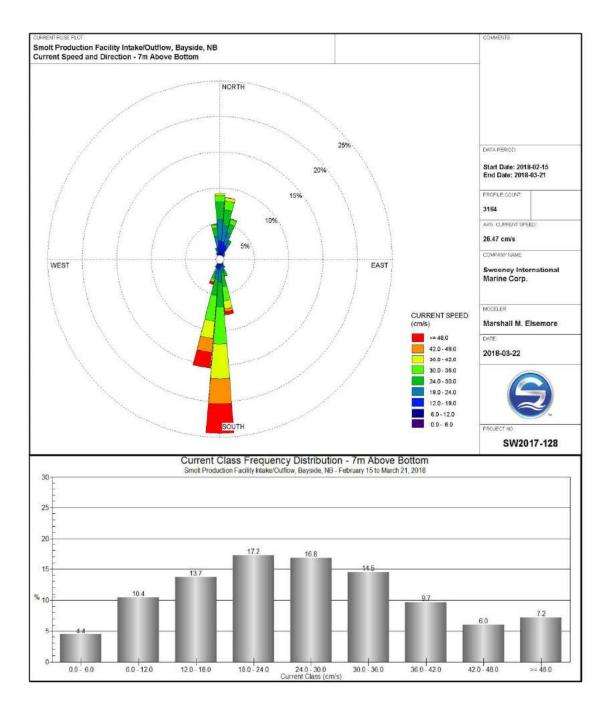


# Figure 18. Frequency distribution of current speed and direction 6 m from the bottom at Bayside, NB



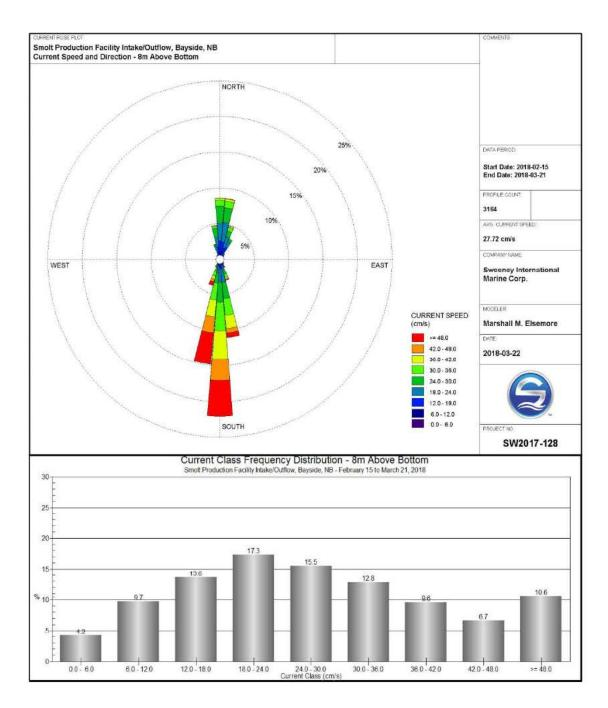


# Figure 19. Frequency distribution of current speed and direction 7 m from the bottom at Bayside, NB



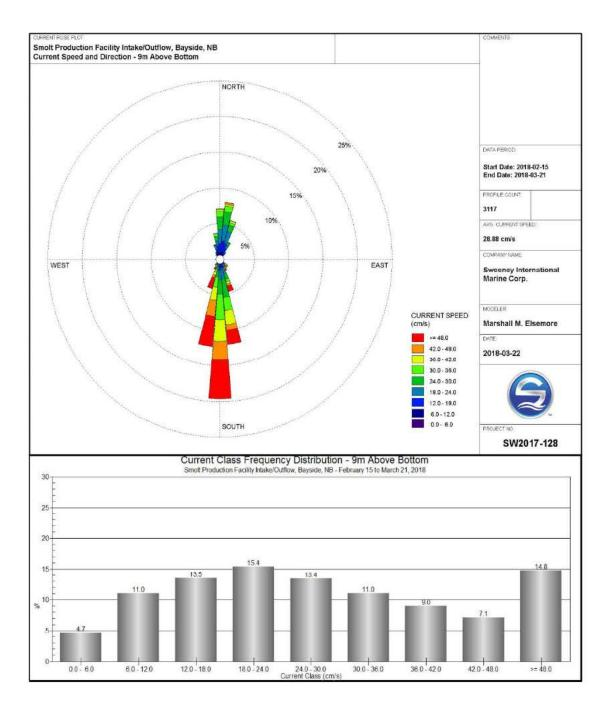


# Figure 20. Frequency distribution of current speed and direction 8 m from the bottom at Bayside, NB



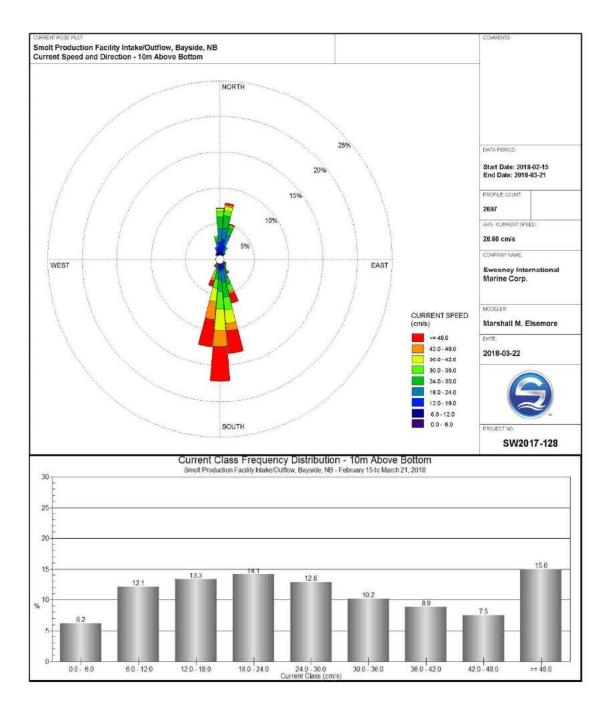


# Figure 21. Frequency distribution of current speed and direction 9 m from the bottom at Bayside, NB





# Figure 22. Frequency distribution of current speed and direction 10 m from the bottom at Bayside, NB





# Figure 23. Frequency distribution of current speed and direction 11 m from the bottom at Bayside, NB

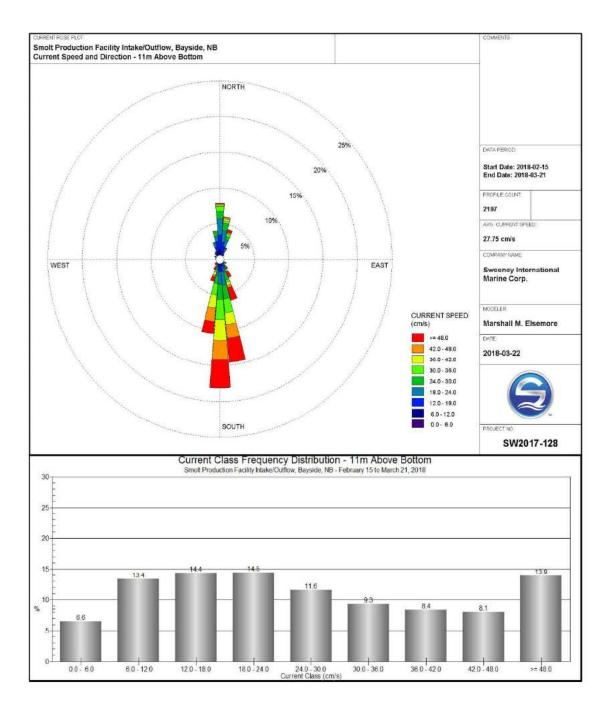
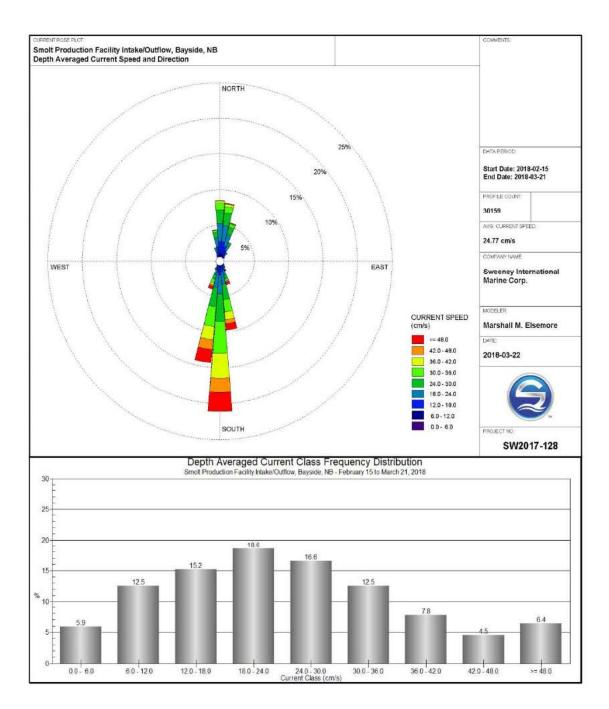




Figure 24. Depth-averaged frequency distribution of current speed and direction at Bayside, NB





May 2022

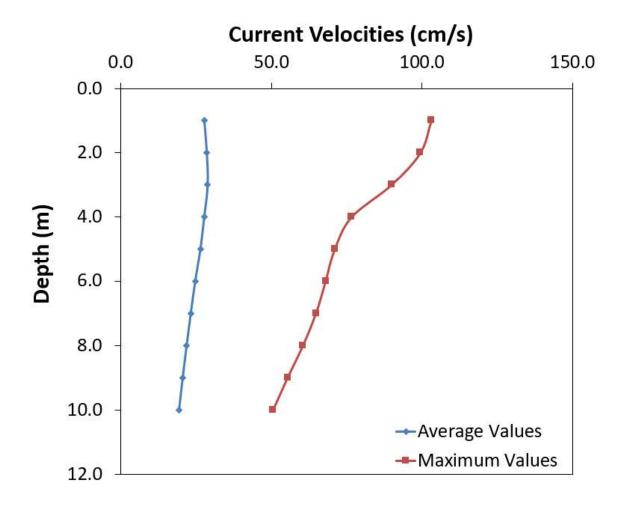
Table 7. Summary of current velocities and directions recorded in each depth cell throughout the water column at Bayside, NB

					Speed				Direction
Distance from Bottom (m)	Distance from Distance from Bottom (m) Surface (m)	Most Frequent (cm/s)	Minimum (cm/s)	Average (cm/s)	Maximum (cm/s)	< 5.0 cm/s (%)	< 10.0 cm/s (%)	> 35.0 cm/s (%)	Highest Frequency (°)
2	10	18.0 - 24.0	0.2	19.4	50.7	6.2	19.1	5.3	175-185
3	6	18.0 - 24.0	0.4	20.6	55.5	6.3	18.4	7.3	175-185
4	8	18.0 - 24.0	0.3	21.9	60.6	4.6	15.8	11.0	175-185
5	7	18.0 - 24.0	0.5	23.3	64.9	4.0	13.3	15.5	175-185
6	6	18.0 - 24.0	0.4	24.7	68.1	3.5	12.3	20.0	175-185
7	5	18.0 - 24.0	0.3	26.5	71.1	3.3	11.0	25.0	175-185
8	4	18.0 - 24.0	0.3	27.7	76.7	2.8	10.4	28.9	175-185
6	3	18.0 - 24.0	0.1	28.9	90	3.3	11.7	32.3	175-185
10	2	>= 48.0	0.4	28.6	99.5	3.9	11.8	28.3	175-185
n	1	18.0 - 24.0	0.3	27.8	103.1	3.6	10.4	22.2	175-185
Depth A	Depth Averaged	18.0 - 24.0	0.1	24.8	103.1	4.1	13.4	19.6	175-185

SW2017-128

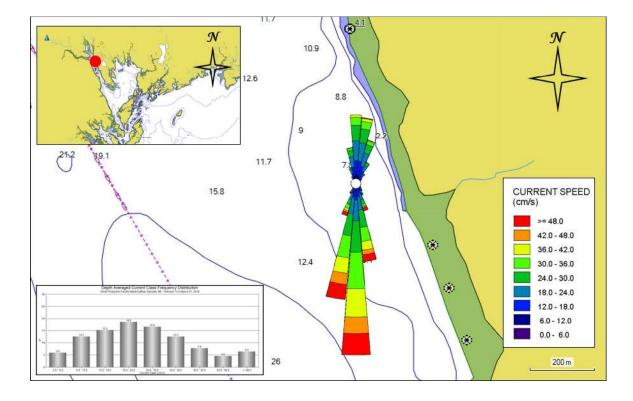


**Figure 25.** Average and maximum current velocities recorded in each depth cell throughout the water column at Bayside, NB





# **Figure 26.** Summary of depth-averaged current speeds and directions at Bayside, NB





# 6.4 Discussion

The petals on the current rose diagrams indicate the direction in which the current was flowing (i.e., if the broad ends of the petals point north, then the current was flowing to the north). The primary directions of water movement displayed by the current roses for most available depths at the Bayside location were similar to the depth-averaged current rose. Throughout most of the water column, from 2 m above bottom to just below the surface, the most common flow was toward the south, with categorical modes of 175 to - 185 degrees (Table 7). A weaker and less-frequent, reciprocal current flowed toward the north, due to tidal influences. Near the seafloor, the dominant current flow remained towards the south, but flow with a categorical mode of 165 - 175 degrees was also common.

The overall, average, current speed throughout the entire water column was 24.8 cm/s. Mean current speeds were 19.4 cm/s near bottom and 27.8 cm/s at the surface. The most frequently occurring speed class throughout the water column was 18.0 - 24.0 cm/s; current velocities below 10.0 cm/s were recorded 13.4% of the time. Current velocities below 5.0 cm/s were recorded 4.1% of the time, and current velocities above 35.0 cm/s were recorded 19.6% of the time. The highest, average, current speeds of 28.9 cm/s to 28.6 cm/s were in the upper 3 m of the water column (Fig. 25, Table 7). Lastly, Figure 26 gives a view of the overall current regime of the deployment location.





## 6.5 References

Acoustic Doppler Profiler (ADP®) Principles of Operation. November, 2000. SonTek / YSI.

- ADP® (Acoustic Doppler Profiler) Operation Manual. March, 2001. Firmware Version 7.1 SonTek/YSI.
- Symonds, D., 2006. QA/QC Parameters for Acoustic Doppler Current Profilers, Application Note Teledyne Instruments.



# PART IV: BENTHIC SURVEY

# 7.0 FISH AND FISH HABITAT

A visual survey of the benthos and flora and fauna present was undertaken by video to collect qualitative data of the physical and biological characteristics of fish habitat within the area offshore from the proposed Bayside facility. The presence and relative abundance of substrate type, flora, and fauna within the lease were documented, as best as could be ascertained from the video. The visibility was very poor during the video survey and video footage is often obscured by sediment or particulates in the water. Observations were made where possible.

The fish habitat survey carried out at the Bayside location revealed:

- Silt/mud was the most common substrate observed
- Within the survey area, a total of 10 sea urchins were noted, 10 unidentified sponges were counted, 2 sea stars were documented, and several barnacles and a few molluscs were identified during the survey.
- No species identified as at risk by the Canadian *Species at Risk Act* were noted during the survey

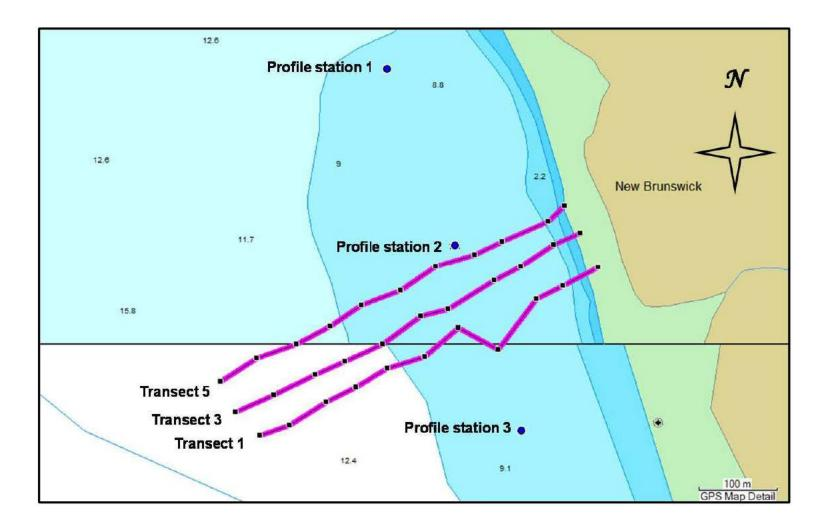
## 7.1 Video Survey

The benthic fish-habitat survey by video drop camera was conducted at stations along three transect lines run in a shore-to-offshore direction on February 26, 2018 (Fig. 30).

#### 7.1.1 Sampling Locations

Video sampling stations were surveyed in three, 500-m transects with 50 m between stations running away from the shoreline. Originally 5 transects were proposed, but only transects 1, 3, and 5 were surveyed due to the poor visibility and the assumption that conditions would be similar along transects 2 and 4. The stations covered the entire area containing the proposed dock and pipe infrastructure for the water intake (Fig. 27). A total of 33 stations were surveyed by video, and the presence and relative abundance of dominant substrate type, flora, and fauna were documented.

Figure 27. Marine chart data adjacent to a planned post-smolt facility proposed for construction in Bayside, including the locations of the data loggers and video stations



SW2017-128



## 7.1.2 Methods

Underwater video footage at stations within the area of the proposed lease was collected using a JW Fishers underwater video camera and recorder, mounted on an aluminum frame and oriented vertically. A minimum of 1 minute of bottom time was recorded at the accessible sampling locations. A 0.0625-m<sup>2</sup> (25 x 25 cm) quadrat was used for a scale reference. Live video footage from the underwater camera was recorded using a JW Fishers Digital Video Recorder (DVR) built into a VRM-1 Video Recorder and Monitor System with a GPS interface, to allow for coordinate position to be overlaid onto the video.

The video footage was reviewed and analyzed by SIMCorp, noting observations of substrate type, fauna, flora, and other features at each station. Still images of the video footage were captured where visibility allowed (Appendix B), and seafloor observations from the video stations were used to conduct the fish habitat survey. A habitat map was then constructed, using the seafloor observations. Tables 8 and 9 include the substrate and benthic indicator observations from the baseline sampling stations. Coordinates recorded in tables 8 and 9 were taken from the location where the camera frame first impacted the seafloor.

Ratings of video quality are on a scale of 1 to 4. A value of 1 indicates poor video quality with no recognition of sediment surface indicators. A video rated as 2 resulted in better visual identification; however, determination of sediment condition is poor. A rating of 3 represents improved video quality, but the smaller items may be indistinguishable; and a rating of 4 signifies a high-quality video with easy identification of animals and substrate conditions. Video quality is influenced by factors including, but not limited to, current speed, type of seafloor, presence of marine snow, and turbidity. For Bayside, murky water and the presence of a soft, muddy seafloor resulted in poor video quality. Raw video footage is available on the DVD provided with this report.

# 7.2 Results and Observations of Fish Habitat Survey

The seafloor appeared to be largely composed of featureless mud. The water was fairly murky, especially near the seafloor, reducing visibility, and when the camera frame impacted the seafloor, clouds of sediment were propelled into the water column, further reducing visibility. The seafloor was barely discernible (or not at all) just prior to impact of the camera frame, suggesting that turbidity was highest just above the seafloor. However, the camera can have trouble focusing on the seafloor when visibility is reduced and the seafloor has no distinguishing features, such as a smooth layer of mud.

No *Beggiatoa*-like bacterial matting was observed within the surveyed area per se; however, the visibility was such that it is questionable if a mat could be identified if present. The sediment often appeared quite sticky (as it stuck to the camera frame), and clods of sediment were visible passing in front of the camera. This can be indicative of organic matter in or on the sediment. Biofilms and microbes likely thrive as a mat on the sediment. When disturbed by the camera frame, chunks of this carpet were visible in the water column.



Sediment within the survey area consisted mainly of mud/silt/clay. Only 4 of the 33 stations (i.e., 12%) were characterized as having hard seafloor; these were all near shore. Stations classified as hard bottom were characterized by seafloor containing a mixture of larger grain sizes, such as boulder, cobble, and gravel.

Crustose algae were recorded at 1 station only (transect 3 - 0 m). The only other macroalgae noted were bladderwrack, rockweed, an unidentified alga (transect 1 - 0 m), and one plant of kelp (transect 1 - 50 m). Other species noted within the survey area included a total of 10 sea urchins, 10 unidentified sponges, 2 sea stars, several barnacles, and a periwinkle. All of these animals were from transects 1 and 3. No species identified as at risk by Canada's *Species at Risk Act* were noted during the survey; however, visibility was very poor. A full species list can be found in Table 10.

Observations from the seafloor footage of the proposed lease boundaries were plotted with a drawing program (i.e., Canvas X 2018). Icons were added to the habitat map to indicate the type of seafloor observed during the baseline assessment. The habitat map is located in Appendix C.



#### Table 8. Baseline video observations of substrate type from the Bayside survey, February 26, 2018

Transact	Latituda	Laurathiada	Denth		Midee	E.				Sub	strate						
Transect	Latitude	Longitude (dd mm.mmm)	Depth (m)	Time	Quality	Figure #	Primary <sup>1.</sup>				Des	criptors					Comments and Observations
5) -	(aa mininini)	(aa mininini)	(11)		Quanty	1.15	> 50% (hard/soft)	Rockwall	Bedrock	Boulders	Rubble	Cobble	Grave	Sand	Mud/Silt Organic	Organic	
0 m	N 45 09.0558	W 67 08.2220	4	10:22	3	B-1	Hard			15%		35%	50%				Shell debris minimal
50 m	N 45 09.0412	W 67 08.2522	N/A	10:28	2	B-2	Hard		45%			10%			45%		Thin mud layer over hard bottom
100 m	N 45 09.0275	W 67 08.2928	16	10:36	1		Soft		2 2					l i	100%		Visibility poor
150 m	N 45 09,0183	W 67 08,3203	14	10:42	1		Soft		2						100%		Visibility poor
200 m	N 45 09,0123	W 67 08,3578	13	10:47	1		Soft								100%		Visibility very poor
250 m	N 45 08,9957	W 67 08,3906	14	10:52	1		Soft								100%		Visibility very poor
300 m	N 45 08.9858	W 67 08.4372	15	10:58	1		Soft								100%		Visibility very poor
350 m	N 45 08.9712	W 67 08.4615	16	11:03	1		Soft								100%		Visibility very poor
400 m	N 45 08.9436	W 67 08.5267	19	11:09	1		Soft								100%		Visibility very poor
450 m	N 45 08.9329	W 67 08.5578	20	11:16	1		Soft								100%		Visibility poor
500 m	N 45 08,9546	W 67 08,4821	16	11:24	1		Soft		2						100%		Visibility very poor

<sup>1</sup>Hard bottom was indicated when the camera frame hit or impacted the substrate rather than sinking into the substrate. This may include bedrock, boulder, rubble, cobble, gravel, or hard-packed finer substrates consisting of mud, sand, and/or silt. Soft bottom was reported when the camera frame sank into the substrate or silt was disturbed upon impact with the camera frame, indicating a softer, more loosely packed mud, sand, or silt. Substrate descriptions are visual estimations of surface coverage.

	1 adds rate	The second states	Death		Midaa												
Transect 3	Latitude	Longitude (dd mm.mmm)	Depth (m)	Time	Quality	Figure #	Primary <sup>1.</sup>				Des	criptors		2			Comments and Observations
Ŭ		(dd minimin)	(11)		Quanty	"	> 50% (hard/soft)	Rockwall	Bedrock	Boulders	Rubble	Cobble	Grave	Sand	Mud/Silt	Organic	
0 m	N 45 09.0767	W 67 08.2406	4	11:50	3	B-3	Hard					40%	50%	10%			
50 m	N 45 09.0659	W 67 08.2647	10	11:57	1		Soft							1	00%		Visibility very poor
100 m	N 45 09.0542	W 67 08.2989	13	12:02	1		Soft						1	1	00%		Visibility very poor
150 m	N 45 09,0429	W 67 08.3309	12	12:06	1		Soft								100%		Visibility very poor
200 m	N 45 09.0207	W 67 08.3716	12	12:12	1		Soft								100%		Visibility very poor
250 m	N 45 09.0187	W 67 08.3967	12	12:18	1		Soft								100%		Visibility very poor
300 m	N 45 08.9900	W 67 08.4288	13	12:29	1		Soft						1		100%		Visibility very poor
350 m	N 45 08.9883	W 67 08.4717	13	12:39	1		Soft								100%		Visibility very poor
400 m	N 45 08.9790	W 67 08.5033	14	12:47	1		Soft								100%		Visibility very poor
450 m	N 45 08.9652	W 67 08.5408	16	12:52	1		Soft								100%		Visibility very poor
500 m	N 45 08.9526	W 67 08.5755	18	13:09	1		Soft					i i	1 1		100%		Visibility very poor

<sup>1</sup>Hard bottom was indicated when the camera frame hit or impacted the substrate rather than sinking into the substrate. This may include bedrock, boulder, rubble, cobble, gravel, or hard-packed finer substrates consisting of mud, sand, and/or silt. Soft bottom was reported when the camera frame sank into the substrate or silt was disturbed upon impact with the camera frame, indicating a softer, more loosely packed mud, sand, or silt. Substrate descriptions are visual estimations of surface coverage.

SW2017-128

	Latituda	Sec. Minda	Denth		Midaa	<b>F</b> irmon				Sub	strate						
Fransect	Latitude	Longitude (dd mm.mmm)	Depth (m)	Time	Quality	Figure #	Primary <sup>1</sup>				Des	criptors					Comments and Observations
	(aa minamini)	(du mm.mm)	(iii)		Quanty	"	> 50% (hard/soft)	Rockwall	Bedrock	Boulders	Rubble	Cobble	Gravel	Sand	Mud/Silt	Organic	
0 m	N 45 09,0957	W 67 08,2556	N/A	13:32	2	B-4	Hard			5%		80%	15%		4. 17		
50 m	N 45 09.0926	W 67 08.2801	9	13:36	1		Soft								100%		Visibility poor
100 m	N 45 09.0732	W 67 08.3122	10	13:41	1		Soft								100%		Visibility poor
150 m	N 45 09.0626	W 67 08.3486	N/A	13:45	1		Soft								100%		Visibility poor
200 m	N 45 09.0539	W 67 08.3745	9	13:50	1		Soft						jj		100%		Visibility poor
250 m	N 45 09,0392	W 67 08,4192	10	13:55	1		Soft								100%		Visibility poor
300 m	N 45 09.0357	W 67 08.4580	11	13:59	1		Soft								100%		Visibility poor
350 m	N 45 09.0144	W 67 08.4858	12	14:04	1		Soft						)		100%	1	Visibility poor
400 m	N 45 09,0022	W 67 08,5208	13	14:08	1		Soft								100%		Visibility poor
450 m	N 45 08.9899	W 67 08.5579	15	14:12	1		Soft						1		100%		Visibility poor
500 m	N 45 08.9761	W 67 08.5934	16	14:17	<u></u>		Soft						()		100%		Visibility poor

<sup>1</sup>Hard bottom was indicated when the camera frame hit or impacted the substrate rather than sinking into the substrate. This may include bedrock, boulder, rubble, cobble, gravel, or hard-packed finer substrates consisting of mud, sand, and/or silt, Soft bottom was reported when the camera frame sank into the substrate or silt was disturbed upon impact with the camera frame, indicating a softer, more loosely packed mud, sand, or silt. Substrate descriptions are visual estimations of surface coverage.

# Table 9. Baseline video observations of benthic indicators from the Bayside survey, February 26, 2018

Townson	1.000.000	The second se	Death	Andres	Ciana and			Ben	thic Indi	cators				Other Benthic Descriptors or Observations	
Fransect	Latitude	Longitude (dd mm.mmm)	Depth (m)	Video Quality	Figure #	Bac	teria	Off	Shell	Musse	Sed.	Flora	(%)	E	Comments and Observations
- 2		(aa minaminin)	(11)	Quanty		P/A	%         Gas         Debris         Shells         Colour         Crustose         Other         Fauna (Abundance)								
0 m	N 45 09.0558	W 67 08.2220	4	3	B-1	Α	0%	A	Ρ	A	Grey		< 5%	Barnacles (common), unidenitfied sponge (2), periwinkle (1)	Fucus (1), Ascophyllum (1), Unidentified macroalga (1)
50 m	N 45 09.0412	W 67 08.2522	N/A	2	B-2	Α	0%	Α	Ρ	Α	Brown		< 1%	Unidentified bivalve (1), green sea urchin (10), northern sea star (1), unidentified sponge (2)	Saccharina latissima (1)
100 m	N 45 09.0275	W 67 08 <u>.</u> 2928	16	1		N/A	N/A	N/A	N/A	N/A	Brown				clods of sediment stirred up by impact with frame, sticky sediment marine snow
150 m	N 45 09.0183	W 67 08.3203	14	1		N/A	N/A	N/A	N/A	N/A	Brown				clods of sediment stirred up by impact with frame, sticky sediment
200 m	N 45 09 <u>.</u> 0123	W 67 08.3578	13	1		N/A	N/A	N/A	N/A	N/A	Brown				clods of sediment stirred up by impact with frame, sticky sedimen
250 m	N 45 08 <u>.</u> 9957	W 67 08.3906	14	1		N/A	N/A	N/A	N/A	N/A	Brown				clods of sediment stirred up by impact with frame
300 m	N 45 08 <u>-</u> 9858	W 67 08.4372	15	1		N/A	N/A	N/A	N/A	N/A	Brown				clods of sediment stirred up by impact with frame
350 m	N 45 08.9712	W 67 08.4615	16	1		N/A	N/A	N/A	N/A	N/A	Brown				clods of sediment stirred up by impact with frame
400 m	N 45 08.9436	W 67 08.5267	19	1		N/A	N/A	N/A	N/A	N/A	Brown				clods of sediment stirred up by impact with frame
450 m	N 45 08.9329	W 67 08.5578	20	1		N/A	N/A	N/A	N/A	N/A	Brown				clods of sediment stirred up by impact with frame
500 m	N 45 08 <u>.</u> 9546	W 67 08.4821	16	1		N/A	N/A	N/A	N/A	N/A	Brown				clods of sediment stirred up by impact with frame

Note: Percent coverage of bacteria and other benthic observations of flora are visual estimations of surface coverage.

Benthic Indicators: A or "Absence" represents < 5 % coverage of bacteria. P or "Presence" represents ≥ 5 % coverage of bacteria.



Transect	Latitude	Longitude	Depth	Video	Figure			Ben	thic Indi	cators				Other Benthic Descriptors or Observations	
3	(dd mm.mmm)		(m)	Quality		Bac P/A	teria %		Shell Debris	Mussel Shells	Sed. Colour	Flora Crustose	· /	Fauna (Abundance)	Comments and Observations
0 m	N 45 09.0767	W 67 08.2406	4	3	B-3	A	0%	A	Ρ	А	Brown	30%		Unidentified sponges (6), common sea star (1)	
50 m	N 45 09.0659	W 67 08.2647	10	1		N/A	N/A	N/A	N/A	N/A	Brown				clods of sediment stirred up by impact with frame
100 m	N 45 09.0542	W 67 08.2989	13	1		N/A	N/A	N/A	N/A	N/A	Brown				clods of sediment stirred up by impact with frame, marine snow
150 m	N 45 09.0429	W 67 08.3309	12	3		N/A	N/A	N/A	N/A	N/A	Brown				clods of sediment stirred up by impact with frame, marine snow
200 m	N 45 09.0207	W 67 08.3716	12	1		N/A	N/A	N/A	N/A	N/A	Brown				clods of sediment stirred up by impact with frame, marine snow
250 m	N 45 09.0187	W 67 08.3967	12	1		N/A	N/A	N/A	N/A	N/A	Brown				clods of sediment stirred up by impact with frame, marine snow
300 m	N 45 08.9900	W 67 08.4288	13	1		N/A	N/A	N/A	N/A	N/A	Brown				clods of sediment stirred up by impact with frame, marine snow
350 m	N 45 08,9883	W 67 08.4717	13	1		N/A	N/A	N/A	N/A	N/A	Brown				clods of sediment stirred up by impact with frame, marine snow
400 m	N 45 08,9790	W 67 08,5033	14	1		N/A	N/A	N/A	N/A	N/A	Brown				clods of sediment stirred up by impact with frame, marine snow
450 m	N 45 08.9652	W 67 08.5408	16	1		N/A	N/A	N/A	N/A	N/A	Brown				clods of sediment stirred up by impact with frame, sticky sedime
500 m	N 45 08.9526	W 67 08.5755	18	1		N/A	N/A	N/A	N/A	N/A	Brown				clods of sediment stirred up by impact with frame

Note: Percent coverage of bacteria and other benthic observations of flora are visual estimations of surface coverage.

Benthic Indicators: A or "Absence" represents < 5 % coverage of bacteria. P or "Presence" represents ≥ 5 % coverage of bacteria.

Latitude

(dd mm\_mmm) N 45 09.0957

N 45 09.0926

N 45 09.0626

N 45 09.0539

N 45 09 0392

N 45 09.0357

N 45 09.0144

N 45 09.0022

N 45 08.9899

N 45 08.9761

W 67 08.4858

W 67 08,5208

W 67 08.5579

W 67 08.5934

12

13

15

16

1

1

1

1

Transect

5

0 m 50 m

100 m

150 m

200 m 250 m

300 m

350 m

400 m

450 m

500 m

	Longitude	Depth	Video	Figure			_	thic Indi	and the state of t			 Other Benthic Descriptors or Observations	
)	(dd mm_mmm)		Quality	#	Bac	teria %	Off Gas	Shell Debris	Musse Shells	Sed, Colour	Flora Crustose	 Fauna (Abundance)	Comments and Observations
	W 67 08.2556	N/A	2	B-4	A	0%	Α	Ρ	А	Brown			
	W 67 08.2801	9	1		N/A	N/A	N/A	N/A	N/A	Brown			
	W 67 08,3122	10	1		N/A	N/A	N/A	N/A	N/A	Brown			clods of sediment stirred up by impact with frame
1	W 67 08.3486	N/A	1		N/A	N/A	N/A	N/A	N/A	Brown			sediment sticky,clods of sediment stirred up by impact with frame
•	W 67 08.3745	9	1		N/A	N/A	N/A	N/A	N/A	Brown			clods of sediment stirred up by impact with frame
1	W 67 08.4192	10	1		N/A	N/A	N/A	N/A	N/A	Brown			sediment sticky, clods of sediment stirred up by impact with frame
	W 67 08.4580	11	1		N/A	N/A	N/A	N/A	N/A	Brown			sediment sticky, clods of sediment stirred up by impact with frame

Note: Percent coverage of bacteria and other benthic observations of flora are visual estimations of surface coverage.

Benthic Indicators: A or "Absence" represents < 5 % coverage of bacteria. P or "Presence" represents ≥ 5 % coverage of bacteria.

N/A N/A

N/A N/A N/A

N/A N/A N/A

N/A N/A

N/A N/A

N/A N/A

N/A

N/A

N/A

N/A

N/A

N/A

Brown

Brown

Brown

Brown

sediment sticky, clods of sediment

stirred up by impact with frame clods of sediment stirred up by

impact with frame clods of sediment stirred up by

impact with frame clods of sediment stirred up by

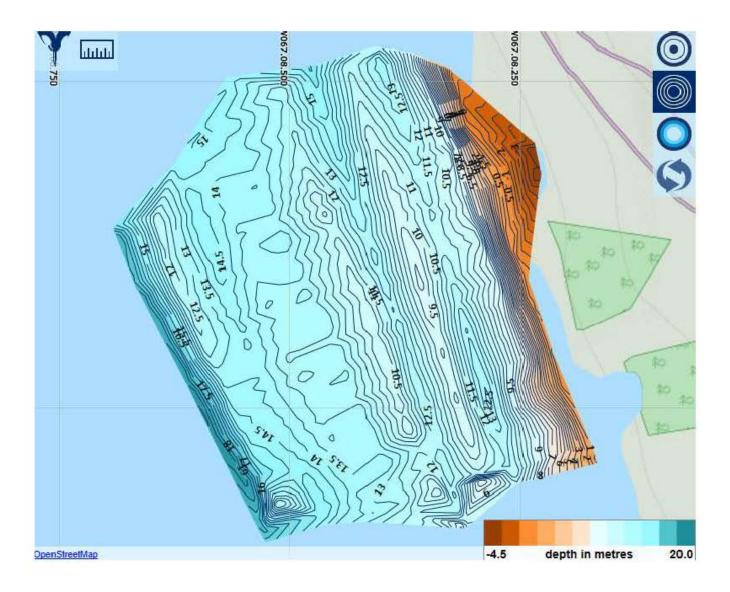
impact with frame



**Table 10.** List of flora and fauna observed within the lease boundaries during the benthic video survey of Bayside

Species	Count
Ascophyllum nodosum	1
Fucus sp.	1
Sacchrina latissima	1
unidentified a <b>l</b> ga	1
unidentified sponge	10
Littorina littorea	1
unidentified bivalve	1
Strongylocentrotus droebachiensis	10
Leptasterias muelleri	1
Asterias rubens	1
Semibalanus balanoides	> 20

APPENDIX A Bathymetric map with 0.5-m isobaths



APPENDIX B Still images from benthic video



Transect 1 – 50 m



Transect 1 – 0 m

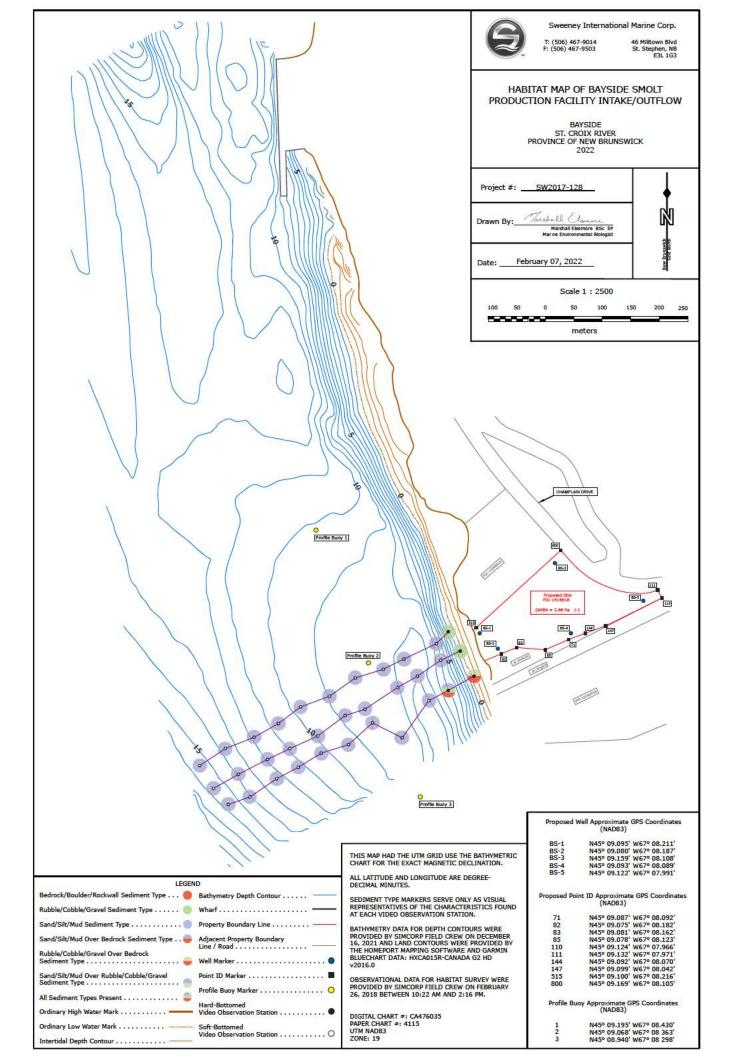
Transect 3 – 0 m



Transect 5 – 0 m



APPENDIX C Habitat Map



Sweeney International Marine Corp. 46 Milltown Blvd. St. Stephen, NB E3L 1G3

SIMCorp Environmental Sciences Lab 120 Milltown Blvd. St. Stephen, NB E3L 1G6



May 2022



Appendix H Archaeology Reports Archaeological Impact Assessment: Bayside Post-Smolt Production Facility Archaeological Impact Assessment, Charlotte County, New Brunswick



Prepared by: Chelsea Colwell-Pasch, RPA Senior Archaeologist and Project Manager

May 27, 2019

#### AFRP No: 2019NB10

#### Prepared for:

David Hyslop Sweeney International Marine Corp. 46 Milltown Boulevard, St. Stephen, NB E3L 1G3

#### Submitted by:

Colbr Consulting Inc. 31 Mill Street Fredericton, NB E3A 4L5

# TABLE OF CONTENTS

LIST OF FIGURES	ii
EXECUTIVE SUMMARY	1
INTRODUCTION	2
PROPOSED PROJECT	2
PROJECT AREA	3
Physical Description	3
Past and Present Land Use	4
METHODOLOGY	5
Preliminary Field Investigation	5
FINDINGS	6
RESOURCE SIGNIFICANCE AND INTEGRITY EVALUATION	8
IMPACT IDENTIFICATION AND ASSESSMENT	8
CONCLUSION AND RECOMMENDATIONS	8
REFERENCES CITED	9
APPENDIX A: Figures	10

# LIST OF FIGURES

Cover	View of the PDA from the shoreline of the St. Croix Watershed; facing East (C. Colwell-Pasch 2019).	Cover
Figure 1	SIM Corp plans of the PDA location in Charlotte County, New Brunswick (SIM Corp. 2019).	11
Figure 2	Project Plan Aerial Image Overlay showing drilling targets for 5 proposed well locations. (Google Earth 2019; Adapted by C. Colwell-Pasch 2019).	12
Figure 3	SIM Corp. plans of the PDA in Charlotte County, New Brunswick (Plans provided by SIM Corp. 2019).	13
Figure 4	GNB open source LiDAR of the PDA depicting the paleo-shorelines (blue), an old road (green), old possible quarry (yellow) and possible historic foundations (red) (GeoNB 2019: hillshade_dtm_1m_utm19_e_14_100; Adapted by C. Colwell-Pasch 2019).	14
Figure 5	Predictive model of the PDA, circled in red; note the gradual slope (yellow) up towrads the road from the shores cliff line and terraces (in white) (Provided by ASB 2019).	15
Figure 6	Aerial map with pedestrian survey GPS track log (Blue), noting Terraces 1-4 and the four test pit polygons and two historic foundations (one waypoint marked DEPRESSION1) (Google Earth 2019; Modified by C. Colwell-Pasch 2019).	16
Figure 7	St. Croix Island as charted by Samuel de Champlain in 1607 (BNF 2019).	17
Figure 8	Terrace 1 along the top of the shoreline cliff; facing South (C. Colwell-Pasch 2019).	18
Figure 9	Terrace 2 just below Well No. 2's built up road; facing South. Note stream and neighbors cleared PID (C. Colwell-Pasch 2019).	18
Figure 10	Terrace 3 between Well No. 2's road and an unused road halfway up the PID from the shore to the road; facing North (C. Colwell-Pasch 2019).	19
Figure 11	Terrace 4 along the top of the PID near Champlain Road; facing East (C. Colwell-Pasch 2019).	19

Figure 12	An old, overgrown road off Champlain Road into the Southeast corner of the PID; facing Northwest (C. Colwell-Pasch 2019).	20
Figure 13	A piece of water-rolled white-refined-earthenware found along the littoral zone of the survey (C. Colwell-Pasch 2019).	20
Figure 14	An historic stone foundation ~7m wide by 12m long found in Terrace 3; facing Northeast (C. Colwell-Pasch 2019).	21
Figure 15	A depression in the wet area near Terraces 3 and 4 that filled with water and may possibly be another foundation; facing East (C. Colwell-Pasch 2019).	21
Figure 16	Berms from the creation of a network of roadways through the PID to associated Wells show glacial till as archaeological bottom on Terrace 3; sand is evident in Terrace 4 (C. Colwell-Pasch 2019).	22
Figure 17	Possible old quarry in Terrace 3 of the PDA along the southern property line; facing Northwest (C. Colwell-Pasch 2019).	22
Figure 18	Historic GNB aerial photograph of the PDA in 1951 depicting a possible quarry (red), old road (green) and foundation area (blue) (GNB 2019: 1951-2252-213; Adapted by C. Colwell-Pasch 2019).	23

## **Executive Summary**

In May of 2019, Colbr Consulting Inc. (Colbr) conducted a pedestrian survey Archaeological Impact Assessment (AIA) for Sweeney International Marine Corp.'s (SIM Corp.) construction of a Post-Smolt Production Facility and associated Water Supply Source Assessment (hereafter WSSA) Environmental Impact Assessment (EIA) for Kelly Cove Salmon Ltd. in Bayside, New Brunswick in Charlotte County on the St. Croix River Watershed. The purpose of the AIA is to determine if archaeological or heritage resources fall within the PDA and will be impacted by construction. This AIA was conducted in compliance with Archaeological Services Branch (ASB), Department of Tourism, Heritage, and Culture standards and followed *The Guidelines and Procedures for Conducting Professional Archaeological Assessments in New Brunswick* (hereafter referred to as the Guidelines) (Archaeological Services 2012). This evaluation was necessary in order to meet the requirements of the *Heritage Conservation Act* (2010). All work was carried out in consultation with ASB and SIM Corp.

A pedestrian survey AIA for this project was completed in May 2019 by Colbr. A total of 4 Terraces (flat, elevated areas on current or paleo shorelines) were observed in the field and verified by LiDAR and predictive modelling. Recommendations consist of ~130 test pits (TPs); 50 in the 5m grid and 80 in the 10m grid, within the Project Development Area (PDA) as well as two 1m X 1m units to be placed in the identified historic foundation. Near the historic foundation is a possible old aggregate quarry which is visible on both LiDAR and historic GNB aerial photos. Littoral surveying was conducted for archaeological resources and neither Pre-contact artifacts were found nor any Historic artifacts of cultural significance (one water-rolled ceramic fragment). Evidence of significant grading, roadway construction and well drilling were evident within the PDA prior to the AIA. Additionally, an old roadway from Champlain Road into the Southeast corner of the PID was evident. The PDA is located approximately 2.5kms northeast of Isle St. Croix, an International Historic Site of earliest French occupation dating to 1604.

Colbr Consulting, Inc. recommends an additional AIA prior to construction (ie. sub-surface testing and excavation) to determine the presence/absence of archaeological resources on the four Terraces and to determine the significance of the foundation. Only areas impacted by construction/development will require systematic sub-surface testing. The historic foundation will require two 1m X 1m units to determine its significance and it will be registered on the Maritime

Archaeological Resource Index (MARI). Despite the high archaeological potential of the area, no significant cultural resources were encountered on the surface during the AIA except the foundation and associated quarry.

### Introduction

This report describes a pedestrian survey AIA completed for the Sweeney International Marine Corp.'s (SIM Corp.) proposed construction of a Post-Smolt Production Facility and associated Water Supply Source Assessment (hereafter WSSA) Environmental Impact Assessment (EIA) for Kelly Cove Salmon Ltd. The proposed project location lies solely on PID 15166184 which is located in the Champlain Industrial Park, in Bayside, Charlotte County, New Brunswick on the St. Croix River Watershed (Figures 1, 2 and 3). The PDA is located approximately 2.5kms northeast of Isle St. Croix, an International Historic Site of earliest French occupation dating to 1604. This evaluation is necessary in order to meet the requirements of the Heritage Conservation Act.

Results of the pedestrian survey identified the requirement for archaeological sub-surface testing for areas of high/medium-potential within the PDA along current and paleo-shorelines as well as significance determination of a historic foundation and recommendations for future work is provided. All of the work was completed by Chelsea Colwell-Pasch, M.M.A., R.P.A. (Senior Archaeologist and Project Manager) and Josh Cummings (Archaeological Field Technician) of Colbr Consulting Inc., on May 13, 2019 under Archaeological Field Research Permit (AFRP) No. 2019NB10. All field methods and procedures followed the Guidelines (Archaeological Services 2012).

## **Proposed Project**

SIM Corp. is proposing construction the construction of the Water Supply Source Assessment (hereafter WSSA) Environmental Impact Assessment (EIA) for Kelly Cove Salmon Ltd. The proposed project location lies solely on PID 15166184 which is located in the Champlain Industrial Park, in Bayside, Charlotte County, New Brunswick (Figures 1, 2 and 3). There are five drill target locations within the PDA with the purpose to develop a post-smolt production facility; however, the well's and associated roadways were in place prior to the AIA. The project area is on the eastern shore of the St. Croix River Watershed. The preliminary assessment was conducted on May 13, 2019 by Chelsea Colwell-Pasch (Senior Archaeologist and Project Manager), Colbr Consulting Inc. under Archaeological Field Research Permit (AFRP) No. 2019NB10. The pedestrian walkover identified 4 Terraces on current or paleoshorelines with high/medium archaeological potential within the PDA as well as a possible old quarry (Figure 17), a historic foundation (Figure 14), a depression (Figure 15) and an old roadway (Figure 12). Note: if the plans provided by SIM Corp. after the AIA are outside of the assessed areas then the new area will have to be subject to another AIA prior to beginning construction.

## **Project Area**

#### **Physical Description**

The project is in the Champlain Industrial Park, in Bayside, Charlotte County, New Brunswick, 23 km southeast of the town of St. Stephen, NB and 8km north of St. Andrews, NB on the western coast of the St. Andrews Peninsula. The Project Site is bordered by Champlain Drive off Route 127 to the east, partially forested land and Chamcook No 3 Road to the south, and the St. Croix River Basin/Watershed of the Passamaquoddy Bay to the west. To the north is the Bayside Marine Terminal.

Geographic Coordinates: 45°9′7.06"N

#### 67°8'8.01"W

The PDA falls within the Valley Lowlands Ecoregions (Ecoregion 5) and, within this ecoregion, the Magaguadavic Ecodistrict (Ecodistrict 5.11). The VLE is the largest ecoregion in New Brunswick and consists of a varied and diverse landscape (Zelazny, 2007). The varied landscape is reflective in the regions varied geology as well. Bedrock in the vicinity of the Project Site is Cambrian to Ordovician age gray/black shale and siltstone of the Calais Formation. A fault runs north-west near the western boundary of the Project Site. Beyond the fault (western edge of the PDA) the bedrock consists of Cambrian to Ordovician age wacke and shale of the Woodland Formation (FB Environmental 2008).

Located within the south-eastern portion of the St. Croix River Watershed, the PDA consists of forest cover. Furthermore, given that the PDA is adjacent to Passamaquoddy Bay, it has some characteristic of tidal flats, including mud and rocky areas (FB Environmental 2008). This area is considered High Potential and the GNB LiDAR (Figure 4) ASB predictive model (Figure 5) indicates a relatively flat area or slightly sloped with an elevation of ~30m ASL within the project area, confirming the observed Paleo-shorelines (Figures 8 – 11) and heightening archaeological potential thus requiring testing (Figure 6).

#### Past and Present Land Use

The pre-contact archaeological record along the St. Croix River Basin is abundant and the entire Bay of Fundy coastal area is famously known for its significant Paleo-Indian sites (~13,000-10,600 years old) on Paleo-shorelines and indigenous shell midden sites. The area of the PDA falls within the traditional Maliseet and Passamaquoddy lands. Charlotte County was one of the eight original counties created when New Brunswick was established settled by Europeans in 1784. Bayside is located across a straight from historically significant Saint Croix Island, an International Historic Site protected by Parks Canada and the National Parks Service, and also near Lake Chamcook. Saint Croix Island is the site of Pierre Dugua's first attempt at settlement in North America, which led to the establishment of permanent colonies of Acadie and New France (Parks Canada 2019). It dates to 1604 (Figure 7) historically but was used by the Passamaquoddy to store food from mainland predators prior. The Bayside area relied on shipbuilding and fishing historically.

The Bayside Marine Terminal, located ~500m to the north along the shoreline, has two berths and mainly exports gypsum, a by-product of the exhaust scrubber of the nearby Emera natural gas combustion power plant, and potatoes.

There are no archaeological sites within a one-kilometer radius of the project area, per the predictive model provided by NB ASB (Figure 5). A review of the Canada's Historic Places and New Brunswick Register of Historic Places databases showed no registered historic places within the immediate area of the PDA except St. Croix Island as previously stated (Figure 7). Additional documentary research completed to confirm the presence/absence of archaeological and built heritage resources within the project area shows the possibility of an aggregate quarry within Terrace 3 (Figure 17), a historic foundation (Figure 14), a depression (Figure 15) and an old roadway (Figure 12).

#### METHODOLOGY

Documentary research was previously undertaken by Colbr Consulting, Inc. in 2019 for the Archaeological Field Research Permit (AFRP) application. The preliminary research provided an evaluative framework for any new archaeological resources. Documentary research has included a review of the following sources: Project maps and plans provided by SIM Corp.; the New Brunswick Historic Places Database (online); the Canadian Register of Historic Places (online); and the National Archives of Canada (online); Geo NB LiDAR Data Base (online); Geo NB Aerial Photographs (Hugh John Flemming Center – Fredericton); New Brunswick Museum Archives (online). Archaeological predictive modeling was provided by ASB (Figure 5). Predictive modelling evaluates existing conditions such as archaeological sites, geographic, and geologic conditions in New Brunswick and ranks areas as having "high", "medium," or "low" archaeological potential. The model generally concludes that areas within 80m of a current or ancient watercourses and areas that are flat and elevated have a higher propensity for Pre-contact sites being found. Currently only desktop studies increase the likelihood of predicting historical sites.

Documentary research that has been undertaken on the project area did not reveal any archaeological resources within the PDA, but predictive modeling, LiDAR, and the walkover identified several locations, containing elevated potential for archaeological resources on either contemporary watercourses or ancient shorelines as well as historic features such as foundations, quarry's and old roadways.

#### Preliminary Field Investigation

The areas within the PDA to be tested (Figure 6) were identified during a pedestrian survey conducted by Colbr Consulting, Inc. on May 13, 2019. A total of 4 areas (Terraces), consisting of 130 shovel-test-pits were identified as high/medium potential (Figures 8 - 11) as well as a historic foundation of unknown significance (Figure 14) and associated quarry (Figure 17), an old roadway (Figure 12) and a depression (Figure 15). The survey was completed in one day by two Colbr staff members and numerous photographs, GPS waypoints, and observations were made in the field as well as a GPS track log of the survey (Figure 6). Field notes were taken during the survey about observations in the field and recommendations are based on a combination of desk-based research and field observations.

#### FINDINGS

**Littoral Zone** (cover Figure): A pedestrian survey of the littoral zone of the PDA revealed the lack of access to the watershed from the PDA (located ~10m below Terrace 1 of the PDA). Access to the

shore had to be made from the neighboring PID to the South. Nothing of cultural significance was found and one piece of undiagnostic water-rolled white-refined-earthenware was recovered (Figure 13).

**Terrace 1** (Figure 8): Located at the top of the shoreline's cliff approximately 10m above sea level with no access to the St. Croix watershed within the PDA. This terrace is possibly a paleo-shoreline and has a high archaeological potential. Well drilling and deposition of gravel from the adjacent Well No. 1 roadway may have resulted in disturbance to the terrace. During the pedestrian survey, the terrace perimeter had sediment fence along the cliff and the Terrace was delineated via the use of a handheld Garmin GPS. A total of 15 test-pits were proposed on a 5m grid.

**Terrace 2** (Figure 9): This area is located behind Well No. 2 built-up roadway and the neighboring PID to the south. It is ~5m above Terrace 1. This terrace is possibly a Holocene shoreline and has a high archaeological potential. Well drilling and deposition of gravel from the adjacent Well No. 2 roadway may have resulted in disturbance to the terrace. During the pedestrian survey, the terrace perimeter was delineated via the use of a handheld Garmin GPS. A total of 35 test-pits were proposed on a 5m grid.

**Terrace 3** (Figure 10): The relatively flat terrace is located between Well No. 2 Roadway and the roadway to Well No. 4. It rests at 10m above Terrace 1. This terrace is possibly a Holocene/Pliestocene shoreline and has a high archaeological potential. Tree-clearing, well drilling and deposition of gravel from the adjacent Well No. 2 and 4 roadways have resulted in disturbance to the terrace (Figure 16). The berm along the roadways shows glacial till as archaeological bottom in this Terrace. There is an old Quarry (Figure 17), a historic foundation (Figure 14) and a suspect depression (Figure 15) within this test area. During the pedestrian survey, the terrace perimeter was delineated via the use of a handheld Garmin GPS. A total of 50 test-pits were proposed on a 10m grid.

**Terrace 4** (Figure 11): This Terrace is located between Well No. 4 and Well No. 5 (on Champlain Road). It rests at ~15m above Terrace 1. This terrace is possibly a Pliestocene shoreline and has a high archaeological potential. The vicinity is within a wooded area, though some disturbance is evident near the wells and their associated roadways as well as along an old roadway near Champlain Road (Figure 12). Sediment along the old roadway shows evidence of sand matrix close to surface. During the pedestrian survey, the terrace perimeter was delineated via the use of a handheld Garmin GPS. A total of 30 test-pits were proposed on a 10m grid.

6

## RESOURCE SIGNIFICANCE AND INTEGRITY VALUE

No significant archaeological material was identified within the 3 of the 4 terraces of the Subject Property. A historic foundation of unknown significance was identified near an old quarry in Terrace 3. The proximity to Isle St. Croix, the paleo-shorelines and the foundation and quarry all suggest subsurface testing is required for the proposed project. Excavation of the historic foundation is also required to determine significance value which will then dictate management and protection measures.

## IMPACT IDENTIFICATION AND ASSESSMENT

Prior to the sub-surface testing phase of this AIA, the primary focus was to determine the impact construction would have on any archaeological resources within the PDA. As a result of the pedestrian survey, sub-surface testing of four terraces and excavation of the historic foundation is recommended. Based on the findings of the archaeological survey, the proposed project will potentially impact significant archaeological sites and/or materials.

## CONCLUSION AND RECOMMENDATIONS

Areas of elevated archaeological potential were identified along four terraces within the PDA during a preliminary field investigation in 2019. Sub-surface testing is recommended along the current and paleo-shorelines. A total of 130 TPs are recommended,; however, only areas impacted further by construction will require testing. A Historic foundation within the PDA will require two 1m X 1m excavation units to determine its significance prior to being registered on a MARI form. A Site Alteration Permit (SAP) may be required for all future work at the site based on the results of the excavation. No Pre-contact archaeological material was identified during the survey. Additional archaeological assessment is required to determine the presence/absence of archaeological resources prior to construction. If at any time during project construction archaeological material is found, all ground disturbance must cease and ASB must contacted immediately. If plans or scope of work fall outside the assessed survey area, than an additional AIA may be required prior to development.

# **REFERENCES CITED**


Archaeological Services. 2012. Guidelines and Procedures for Conducting Professional Archaeological Assessments in New Brunswick. Archaeological Services, Heritage Branch, Department of Tourism, Heritage and Culture. July 31, 2012.

FB Environmental. 2008. St. Croix River. State of the Watershed Report. International St. Croix River Watershed Board, International Joint Commission. Accessed on 05 April 2018 at http://ijc.org/files/publications/watershed\_report.pdf.

Parks Canada 2019. Electronic document obtained April 12, 2019 from: https://www.pc.gc.ca/en/lhnnhs/nb/stcroix

Scott, David E.2013. New Brunswick Place Names: Place name origins, attractions, trivia, legends, characters, New Brunswick firsts. DESPUB: Allanburg, ON.

Zelazny, Vincent F. 2007. Out Landscape Heritage: The Story of Ecological Land Classification in New Brunswick. Department of Natural Resources, Province of New Brunswick: Fredericton: NB.



# Appendix A: Figures

AFRP No. 2019NB10



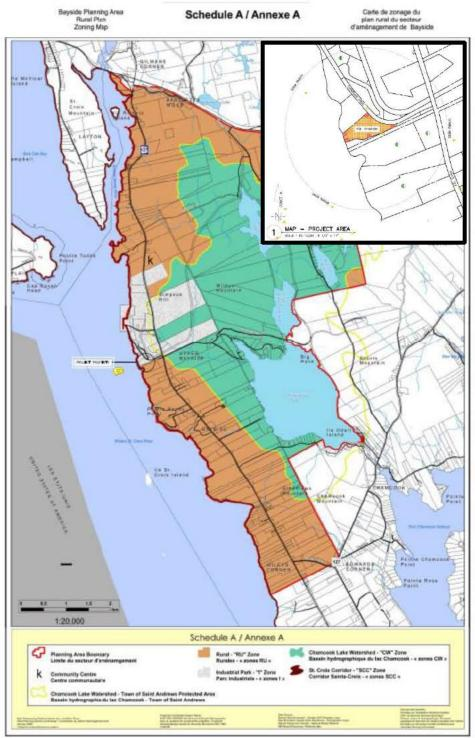
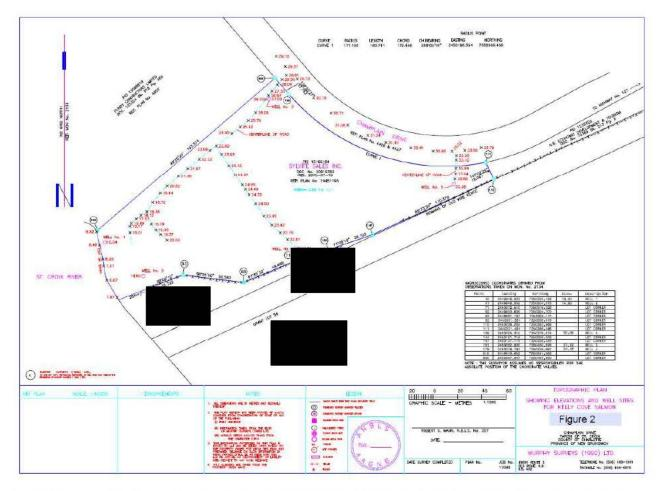


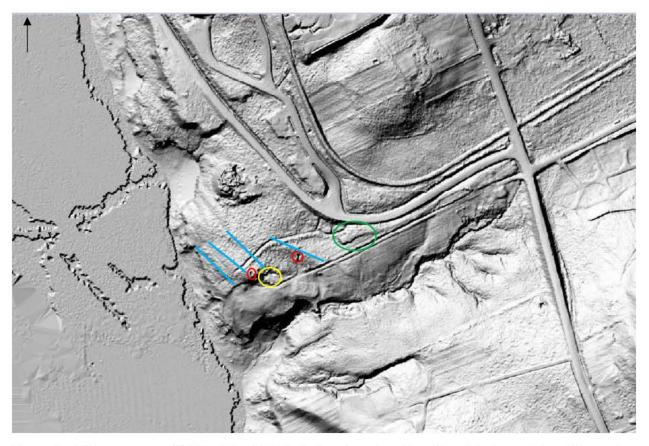
Figure 1: SIM Corp. plans of the PDA location in Charlotte County, New Brunswick (SIM Corp. 2019).



**Figure 2:** Project Plan Aerial Image Overlay showing drilling targets for 5 proposed well locations. (Google Earth 2019; Adapted by C. Colwell-Pasch 2019).



**Figure 3:** SIM Corp. plans of the PDA in Charlotte County, New Brunswick (Plans provided by SIM Corp. 2019)



**Figure 4:** GNB open source LiDAR of the PDA depicting the paleo-shorelines (blue), an old road (green), old possible quarry (yellow) and possible historic foundations (red) (GeoNB 2019: hillshade\_dtm\_1m\_utm19\_e\_14\_100; Adapted by C. Colwell-Pasch 2019).

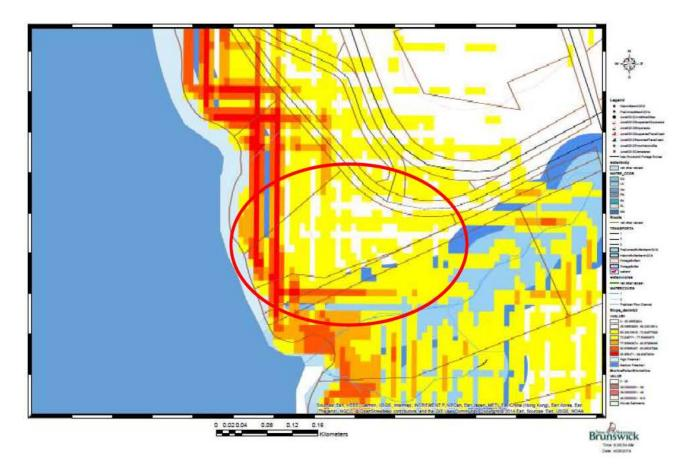
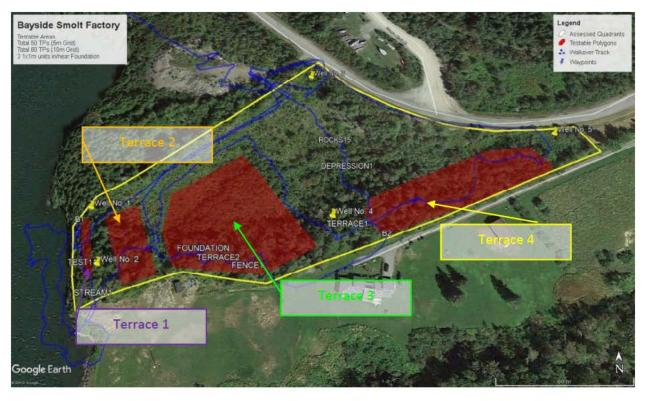


Figure 5: Predictive model of the PDA, circled in red; note the gradual slope (yellow) up towrads the road from the shores cliff line and terraces (in white) (Provided by ASB 2019).



**Figure 6:** Aerial map with pedestrian survey GPS track log (Blue), noting Terraces 1-4 and the four test pit polygons and two historic foundations (one waypoint marked DEPRESSION1) (Google Earth 2019; Modified by C. Colwell-Pasch 2019).

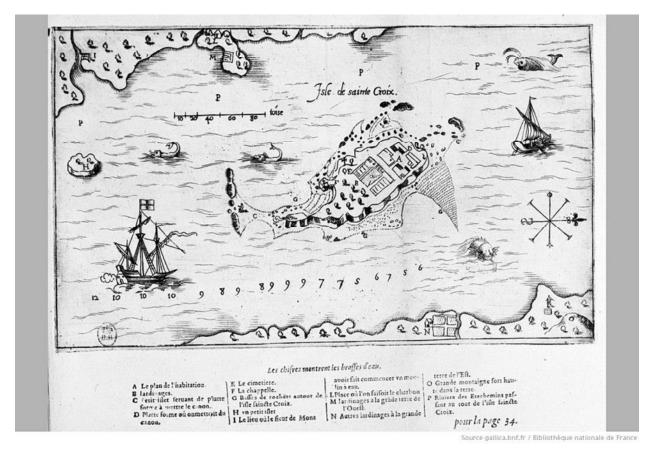


Figure 7: St. Croix Island as charted by Samuel de Champlain in 1607 (BNF 2019).



Figure 8: Terrace 1 along the top of the shoreline cliff; facing South (C. Colwell-Pasch 2019).



**Figure 9:** Terrace 2 just below Well No. 2's built up road; facing South. Note stream and neighbors cleared PID (C. Colwell-Pasch 2019).



**Figure 10:** Terrace 3 between Well No. 2's road and an unused road halfway up the PID from the shore to the road; facing North (C. Colwell-Pasch 2019).



Figure 11: Terrace 4 along the top of the PID near Champlain Road; facing East (C. Colwell-Pasch 2019).



**Figure 12:** An old, overgrown road off Champlain Road into the Southeast corner of the PID; facing Northwest (C. Colwell-Pasch 2019).



**Figure 13:** A piece of water-rolled white-refined-earthenware found along the littoral zone of the survey (C. Colwell-Pasch 2019).



**Figure 14:** An historic stone foundation ~7m wide by 12m long found in Terrace 3; facing Northeast (C. Colwell-Pasch 2019).




**Figure 15:** A depression in the wet area near Terraces 3 and 4 that filled with water and may possibly be another foundation; facing East (C. Colwell-Pasch 2019).




**Figure 16:** Berms from the creation of a network of roadways through the PID to associated Wells show glacial till as archaeological bottom on Terrace 3; sand is evident in Terrace 4 (C. Colwell-Pasch 2019).



Figure 17: Possible old quarry in Terrace 3 of the PDA along the southern property line; facing Northwest (C. Colwell-Pasch 2019).



**Figure 18:** Historic GNB aerial photograph of the PDA in 1951 depicting a possible quarry (red), old road (green) and foundation area (blue) (GNB 2019: 1951-2252-213; Adapted by C. Colwell-Pasch 2019).



This page was intentionally left blank.

# Archaeological Impact Assessment:

Bayside Post-Smolt New Well Project Archaeological Impact Assessment, Charlotte County, New Brunswick



Prepared by: Chelsea Colwell-Pasch, RPA Senior Archaeologist and Project Manager

January 20th, 2021

AFRP No: 2021NB049 & 2021NB050

Prepared for: David Hyslop Sweeney International Marine Corp. 46 Milltown Boulevard, St. Stephen, NB E3L 1G3 Submitted by: Colbr Consulting Inc. 31 Mill Street Fredericton, NB E3A 4L5

## TABLE OF CONTENTS

LIST OF TABLES	3
LIST OF PROJECT PLANS	3
LIST OF FIGURES	3
LIST OF PHOTOS	4
1.0 EXECUTIVE SUMMARY	5
2.0 INTRODUCTION	6
3.0 PROPOSED PROJECT	7
3.1 Physical Description of Project Area	7
3.2 Project Overview	7
4.0 METHODS	9
4.1 Documentary Research	9
4.2 Past AIA Investigations	9
4.2.1 Terrace 1 Recommendations:	9
4.2.2 Terrace 2 Recommendations:	10
4.2.3 Terrace 3 Recommendations:	10
4.2.4 Terrace 4 Recommendations:	10
4.3 2021 Preliminary Investigation	10
4.4 Archaeological Sub-surface Testing	11
4.5 Artifact Analysis	11
4.6 Community Engagement & Outreach	12
5.0 Documentary Research	13
5.1 Environmental Overview	13
5.2 Cultural Overview	13
6.0 FINDINGS	16
6.1 Preliminary Investigation	16
6.1.1 Well No. 8:	16
6.1.2 Well No. 9:	16
6.1.3 Well No. 10:	16
6.1.4 Well No. 11:	17
6.1.5 Well No. 12:	17
6.1.6 Well No. 13:	17
6.1.7 Well No. 14:	17
6.1.8 Underground Utilities	17
6.1.9 Preliminary Survey Conclusions	18
6.2 Archaeological Sub-surface Testing	
6.2 Archaeological Sub-surface Testing	18
6.2 Archaeological Sub-surface Testing 6.2.1 Block 1: PID 1235522 Wells and Roadways	18 19
<ul> <li>6.2 Archaeological Sub-surface Testing</li> <li>6.2.1 Block 1: PID 1235522 Wells and Roadways</li> <li>6.2.1.1 Well No. 12</li> </ul>	18 19 19
<ul> <li>6.2 Archaeological Sub-surface Testing</li> <li>6.2.1 Block 1: PID 1235522 Wells and Roadways</li> <li>6.2.1.1 Well No. 12</li> <li>6.2.1.2 Well No. 10</li> </ul>	18 19 19 19
<ul> <li>6.2 Archaeological Sub-surface Testing</li> <li>6.2.1 Block 1: PID 1235522 Wells and Roadways</li> <li>6.2.1.1 Well No. 12</li> <li>6.2.1.2 Well No. 10</li> <li>6.2.1.3 Well No. 11</li> </ul>	18 19 19 19 19



6.2.3 Block 3: PID 15166184 Terrace 1 and Eastern Portion of Terrace 2	21
6.3 Stratigraphic Analysis	
6.3.1 Project Soil Profile No. 1	22
6.3.2 Project Soil Profile No. 2	22
6.3.3 Project Soil Profile No. 3	23
6.3.4 Project Soil Profile No. 4	23
6.3.5 Project Soil Profile No. 5	23
6.3.6 Project Soil Profile No. 6	23
6.4 Artifact Analysis	
6.5 Community Engagement & Outreach	
7.0 RESOURCE SIGNIFICANCE AND INTEGRITY VALUE	25
8.0 IMPACT IDENTIFICATION AND ASSESSMENT	
8.1 Direct Impact Identification and Assessment	
8.2 Indirect Impact Identification and Assessment	
9.0 CONCLUSION AND RECOMMENDATIONS	27
10.0 REFERENCES CITED	
Appendix A: Project Plans	
Appendix B: Figures	
Figure 11	
Appendix C: Photos	

## LIST OF TABLES

Table 1: Registered Archaeological Sites within 5km Radius of the PDA	1
Table 2: Determination of Project's Impact on Archaeological Sources Outside of the PDA26	5

## LIST OF PROJECT PLANS

Project Plan I	31
Project Plan II	
Project Plan III	

## LIST OF FIGURES

35
36
37
38
39
40
41
42
42



Figure 10: Historic Map of St. Croix Island c. 1607	43
Figure 11: Historic Aerial Photo of the PDA c. 1945	44
Figure 12: Historic Aerial Photo of the PDA c. 1976	45
Figure 13: Archaeological Test Pit Results Map of PDA at PID 1235522	46
Figure 14: Archaeological Test Pit Results Map of PDA at PID 15166184	47

## LIST OF PHOTOS

Cover Photo: Colbr field crew testing PID 1235522 during Block 1 AIA work	Cover
Photo 1: Terrace 1 identified during the 2019 preliminary survey of PID 15166184	50
Photo 2: Terrace 2 identified during the 2019 preliminary survey of PID 15166184	50
Photo 3: Terrace 3 identified during the 2019 preliminary survey of PID 15166184	51
Photo 4: Historic foundation identiied on Terrace 3 during the 2019 preliminary survey of PID 151	66184.
	51
Photo 5: Terrace 4 identified during the 2019 preliminary survey of PID 15166184	52
Photo 6: The existing Well No. 8 wellhead and pad on PID 1235522	52
Photo 7: The existing Well No. 8 ROW on PID 1235522	53
Photo 8: The existing Well No. 9 wellhead and pad on PID 1235522	54
Photo 9: The existing Well No. 9 ROW on PID 1235522	
Photo 10: The PDA level conditions near Well No. 10 on PID 1235522.	54
Photo 11: The PDA level conditions near Well No. 11 on PID 1235522	55
Photo 12: The PDA level conditions near Well No. 12 on PID 1235522	55
Photo 13: The PDA sloped conditions near Well No. 12 on PID 1235522.	56
Photo 14: The PDA sloped conditions near Well No. 13 on PID 1235522.	56
Photo 15: The PDA level conditions near Well No. 14 on PID 1235522	57
Photo 16: The ditch off Chamcook No. 3 Road near Well No. 14 on PID 1235522	57
Photo 17: The Test Pit (TP) profile of the Well No. 12 wellhead TP.	58
Photo 18: The Project Soil Profile No. 1 from TP #02 at Well No. 12	58
Photo 19: CAT #2 - White refined earthenware recovered from TP #18 at the Well No. 12 ROW PD	A 59
Photo 20: The Project Soil Profile No. 1 from TP #29 at Well No. 10	59
Photo 21: CAT #1 - Blue glazed ceramic sherd recovered from TP #25 at the Well No. 10 PDA	60
Photo 22: The Project Soil Profile No. 1 from TP #45 at Well No. 11	60
Photo 23: The Project Soil Profile No. 2 from TP #61 at Well No. 14	61
Photo 24: The Project Soil Profile No. 3 from TP #64 at Well No. 14	61
Photo 25: Sub-surface testing during Block 2 AIA work at PID 15166184 Terrace 2	62
Photo 26: The dry creek bed to the east/southeast of Terrace 2 on PID 15166184	62
Photo 27: The Project Soil Profile No. 4 from TP # at Terrace 2 during Block 2 on PID 15166184	63
Photo 28: The Project Soil Profile No. 5 from TP # at Terrace 2 during Block 2 of PID 15166184	63
Photo 29: The portion of Terrace 1 durng Block 3 that is not testable on PID 15166184	64
Photo 30: The portion of Terrace 2 durng Block 3 that is not testable on PID 15166184	64
Photo 31: TP #T2-34 profile during Block 3 testing of PID 15166184	
Photo 32: The Project Soil Profile No. 6 from TP #T1-11 at Terrace 1 during Block 3 of PID 1516618	3465
Photo 33: The cliff at Terrace 1 from the St. Croix River shoreline	66



## **1.0 EXECUTIVE SUMMARY**

Colbr Consulting Inc. (Colbr) conducted an archaeological preliminary survey and subsequent archaeological sub-surface testing as part of an Archaeological Impact Assessment (AIA) for Sweeney International Marine Corp. (SIM Corp.) on behalf of Kelly Cove Salmon Ltd. (hereafter the Proponent) for the prospection and possible installation of seven new well heads for their proposed Post-Smolt Facility in the Champlain Industrial Park in Bayside, Charlotte County, New Brunswick (hereafter referred to as the Project Area or PDA) (Appendix A: Project Plans—Parts I-III; Appendix B: Figures 1 and 2). The purpose of the AIA is to determine if archaeological or heritage resources fall within the PDA and will be uncovered and/or impacted during construction. This AIA was conducted in compliance with Heritage and Archaeology and Heritage Branch (AHB), Department of Tourism, Heritage, and Culture standards and followed *The Guidelines and Procedures for Conducting Professional Archaeological Assessments in New Brunswick* (AHB 2012). All fieldwork was completed by Chelsea Colwell-Pasch, RPA (Senior Archaeologist and Project Manager) and Vanessa P. Sullivan, RPA (Archaeologist and Project Manager) of Colbr under Archaeological Field Research Permit (AFRP) No. 2021NB049 and 2021NB050 in consultation with AHB, SIM Corp., and the Proponent.

Colbr was contracted to conduct an Archaeological Impact Assessment (AIA) preliminary survey on PID 01235522 off Chamcook No. 3 Road to assess the potential for archaeological resources to fall within the proposed footprint for seven new well heads and associated infrastructure required to supply the proposed Post-Smolt Facility to be constructed in the Champlain Industrial Park on PID 15166184 approximately 1-kilometer southwest of the PDA. The scope of work increased during the 2021 field season after the initial preliminary survey, so Colbr broke the work into three testing 'Blocks'. Based on the preliminary survey conducted by Colbr Archaeologist Vanessa P. Sullivan on June 29<sup>th</sup>, 2021, archaeological testing was recommended prior to installation of five of the seven well heads and access roads (Block 1). Testing of the identified areas (Block 1) was conducted by Colbr crew on July 31<sup>st</sup>, 2021, resulting in no significant archaeological resources encountered within the 65 excavated test pits. The well pads were omitted during this phase of testing so approximately 31 test pits are left to conduct at PID1235522 if it is to be developed further. Colbr was then asked by the proponent in August 2021 to test areas previously surveyed in 2019 by Colbr so they could drill additional well heads on 50% of Terrace 2 on PID 15166184 (Block 2). Based on the findings from previous archaeological investigations by Colbr in May 2019 on PID 15166184, further archaeological impact assessments were recommended for all construction footprints within the Project Areas as significant archaeological resources could be impacted (Colwell-Pasch 2019). A total of 29 test pits were excavated on the western half of previously identified Terrace 2 on September 1<sup>st</sup>, 2021. No significant cultural material was observed or recovered during the AIA. Finally, Colbr was asked to complete the remainder of Terrace 2 and all of Terrace 1 on PID 15166184 in October 2021 (Block 3). A total of 15 test pits were completed on October 14<sup>th</sup>, 2021, and again nothing significant observed or recorded. PID 15166184 has an additional two terraces that require archaeological testing prior to construction (about 130 test pits) and a historic brick foundation found in 2019 requires two excavation units (1m X 1m) to determine significance. Should any additional ground disturbance be required within the PDA in the future, additional AIA work will be required including, but not limited to additional preliminary survey, additional archaeological monitoring, and/or sub-surface testing.



## 2.0 INTRODUCTION

Sweeney International Marine Corp. (SIM Corp.) on behalf of Kelly Cove Salmon Ltd. (hereafter the Proponent) is proposing the prospection and possible installation of seven new well heads for their proposed Post-Smolt Facility in the Champlain Industrial Park in Bayside, Charlotte County, New Brunswick (hereafter referred to as the Project Area or PDA). This Project is an "undertaking" under the NB's Environmental Impact Assessment Regulation (Regulation 87-83) of the *Clean Environment Act* (R.S.N.B. 1973, c. C-6). As part of an Environmental Impact Assessment (EIA), Regulation 87-83 mandates that archaeological resources be considered. A Project Area's potential to contain significant archaeological resources is assessed by preparing and reviewing an AIA. Protocols for the AIA are outlined in the New Brunswick Government, Archaeology and Heritage Branch's (AHB) 2012 *Guidelines and Procedures for Conducting Professional Archaeological Assessments in New Brunswick* (Archaeological Guidelines). Per the Archaeological Guidelines, an AIA is to be completed by a qualified archaeologist and, in adherence to the New Brunswick *Heritage Conservation Act* (2010), all individuals conducting archaeological field research must hold an Archaeological Field Research Permit (AFRP) as well as be registered and in 'Good Standing' with the Register of Professional Archaeologists (RPA).

Colbr Consulting Inc. (Colbr) conducted an archaeological preliminary investigation as part of an AIA completed for SIM Corp., on behalf of the Proponent, who has proposed the prospection and possible installation of seven new well heads for their proposed Post-Smolt Facility in the Champlain Industrial Park in Bayside, Charlotte County, New Brunswick (Appendix A: Project Plans—Parts I-III; Appendix B: Figures 1 and 2). The scope of work increased during the 2021 field season after the initial preliminary survey due to water requirements and prospection efforts, so Colbr broke the subsequent work into three testing 'Blocks', one on the original AIA PID 01235522 off Chamcook No. 3 Road and two of which occurred on PID 15166184 which was assessed by Colbr in May 2019. The purpose of these AIAs is to determine if archaeological or heritage resources are present within the PDAs and would be negatively impacted by construction and Operations, Maintenance, and Rehabilitation activities (OMR). The following report outlines the findings from the archaeological preliminary investigation of PID 1235522 and subsequent partial testing and partial testing of PID 15166184 based on 2019 recommendations of the proposed disturbance area (PDA) and includes recommendations for future work. All fieldwork was completed by Chelsea Colwell-Pasch, RPA (Senior Archaeologist) and Vanessa P. Sullivan, RPA (Archaeologist) of Colbr between June 29<sup>th</sup> and October 14<sup>th</sup>, 2021, under Archaeological Field Research Permit (AFRP) No. 2021NB049 and 2021NB050. All field methods and procedures followed the Archaeological Guidelines (AHB 2012).



## 3.0 PROPOSED PROJECT

## 3.1 Physical Description of Project Area

The project is in the Champlain Industrial Park, in Bayside, Charlotte County, NB, about 23-kilometers southeast of the Town of St. Stephen, NB and 8-kilometers north of St. Andrews, NB on the western coast of the St. Andrews Peninsula along the St. Croix River terminus into Passamaquoddy Bay (Appendix B: Figures 1 and 2). Furthermore, the Project Area is split along two locations within the Industrial Park with Block 1 AIA work located on PID 1235522, which is along Chamcook No. 3 Road, and Blocks 2 & 3 AIA work located on PID 15166184 off Champlain Drive (Appendix A: Project Plans—Parts I-III; Appendix B: Figures 1 and 2). The PDA is located approximately 2.5-kilometers northeast of Isle St. Croix, an International Heritage Site of earliest French occupation in North America dating to 1604. Additionally, the PDA is situated in Borden block BgDs. Borden block system is used across Canada in order to geographically reference archaeological sites on a nation-wide grid system and has been used since 1952 (CHIN 2021). The major blocks (capital letters in four-letter code) in New Brunswick represent 2 degrees in latitude or longitude and the minor blocks (lower case) are derived by 10-minutes longitude and latitude. Each identified archaeological site in a block is sequentially numbered by order of registration.

Geographic Coordinates of Block 1 PDA:	45°9'21.93" N
	67°7'14.16" W
Geographic Coordinates of Block 2&3 PDA:	45°9'07.06"N
	67°8'08.01" W

## 3.2 Project Overview

SIM Corp., on behalf of the Proponent and in collaboration with Sorenson Engineering, is proposing to prospect for water as part of a Water Supply Source Assessment EIA for the Proponents proposed Post-Smolt Facility to be constructed in the Champlain Industrial Park in Bayside, Charlotte County, New Brunswick (Appendix A: Project Plans - Parts I-III; Appendix B: Figures 1 and 2). Colbr was contracted to conduct an AIA preliminary survey on PID 1235522 off Chamcook No. 3 Road to assess the potential for archaeological resources to fall within the proposed footprint for seven new well heads and associated infrastructure (roadways) in Spring 2021. The PDA for the seven well prospection activities have been provided by Sorenson Engineering (Appendix A: Project Plans – Part I and II). As a result of the preliminary survey conducted by Colbr in June 2021, testing for five of the seven well locations and associated infrastructure was recommended, known as Block 1 of testing for this project (Appendix B: Figure 3). Due to the unknown success of well prospection, the Proponent requested to test only the areas to be impacted (well head locations and tree clearance for roadway footprints) with the idea that, should these wells be successful, the additional required testing could be completed. The wellhead pads were not tested in 2021 and remain a requirement should the pads need to be installed. In August 2021, Colbr was asked if we could complete testing within an area that was surveyed by Colbr as part as a Preliminary Investigation AIA in May 2019 within the proposed Post-Smolt Facility property (PID 15166184), under AFRP No. 2019NB010, which was approximately 1-kilometer southeast of the preliminary survey location conducted in June (PID 1235522) (Appendix A: Project Plans – Part I-III; Appendix B: Figures 3 and 4). Colbr



obtained special permission from Archaeological and Heritage Services Branch (AHB) to include any additional testing or AIA work at PID 15166184 with the AFRPs issued for the survey and testing located at PID 1235522, AFRP no. 2021NB049 and 2021NB050 (Pers. Comm. Email Anne Hamilton, AHB, August 28, 2021). The proponent wanted to drill two additional prospection wells within Terrace 1 and 2 of PID 15166184 (Colwell-Pasch 2019). The subsequent testing occurred in two Blocks at two separate times based on the evolving water requirements and well flow capacity results (Block 2 and Block 3). Block 2 of AIA testing work for this project occurred in September 2021 when the western portion of Terrace 2 was tested, and Block 3 occurred in mid-October 2021 when the remainder of Terrace 2 and all of Terrace 1 were tested.

The testing boundaries for this project have been provided by Sorenson Engineering and/or SIM Corp. (Appendix A: Project Plans—Part I-III). Based on the findings from previous archaeological investigations in May 2019 (Colwell-Pasch 2019) and June 2021 and the three Blocks of sub-surface archaeological testing by Colbr in July, September and October 2019, further archaeological testing and mitigation are still outstanding and recommended for all excavation within the Project Areas not tested to date within the surveyed high potential areas within both PDAs as significant archaeological resources could be impacted during well prospection, construction and/or OMR activities. As such, Colbr completed archaeological potential and conducted sub-surface archaeological testing within three Blocks of work for this project to determine the presence/absence of archaeological resources within the PDA in areas where imminent ground disturbance was proposed. Additional testing and mitigation of a brick foundation are required prior to the entire project being cleared for final construction phases. All field procedures and methodologies followed *Guidelines and Procedures for Conducting Professional Archaeological Assessments in New Brunswick* or 'Archaeological Guidelines' (AHB 2012).



## 4.0 METHODS

## 4.1 Documentary Research

Documentary research was undertaken by Chelsea Colwell-Pasch, M.M.A, RPA and Vanessa P. Sullivan, M.A., RPA in May and June 2021, built upon work completed by Colbr in May 2019 (Colwell-Pasch 2019). Documentary research included a review of the following sources: Project maps and plans provided by SIM Corp., the Proponent, and Sorenson Engineering; AHB files including the Borden Map file, Archaeological Projects Manuscripts, the New Brunswick Archaeological file; Historic Maps on file with the Historic Places Section; the New Brunswick Historic Places Database (online); the Canadian Register of Historic Places (online); The New Brunswick Register of Heritage Places (online); the National Archives of Canada (online); the New Brunswick Museum Archives (online); the Provincial Archives of New Brunswick (online); historic aerial photography (on file with the Department of Natural Resources); and LiDAR imagery from the Government of New Brunswick (GNB 2018; Appendix B: Figure 5 and 6). Archaeological predictive modeling was provided by AHB (Appendix B: Figure 3 and 4). Predictive modelling evaluates existing conditions such as archaeological sites, geographic, and geologic conditions in New Brunswick and ranks areas as having "high", "medium," or "low" archaeological potential. The model generally concludes that areas within 80-meters of a current or ancient watercourses and areas that are flat and elevated have a higher propensity for precontact sites being found. Currently only desktop studies increase the likelihood of predicting historical sites.

## 4.2 Past AIA Investigations

The May 2019 preliminary field investigation (AFRP No. 2019NB010) included Colbr Senior Archaeologist, Chelsea Colwell-Pasch, RPA and an archaeological field technician, walking over the original PDA (PID 15166184) and assessing the potential through a synthesis of data provided by AHB (predictive model, registered sites, etc.), landscape and sediment observations, local known and built heritage, nearby archaeological sites, known indigenous land usage, prior known or observed development in the PDA, artifact or feature observations in the PDA, and general precontact or historical heritage significance. Colbr determined that the area was of high/medium archaeological potential being within 80-meters of two watercourses, on multiple elevated terraces, probable paleoshoreline and/or Holocene shoreline (Colwell-Pasch 2019). The areas within the proposed PDA identified by Colbr requiring archaeological testing were identified as four Terraces of high/medium potential. Each at separate elevations, consisting of ~130 test pits recommended for clearance; as well as a historic brick foundation of unknown significance (exploratory mitigation recommended to determine significance as early French foundations were made of brick and Isle St. Croix is only 2.5-kilometers down river from the PDA) a possible associated guarry, a possible old roadway and a possible depression (Colwell-Pasch 2019). Further description of the prior investigation can be found in the final AIA report on file with AHB (Colwell-Pasch 2019; Appendix B: Figure 7). Specific recommendations for each Terrace are included from Colwell-Pasch 2019 below:

## 4.2.1 Terrace 1 Recommendations:

Located at the top of the shoreline's cliff approximately 10-meters above sea level with no access to the St. Croix watershed within the PDA (Appendix B: Figures 1, 2, and 7). This terrace is possibly a paleoshoreline and has high archaeological potential (Appendix B: Figures 3 and 5). Well drilling and



deposition of gravel from the adjacent Well No. 1 roadway may have resulted in disturbance to the terrace (Appendix C: Photo 1). During the pedestrian survey, the terrace perimeter had sediment fence along the cliff and the Terrace was delineated via the use of a handheld Garmin GPS. A total of 15 test pits were recommended for this Terrace on a 5-meters grid.

## 4.2.2 Terrace 2 Recommendations:

This area is located behind Well No. 2 built-up roadway and the neighboring PID to the south (Appendix B: Figure 7). It is ~5-meters elevation above Terrace 1. This terrace is possibly a Holocene shoreline and therefore has a high archaeological potential (Appendix B: Figures 3 and 5). Well drilling and deposition of gravel from the adjacent Well No. 2 roadway may have resulted in disturbance to the terrace (Appendix C: Photo 2). During the pedestrian survey, the terrace perimeter was delineated via the use of a handheld Garmin GPS. A total of 35 test pits were recommended for this Terrace on a 5-meter grid.

## 4.2.3 Terrace 3 Recommendations:

The relatively flat terrace is located between Well No. 2 Roadway and the roadway to Well No. 4 (Appendix B: Figure 7). It rests at 10-meter above Terrace 1. This terrace is possibly a Holocene/Pleistocene shoreline and has medium archaeological potential (Appendix B: Figures 3 and 5). Tree-clearing, well drilling and deposition of gravel from the adjacent Well No. 2 and four roadways have resulted in disturbance to the terrace (Appendix C: Photo 3).

The berm along the roadways shows glacial till as archaeological bottom in this terrace. There is a possible old Quarry, a historic brick foundation (Appendix C: Photo 4) and a suspect depression within this proposed test area. During the pedestrian survey, the terrace perimeter was delineated via the use of a handheld Garmin GPS. A total of 50 test pits were recommended for this Terrace on a 10-meter grid.

## 4.2.4 Terrace 4 Recommendations:

This Terrace is located between Well No. 4 and Well No. 5 (on Champlain Road). It rests at ~15-meter above Terrace 1 (Appendix B: Figure 7). This terrace is possibly a Pleistocene shoreline and has medium archaeological potential (Appendix B: Figures 3 and 5). The vicinity is within a wooded area, though some disturbance is evident near the wells and their associated roadways as well as along an old roadway near Champlain Road. Sediment along the old roadway shows evidence of sand matrix close to surface (Appendix C: Photo 5). During the pedestrian survey, the terrace perimeter was delineated via the use of a handheld Garmin GPS. A total of 30 test pits were recommended for this Terrace on a 10-meter grid.

## 4.3 2021 Preliminary Investigation

A preliminary investigation was required for the PDA to determine if there was any evidence of cultural material or increased potential for significant cultural material to be within the PDA based on a desk-based study of the area and a pedestrian survey of the PDA. The PDA was assessed for surficial artifacts, features, architecture, or landforms, and areas of elevated archaeological potential identified on the predictive model were ground-truthed. All areas surveyed were recorded with a camera, and a GPS tracklog and field notes were completed with observations and recommendations. Colbr consulted with AHB to determine the appropriate requirements and recommendations upon completion of the



archaeological investigation of the PDA. All field procedures and methodologies will follow the *Guidelines* and *Procedures for Conducting Professional Archaeological Assessments in New Brunswick* (AHB 2012).

## 4.4 Archaeological Sub-surface Testing

A preliminary investigation was required for the PDA to determine if there was any evidence of cultural material or increased potential for significant cultural material to be within the PDA based on a deskbased study of the area and a pedestrian survey of the PDA. The results of the preliminary investigation, conducted by Colbr, determined that the PDA for five new wells and associated infrastructure were testable and was high potential being on a paleoshoreline, in proximity to a watercourse, being flat, level and dry terrain with lack of known or observed prior ground disturbance. All areas surveyed and tested were recorded with a camera, GPS tracklog/waypoints, and field notes were completed with observations and results. Due to the high archaeological potential of the Project Areas tested over three Blocks of work in 2021, a 5-meter grid was used. Test pits are 50-centimeter by 50-centimeter square and excavated by shovel to archaeological bottom. All sediment excavated from the test pit is manually screened and observed for cultural material. A ¼" mesh fabric bipedal screen was utilized. The test pit's stratigraphic profile was recorded and drawn on a Standardized Test Pit (STP) form then the test pit was backfilled with the screened material. Colbr consulted with AHB to determine the appropriate requirements and recommendations upon completion of the archaeological investigation of the PDA. All field procedures and methodologies will follow the Guidelines and Procedures for Conducting Professional Archaeological Assessments in New Brunswick (AHB 2012).

## 4.5 Artifact Analysis

All cultural objects were collected during sub-surface testing so significance could be determined, if any, within the Colbr laboratory post-fieldwork. All cultural materials were identified as object types (if possible), assessed for heritage significance, material of composition, culture history period of association, seriation or date range, mode of manufacturing/production, name of manufacturer, associated artifacts, and any other observable or obtainable provenience information associated with the item. All item data is recorded on the metric system by an archaeological field technician under guidance and supervision of a Colbr archaeologist. Every item is washed or dry brushed (artifact type dependent), weighed on a scientific digital laboratory scale (within two significant figures), metrics taken with digital calipers (length, width, thickness, height), photographed (every side and/or diagnostic trait), and assigned a Colbr Project specific catalog number and recorded on the Colbr Project Catalog. Colbr archaeologists then assess the significance of all recovered and identified items to create an accession (curation) and deaccession catalog based on the significance assessment. All accessed items are surrendered upon completion of the AFRP (along with the required final report, closing the permit) to AHB for curation along with a copy of the Colbr Catalog (all items recovered); a Curation Letter explaining the project, number of items and project specifics; a Curation Catalog (only accessed items for curation to AHB); and a copy of the Deaccession Catalog (items to remain within Colbr's care for at least seven years).



## 4.6 Community Engagement & Outreach

Colbr is committed to community engagement and outreach. Colbr would like to acknowledge, honour, and pay respects to the traditional owners and custodians of the ancestral unceded land on which the AIA took place. New Brunswick is the traditional territory of the Wəlastəkewiyik (Wolastoqey), the Mi'Kmaq, and Peskotomuhkati Nations whose ancestors signed 'Peace and Friendship Treaties' with the British Crown in 1726. The treaties did not deal with surrender of lands and resources but in fact recognized First Nations' title and established the rules for what was to be an ongoing relationship between nations. The PDA specifically lies in traditional Peskotomuhkati territory. Colbr makes every attempt to contact the closest First Nations community, if an indigenous overseeing body is not specifically involved in the project, to ask for input specific to the indigenous use and knowledge of the general project area. Colbr is committed to continuous methodological improvements and inclusivity is a key component to this growth.



## 5.0 Documentary Research

## 5.1 Environmental Overview

The PDA falls within the Northern Forests ecological region of North America and the Atlantic Maritime (Acadian Forest) terrestrial ecozone of Canada (Zelazny 2007: 72). New Brunswick falls within the temperate broad-leaved forest category; however, it has many boreal forest elements like the prominence of fir and spruce species (Zelazny 2007: 72). The Appalachian Mountains remained above sea level since the post-glacial period which resulted in a north-south migration corridor thus blending northern and southern flora and fauna elements in the Atlantic region (Zelazny 2007: 72). In New Brunswick, the ecoregions climatic gradients are characterized based on a combination of elevation above sea level and proximity to the ocean.

The PDA falls within the Valley Lowlands Ecoregions (Ecoregion 5) and, within this ecoregion, the Magaguadavic Ecodistrict (Ecodistrict 5.11) (Appendix B: Figure 8). The VLE is the largest ecoregion in New Brunswick and consists of a varied and diverse landscape (Zelazny 2007). The region lies along the southern coastline of New Brunswick, which contains the oldest and youngest (900- to 100-million-year-old) rocks in the province (Zelazny 2007). The varied landscape is reflective in the regions varied geology as well. Bedrock in the vicinity of the Project Site is Cambrian to Ordovician age gray/black shale and siltstone of the Calais Formation. A fault runs north-west near the western boundary of the Project Site. Beyond the fault (western edge of the PDA) the bedrock consists of Cambrian to Ordovician age wacke and shale of the Woodland Formation (Appendix B: Figure 9; DNR 2008). Soils within the Project Area are a part of the Riverbank Sandy Loam association, which consists mainly of well drained sandy loam that is alluvial in origin (Wicklund and Langmaid 1953).

Water sources are abundant in the region, as the Project Area lies adjacent to a dry unnamed stream on its eastern border. Located within the south-eastern portion of the St. Croix River Watershed, the PDA consists of forest cover. Furthermore, given that the PDA is adjacent to Passamaquoddy Bay, it has some characteristic of tidal flats, including mud and rocky areas (FB Environmental 2008). This area is considered High Potential and the AHB predictive model indicates a relatively flat area or slightly sloped with an elevation of ~30-meters ASL within the project area, indicating a possible paleoshoreline and a heightened archaeological potential (Appendix B: Figure 3 -6). These water sources would have made the vicinity attractive for Indigenous and European groups alike and heightens the archaeological sensitivity of the PDA. Similar nearby shorelines have yielded significant archaeological results (Suttie et al. 2013).

## 5.2 Cultural Overview

Archaeological evidence indicates that the first peoples to inhabit New Brunswick likely arrived during the Pleistocene, approximately 11,000 years before present (B.P.). Given that glaciers still covered portion of the New Brunswick landscape until around 10,600 years B.P., habitation following the end of the Younger Dryas or interstadial warm period (from 9,000 years B.P.) is more likely (Bonnichsen et al. 1985; Cwynar et al.1994; Seaman 2006; Suttie et al. 2013). The PDA falls within the traditional, unceded lands for Wolastoqey and Peskotomuhkati First Nations, who traditionally and currently inhabit the Saint John (Wolastoq) River Valley, Saint Croix River Valley, and the Bay of Fundy. The name Wolastoqey means



"people of the beautiful river" (Rayburn 1975). The name Peskotomuhkati comes from pestomuhkatiyik, meaning "people of the pollock-spearing place" (Abbe Museum 2021).

The pre-contact archaeological record along the St. Croix River Basin is abundant and the entire Bay of Fundy area in Charlotte County is famously known for its significant Paleo-Indian sites (approximately 13,000-10,600 years old) on paleoshorelines and indigenous shell midden sites (Suttie et al. 2013). One of the earliest recorded sites in New Brunswick, the Pennfield Paleo-Indian site (BgDq-38) is only 39-kilometers east of the PDA. The St. Croix River was designated as a Canadian Heritage River System in 1991 and runs 185-kilometers long (CHRS 2021). The river was designated because of the Peskotomuhkati Nations more than 4000 years of known habitation along the river, the site of the first European Settlement in Canada and the river's association with the 19<sup>th</sup> and 20<sup>th</sup> century lumber industry and development of railways within the region (CHRS 2021). In addition to the cultural significance, the river also represents rare plant species, bald eagle habitat, provincially significant fossil deposits and geological variation of the Atlantic region (CHRS 2021). The river is managed by the St. Croix International Waterway Commission (SCIWC) which is supported by the provincial government of New Brunswick and the state of Maine.

Charlotte County was one of the eight original counties created when New Brunswick was established settled by Europeans in 1784. About 2.5-kilometers to the southwest is historically significant Isle de St. Croix (St. Croix Island), an International Historic Site protected by Parks Canada and the National Parks Service. St. Croix Island is the site of Pierre Dugua's first attempt at settlement in North America north of Florida, which led to the establishment of permanent colonies of Acadie and New France (Parks Canada 2019). It dates to 1604 historically but was used by the Passamaquoddy to store food from mainland predators prior (Appendix B: Figure 10). The Bayside area relied on shipbuilding and fishing historically. The Bayside Marine Terminal has two berths and mainly exports gypsum, a by-product of the exhaust scrubber of the nearby Emera natural gas combustion power plant, and potatoes.

There are four registered archaeological sites within a five-kilometer radius of the project area (See Table 1 below). Note Isle St. Croix International Historic Site is not registered with the province but protected federally (Appendix B: Figure 10). The 5-kilometer radius also includes St. Croix Island which is a National and International Protected Heritage Site (Appendix B: Figures 1 and 2). A review of the Canada's Historic Places and New Brunswick Register of Historic Places databases showed only one registered historic place within 10-kilometers of the PDA (St. Croix Island not included). Pierre Dugua de Mons Habitation (c. 1604) is recognized as the first Acadian habitation on New Brunswick soil which supplied inhabitants of St. Croix Island (the first permanent French settlement on North America) with food and water (CRHP 2021). Additional documentary research will be completed to confirm the presence/absence of archaeological and built heritage resources within the project area.

Borden No.	Site Name	Period	Site Type	Direction from PDA & Distance
BhDs-3	Hills Point Depression Site	Multi- component	Precontact Shell Midden Site/ Historic Habitation Site	NW 3.48-km
BhDs-1	Oak Point Site	Precontact	Precontact Shell Midden Site	NW 3.68-km

Table 1: Registered Archaeological Sites within 5km Radius of the PDA



Borden No.	Site Name	Period	Site Type	Direction from PDA & Distance
BhDs-6	Sand Point Site	Precontact	Precontact Shell Midden Site	S 2.05-km
2019NB010-1 (temporary)	St. Croix Foundation Site	Historic	Historic General Activity Site. Historic Brick Foundation/Habitation Site	Within PDA



## 6.0 FINDINGS

## 6.1 Preliminary Investigation

The preliminary field investigation of PID 1235522 was conducted by Colbr Archaeologist Vanessa P. Sullivan on June 29<sup>th</sup>, 2021. The survey was to assess the locations of seven proposed new wells for the Post-Smolt Facility to prospect for enough water volume to run the facility (Appendix A; Project Plans – Parts I-II; Appendix B; Figure 1, 2, 3 and 6; Appendix C: Photos 6-16). The wells in this area were Wells No. 8-14 for the overall EIA. The project proposed to modify two existing well locations (Well No. 8 and Well No. 9) and construct new well sites at five other locations (Wells No. 10, 11, 12, 13, and 14). The results of the preliminary survey for each proposed wellhead location (and associated infrastructure) are explained in detail in the sections below:

#### 6.1.1 Well No. 8:

Well No. 8 is located within PID 1235522 along a possible paleoshoreline which increases the archaeological potential (Appendix B: Figures 4 and 6). However, Well No. 8 was previously constructed and consists of an approximately 10-meter by 10-meter gravel fill pad (Appendix C: Photo 6). Additionally, the access road Right-of-Way (ROW) leading to Well No. 8 has been constructed in the recent past and consists of gravel fill with evidence of grading (Appendix C: Photo 7). The project plans call for the existing ROW to be upgraded; however, the existing footprint is to be used (Appendix A: Project Plans – Part I). For this reason, no further archaeological investigation is recommended for Well No. 8.

#### 6.1.2 Well No. 9:

Well No. 9 is located within the 80-meter archaeological sensitivity buffer within PID 1235522 along a tributary and wetland area that feeds into Chamcook Lake (Appendix B: Figure 4). Despite this, Well No. 9 was previously constructed and consists of an approximately 10-meter by 10-meter gravel fill pad (Appendix C: Photo 8). Additionally, the ROW leading to Well No. 9 has been constructed in the recent past and consists of gravel fill (Appendix C: Photo 9). The project plans call for the existing access road to be upgraded; however, the existing footprint is to be used (Appendix A: Project Plans – Part I). For this reason, no further archaeological investigation is recommended for Well No. 9.

## 6.1.3 Well No. 10:

Well No. 10 also located within the 80-meter archaeological sensitivity buffer along a tributary and wetland area that feeds into Chamcook Lake (Appendix B: Figure 4). The proposed well pad is located within an undeveloped woodland setting (Appendix C: Photo 10). The proposed access is to extend from the existing ROW for Well No. 9 through densely vegetated woodland (Appendix A: Project Plans – Part I). There were no observed prior ground disturbances and the terrain within both the pad and access areas was primarily level (Appendix C: Photo 10). Approximately nine test pits are recommended within the proposed 12-meter by 12-meter well pad and an additional 19 test pits are proposed along the approximately 92-meter linear ROW, for a total of 28 TPs recommended within the Well No. 10 PDA.



## 6.1.4 Well No. 11:

Well No. 11 is located along a possible paleo-shoreline within PID 1235522 (Appendix B: Figure 3). The proposed well pad is located within an undeveloped woodland setting (Appendix C: Photo 11). The proposed access ROW is to extend approximately 84-meters beyond the Well No. 9 PDA through an undeveloped woodland setting (Appendix A: Project Plans – Part I). There were no observed prior ground disturbances within the proposed pad or access route. Approximately nine test pits are recommended within the proposed 12-meter by 12-meter well pad and an additional 17 test pits are proposed along the 84-meter linear ROW, for a total of 26 test pits recommended within the Well No. 11 PDA.

## 6.1.5 Well No. 12:

Well No. 12 is also located along a possible paleo-shoreline within PID 1235522 (Appendix B: Figure 3). The proposed well pad is located within an undeveloped woodland setting (Appendix C: Photo 12). Some sloping and bedrock were present within the pad location, suggesting potentially shallow soils (Appendix C: Photo 13). The proposed access ROW is to extend approximately 100-meters beyond the Well No. 11 PDA through an undeveloped woodland setting (Appendix A: Project Plans – Part I). There were no observed prior ground disturbances Approximately four to nine test pits are recommended within the proposed 12-meter by 12-meter well pad (depending on slope and bedrock) and an additional 21 test pits are proposed along the 100-meter linear ROW, for a total of 30 test pits recommended within the Well No. 14 PDA.

## 6.1.6 Well No. 13:

Well No. 13 is located within an area of low archaeological potential within PID 1235522 (Appendix B: Figure 3). The proposed well pad is located within an undeveloped woodland setting; however, there is excessive slope throughout the PDA and there are no readily available water resources in the vicinity, making the area unattractive for use and/or settlement (Appendix C: Photo 14). The proposed access ROW is to extend approximately 56-meters beyond the Well No. 12 PDA through an undeveloped woodland setting, also along sloped terrain (Appendix A: Project Plans – Part I; Appendix C: Photo 14). For these reasons, no further archaeological investigation is recommended for Well No. 13.

## 6.1.7 Well No. 14:

Well No. 14 is located along a possible paleo-shoreline within PID 1235522 (Appendix B: Figure 3). The proposed well pad is located within an undeveloped woodland setting (Appendix C: Photo 15). The proposed access is to extend from Chamcook No. 3 Road, northwest to the PDA (Appendix A: Project Plans – Part I). There is a drainage ditch that runs parallel to the road, however, outside of the drainage ditch there were no other observed prior ground disturbances (Appendix C: Photo 16). Approximately nine test pits are recommended within the proposed 12-meter by 12-meter well pad and an additional six test pits are proposed along the 27-meter linear ROW, for a total of 15 TPs recommended within the Well No. 14 PDA.

## 6.1.8 Underground Utilities

Finally, the well water pipeline and the proposed underground utilities will be located within the proposed access ROW footprint or will be along/under the existing Chamcook No. 3 Road; therefore, the placement



of these utilities and pipes does not require further archaeological assessment other than what has already been discussed in the sections above (Appendix A: Project Plans – Part II).

### 6.1.9 Preliminary Survey Conclusions

In summary, due to proximity to a watercourse (tributary and associated wetland to Chamcook Lake), possibility of paleo-shorelines (Appendix B: Figure 3 and 6), observed level terrain, and lack of prior ground disturbance (Appendix C: Photos 6-16), Well No. 10, 11, 12, and 14 are all considered archaeologically sensitive and Colbr recommended that the areas should be avoided during construction, if possible. However, avoidance is not an option, therefore Colbr recommends sub-surface archaeological testing to further assess archaeological potential within the PDA. A total of 99 test pits are recommended for the Project Area broken down as follows: 28 test pits at Well No. 10; 26 test pits at Well No. 11; 30 test pits at Well No. 12; and 15 test pits at Well No. 14.

## 6.2 Archaeological Sub-surface Testing

A pedestrian survey as part of the preliminary investigation was conducted in May 2019 at PID 15166184 and in June 2021 at PID 1235522. The preliminary investigation results concluded that both PIDs are testable and have high potential due to either their proximity to a watercourse, their location on a Holocene or paleoshoreline, their lack of prior ground disturbance in areas to be impacted and the proximity to a registered historic brick foundation (Appendix A: Project Plans – Part I-III; Appendix B: Figure 3, 4, 7 and 13 - 14). Due to the evolving needs for this project and the results of the continuous water prospection to accommodate the flow rate needs of the proposed Post-Smolt Facility, the sub-surface testing occurred in three "Blocks" of work over three different time periods in 2021. The testing locations were based on the results of the 2019 and 2021 preliminary investigations and the minimal ground disturbance needs of the proponent. Due to this testing of the minimum portions of the footprints, there are areas that will need to be tested should work need to continue in some areas of the project. The details and results of the three Blocks of testing work conducted by Colbr in 2021 are described in detail in the sections below.

## 6.2.1 Block 1: PID 1235522 Wells and Roadways

The preliminary archaeological investigation, completed on June 29<sup>th</sup>, 2021 by Vanessa P. Sullivan Colbr Archaeologist, identified the PDA to be within an area of high archaeological potential, due to the undeveloped nature and level terrain of each proposed well location as well as their location along a paleoshoreline (Appendix B: Figure 4). As such, Colbr recommended that the area be avoided or that a total of 99 be completed across the PDA to further assess the presence/absence of cultural materials. Prior to committing to the project development, SIM Corp. planned to complete exploratory drilling of each of the proposed well locations. To complete the exploratory drilling, the areas along the proposed road network (ROW) is to be cleared (mulched) to allow equipment to access to the well locations. Given that there will be no disturbance of the well pads during the exploratory drilling, SIM Corp. opted to only complete archaeological testing in areas where the exploratory drilling would cause ground disturbance, with the understanding that the well pads would need to have archaeological testing completed should the project move forward. The sub-surface testing for the proposed exploratory well testing and drilling at PID 1235522 began on Tuesday July 20<sup>th</sup> and was completed Wednesday July 21<sup>st</sup>, 2021. A total of 65



test pits were completed by Vanessa P Sullivan, RPA and the Colbr field crew within the PDA to be impacted. Of the 65 test pits four test pits were positive for historic cultural materials; however, none of the identified items were determined to be significant in nature although they do point to historic domestic use of the area which was confirmed on historic aerial photographs depicting farmers fields present within the PDA in 1945 but almost grown in again by 1976 (Appendix B: Figure 11 and 12). Three main Project Soil Profiles were identified throughout the PDA (Project Soil Profile No. 1, No. 2 and No. 3). A summation of the testing that occurred at each of the four wellhead locations identified for testing and a brief stratigraphic analysis for each area is described below:

## 6.2.1.1 Well No. 12

A total of 21 test pits were completed along the Well No. 12 PDA (Appendix B: Figure 13). 20 test pits were excavated along the proposed Well No. 12 ROW and one test pit was excavated at the wellhead location itself. The test pit at the wellhead location was situated at the toe slope of a hillside —the test pit extended to 34cm DBS and terminated at bedrock (Appendix C: Photo 17). The ROW itself was comprised of a consistent sub-surface (Project Soil Profile No. 1), with a profile of an O-horizon, over a brown silt/silty clay, over a yellowish brown fine silty clay, underlain by a mottled and compacted silty clay (Appendix C: Photo 18). The maximum test pit depth was 60-centimeters Depth Below Surface (DBS). The western end of the proposed access route yielded one sherd of white refined earthenware from test pit (TP) TP #18 (Appendix C: Photo 19). No significant cultural material or features were identified.

#### 6.2.1.2 Well No. 10

A total of 14 test pits were completed along the Well No. 10 PDA (Appendix B: Figure 13). A total of 13 test pits were excavated along the proposed Well No. 10 ROW and one test pit was excavated at the wellhead location itself. All test pits were comprised of a consistent sub-surface (Project Soil Profile No. 1), with a profile of an O horizon, over a brown silt/silty clay, over a yellowish brown fine silty clay, underlain by a mottled and compacted silty clay (Appendix C: Photo 20). The maximum test pit depth was 51-centimeters DBS. The proposed ROW had three positive test pots (TP #23, #25, and #32), which yielded one sherd of blue glazed ceramic (Appendix C: Photo 21), one shard of clear container glass, and two iron metal fragments. No significant cultural material or features were identified.

#### 6.2.1.3 Well No. 11

A total of 22 test pits were completed along the Well No. 11 PDA (Appendix B: Figure 13). A total of 21 test pits were excavated along the proposed Well No. 11 ROW and one test pit was excavated at the wellhead location itself. All test pits were comprised of a consistent sub-surface (Project Soil Profile No. 1), with a profile of an O horizon, over a brown silt/silty clay, over a yellowish brown fine silty clay, underlain by a mottled and compacted silty clay (Appendix C: Photo 22). The maximum test pit depth was 40-centimeters DBS. All test pits were negative and there was no significant cultural material or features identified.

#### 6.2.1.4 Well No. 14

A total of 6 test pits were completed along the Well No. 14 PDA (Appendix B: Figure 13). A total of 5 test pits were excavated along the proposed Well No. 14 ROW and one test pit was excavated at the wellhead location itself. Well No. 14 is located southwest of the other three well sites, on the southern side of the brook that feeds into Chamcook Lake. This area was lower in elevation and had sections with standing



water. The stratigraphy was varied (Project Soil Profile No. 2 and No. 3). The primary soil profile, Project Soil Profile No. 2. consisted of an O-Horizon, over a dark grey silt, over a mottled brown, and underlain by a gray silty clay. A test pit at the southern end of the ROW (TP #61) had, below the mottled stratum, a dark yellowish/brown sand, underlain by a dense reddish-brown clay (Appendix C: Photo 23). At the north end of the ROW (TP #64), below the mottled stratum, there was a dark yellowish/brown sand, over a dark yellowish-brown sand, underlain by a mottled stratum, there was a dark yellowish/brown sand, over a dark yellowish-brown sand, underlain by a mottled sand. TP #64 was much deeper and extended to a depth of 79- centimeters DBS (Appendix C: Photo 24). It is likely that this test pit was within a former channel (Project Soil Profile No. 3). The maximum test pit depth within the Well No. 14 PDA was 79-centimeters DBS. All test pits were negative and there was no significant cultural material or features identified.

#### 6.2.1.5 Block 1 Testing Conclusions

In summary, five items were recovered in four positive test pits across the PID 1235522 PDA (Appendix B: Figure 13; Appendix D). Most of the test pits, a total of 63, were negative for any cultural materials at all. The identified materials are not considered culturally significant enough to impact site development or OMR activities although they do allude to a historic residential or domestic component to the area which was confirmed on historic aerial photographs depicting farmers fields present within the PDA in 1945 but almost grown in again by 1976 (Appendix B: Figure 11 and 12). The LiDAR derived imagery of the PDA also shows the remnants of the farmers field on the sub-surface of the PDA clearly (Appendix B: Figure 6). As such, no further archaeological investigation is recommended for the proposed access routes and the well center-point locations. Should the exploratory well testing and drilling result in the proposed well pad development for Wells No. 10, 11, 12, and 14 then further archaeological testing, in the form of approximately 31 test pits, is recommended.

#### 6.2.2 Block 2: PID 15166184 Western Portion of Terrace 2

Colbr was contacted by Sorenson Engineering on behalf of the Proponent on August 25<sup>th</sup>, 2021, about conducting archaeological testing on the property within the Industrial Park (PID 15166184) that was previously assessed in 2019 by Colbr resulting in the identification of four Terraces along Holocene and/or paleoshorelines requiring testing prior to further development (see Colwell-Pasch 2019 for full assessment details). The Proponent wanted to test two additional well locations, between existing Well No. 1 and No. 2 on PID 15166184 which would impact undisturbed areas within Terrace 2. AHB provided special permission for Colbr to conduct the requested work on the existing AFRPs (AFRP No. 2021NB049 and 2021NB050) issued for the work on PID 1235522 about 1-kilometer to the northeast (Appendix B: Figures 1-2). Approximately 75% of the western portion of Terrace 2 was asked to be completed for further exploratory well testing and drilling activities associated with the Post-Smolt Facility proposed to be constructed within the PID 15166184 PDA (Appendix A: Project Plans – Part III; Appendix B: Figure 7). Vanessa P. Sullivan and the Colbr field crew completed testing on the western portion of Terrace 2 on September 1<sup>st</sup>, 2021. The terrace sits just above an access ROW for existing wellheads installed pre-2019 preliminary assessment and located to the northwest and southwest of the PDA (Appendix B: Figure 7 and 14; Appendix C: Photo 2). The ROW itself consists of a granite riprap or fill. The testable portion of the terrace, however, does not show indications of fill or disturbance and consists of a densely vegetated mixed-growth forest (Appendix C: Photo 25). An open grassy area is in the northwestern portion of the



terrace PDA and a dry creek bed runs along it's southern edge from east to west (Appendix B: Figure 7 and 14; Appendix C: Photo 26).

A total of 29 test pits were completed within Terrace 2 on PID 15166184 (Appendix B: Figure 14). The maximum test pit depth was 53-centimeters DBS, with most test pits extending between 20 and 40centimeter DBS. All test pits terminated at bedrock. The typical soil profile (Project Soil Profile No. 4) consisted of an O-Horizon over a brown to dark grayish brown loam or sandy loam (B1), underlain by bedrock (Appendix C: Photo 27). Approximately a third of all test pits encountered a sandy horizon between the B1-Horizon and bedrock (Project Soil Profile No. 5; Appendix C: Photo 28). The only item we identified was a piece of rubber; as such, no significant cultural materials were identified. Based on the findings of the sub-surface testing of a portion of Terrace 2 at PID 15166184, Colbr recommend that no further archaeological investigation is needed and that the proposed project be cleared to move forward for the exploratory well testing and drilling. Should the exploratory well testing and drilling result in the need for further development for any of the yet undisturbed four high to medium potential terraces (Appendix B: Figure 7) then further archaeological testing is recommended. Additionally, a historic brick foundation was identified within Terrace 3 of PID 15166184 during the 2019 preliminary investigation. The foundation was registered as an archaeological site (temporary site designation 2019NB010-1) and will require a Site Alteration Permit (SAP) prior to being disturbed directly. Colbr recommended in 2019 that two exploratory excavation units, 1-meter by 1-meter, one within the foundation base and one outside the predicted doorway, be completed to determine the significance of the foundation prior to direct or indirect impact during development or OMR activities (Colwell-Pasch 2019). AHB provided an SAP exemption for the exploratory well-drilling within Terrace 2, which falls within the 100-meter historical site SAP buffer, due to the completion of sub-surface archaeological testing within the area of ground disturbance with no significant cultural resources identified (Pers. Comm. Anne Hamilton August 27<sup>th</sup>, 2021).

## 6.2.3 Block 3: PID 15166184 Terrace 1 and Eastern Portion of Terrace 2

Colbr was contacted by Sorenson Engineering on behalf of the Proponent on September 24<sup>th</sup>, 2021, about conducting additional archaeological testing on PID 15166184 in order to clear the remainder of Terrace 2 (eastern portion) and to test Terrace 1 for an undisclosed number of additional exploratory wellheads (Appendix B: Figure 7 and 14). Testing was completed by Chelsea Colwell-Pasch, RPA and one crew member over two days, October 13<sup>th</sup> and 14<sup>th</sup>, 2021. 11 test pits were completed along Terrace 1 with some areas of the delineated terrace untestable due to exposed bedrock, slope, or the dry creek bed (Appendix B: Figure 14; Appendix C: Photo 29). An additional four test pits were excavated at Terrace 2 as a portion of the remainder of the terrace where testing was required had surface boulders and the dry creek bed (Appendix C: Photo 30). The maximum test pit depth for Terrace 2 was 54-centimeter DBS and out of the five additional test pits excavated, two were of Project Soil Profile No. 4 and three were of Project Soil Profile No. 5 (Appendix C: Photo 31). The maximum test pit depth for Terrace 1 was 66centimeters DBS and the test pits were predominately Project Soil Profile No. 6 which is an O horizon, followed by a brown or grey-brown silt soil with bedrock fragments (Terrace 1 is located at the base of the entire PID 15166184 slope), over a thicker layer of fragmented bedrock and finally a bedrock base (Appendix C: Photo 32). No material culture was identified or recovered during Block 3 testing. Additionally, Terrace 3 (the terraces were delineated by elevation and flatness in 2019) extended into the



SE corner of the delineated Terrace 2 PDA, elevated about 1-meter higher than the rest of Terrace 2, testing did not extend to Terrace 3 area as it holds a higher archaeological potential is where the registered historic foundation is located and has further requirements if impacted. The Proponent was informed to not go into Terrace 3 as it has yet to be cleared for archaeological resources (Appendix B: Figure 14). The SAP requirement was waived for the testing of the remainder of Terrace 2 and Terrace 1 for the same reasonings as stated in the above section, the area was archaeologically tested, and no significant resources were identified or recovered.

## 6.3 Stratigraphic Analysis

Over the course of the entirety of the AIA in 2021 over the three testing Blocks completed by Colbr, a total of six Project Soil Profiles were identified and recorded. PID 1235522 had three distinct soil profiles evident and PID 15166184 had an additional three. The Project Soil Profiles are discussed in further detail below.

## 6.3.1 Project Soil Profile No. 1

Project Soil Profile No. 1 was the predominate stratigraphy observed and recorded during Block 1 testing within PID 1235522. A total of 65 test pits were excavated during Block 1 and 59 were excavated near Well No. 10, No. 11, and No. 12. The additional six were located near Well No. 14 which was a few hundred meters to the southwest of the other wells and at a lower elevation (Appendix A: Project Plans – Part I; Appendix B: Figure 13). After the consistent O Horizon, four B Horizons were observed, an intermittent E horizon (grey silty alluvium) and a marine clay C Horizon. Horizon B1 consisted of a dark brown silty loam which was only observed in two test pits (Appendix C: Photo 18). B2 was a strong brown silt underlying a grey silty loam E horizon as seen in typical podzolized areas. There was only one TP out of the 65 that had a podzolized stratigraphy (TP #1). About 95% of all the test pits around Well No. 10, No. 11, or No. 12 had B3 Horizon under the O Horizon. B3 was a brown silty clay. About 93% had a B4 Horizon under the B3 which consisted of yellow-brown fine silty clay. Finally, all but two test pits had a mottled compacted silty clay bottom called C Horizon. Three test pits hit the water table within a clay matrix. About two of the six test pits at Well No. 14 had these similar, or near similar strata. The maximum depth of this profile was 60-centimeters with an average depth of 39-centimeters.

## 6.3.2 Project Soil Profile No. 2

Project Soil Profile No. 2 was a unique stratigraphy observed and recorded during Block 1 testing within PID 1235522. Project Soil Profile No. 2 was observed near the Well No. 14 PDA which is separated from most of the other PDAs by a few hundred meters distance and a few meters elevation (Appendix A: Project Plans – Part I; Appendix B: Figure 13). This profile had a lack of the observed B1 from Project Soil Profile No. 1 and instead had a mottled brown stratum over mottled sand and then over a dense mottled clay or C Horizon (Appendix C: Photo 23). These profiles were noticeably deeper as well with a maximum depth of 79-centimeters and average depth of 46-centimeters. About 3 of the test pits out of the six near Well No. 14 had this profile type.



## 6.3.3 Project Soil Profile No. 3

Project Soil Profile No. 3 was a single test pit stratigraphy type observed and recorded during Block 1 testing within PID 1235522. Project Soil Profile No. 3 was observed near the Well No. 14 PDA which is separated from most of the other PDAs by a few hundred meters distance and a few meters elevation (Appendix A: Project Plans – Part I; Appendix B: Figure 13). This profile was observed only in TP #64 and had a lack of the observed B1 from Project Soil Profile No. 1 and instead had a mottled brown stratum over variations of sand (mostly mottled) and then over mottled clay or C Horizon (Appendix C: Photo 24). The main difference between Project Soil Profile No. 2 and No. 3 was an additional layer of dark yellow-brown dense sand that was observed much deeper (67- to 75-centimeters DBS) over the clay which was also deeper (75- to 79-centimeters DBS). It was believed that this soil profile was within an old paleochannel as the sediments were finer, mottled and deeper than the surrounding sediments.

## 6.3.4 Project Soil Profile No. 4

Project Soil Profile No. 4 was the predominate stratigraphy observed and recorded during Block 2 and a portion of Block 3 testing within PID 15166184. A total of 29 test pits were excavated during Block 2 and all were within the western portion of Terrace 2. During Block 3, five test pits were excavated in Terrace 2 and 11 test pits were excavated along Terrace 1 (Appendix B: Figure 14). All the test pits in Terrace 2 had a consistent O Horizon, overlaying a grey-brown loamy soil in 57% of all the test pits (B1 Horizon) (Appendix C: Photo 27). Only one test pit (TP #2-12) had an E Horizon. All test pits were terminated at bedrock (R Horizon). Terrace 1 had one of the test pits with this profile.

## 6.3.5 Project Soil Profile No. 5

Project Soil Profile No. 5 was a unique stratigraphy observed and recorded during Block 2 and Block 3 testing within PID 15166184. A total of 29 test pits were excavated during Block 2 and all were within the western portion of Terrace 2. During Block 3, five test pits were excavated in Terrace 2 and 11 test pits were excavated along Terrace 1 (Appendix B: Figure 14). All the test pits in Terrace 2 had a consistent O Horizon, in 45% of the test pits in Terrace 2 there were varying B Horizons of brown silty sand or sand over the bedrock bottom Appendix C: Photo 28). All test pits were terminated at bedrock (R Horizon). Terrace 1 had 45% of the test pits with this profile.

## 6.3.6 Project Soil Profile No. 6

Project Soil Profile No. 6 was the predominate stratigraphy observed and recorded during Block 3 of Terrace 1 testing within PID 15166184. A total of 11 test pits were excavated during Block 3 in Terrace 1 (Appendix B: Figure 14). This profile had a O Horizon over intermittent layers of either soil with bedrock fragments or just bedrock fragments (R1 Horizon) over bedrock bottom. All test pits were terminated at bedrock (R Horizon) (Appendix C: Photo 32). This makes sense as Terrace 1 is at the bottom on the property on a cliffs edge overlooking the St. Croix River watershed (Appendix C: Photo 33). All loose bedrock material would eventually make its way to the cliff top by way of gravity or water/ice transport.



#### 6.4 Artifact Analysis

No significant artifacts were observed and/or recovered during any fieldwork associated with this AIA. A total of four items were recovered during Block 1 of testing, one item was recovered during Block 2 and no items were recovered during Block 3. All recovered items were photographed and catalogued however all were deaccessioned by Colbr during significance analysis.

#### 6.5 Community Engagement & Outreach

This Project was an "undertaking" under the NB's Environmental Impact Assessment Regulation (Regulation 87-83) of the *Clean Environment Act* (RSNB 1973, c. C-6). As part of an EIA, Regulation 87-83 mandates that archaeological resources be considered. Therefore, the Provincial Governments 'Duty to Consult' obligation would be triggered to identify significant archaeological resources within the PDA. No significant cultural resources were identified during monitoring, nor was there any risk or impact to potential cultural resources. The Project is also considered low archaeological potential by not meeting the potentiality thresholds within the Archaeological Guidelines (AHB 2012); therefore, the Peskotomuhkati Nation at Skutik were not contacted by Colbr for this Project.



### 7.0 RESOURCE SIGNIFICANCE AND INTEGRITY VALUE

No significant archaeological resources were identified within the PDA during the preliminary investigation or the sub-surface testing strategies completed by Colbr in 2021. The archaeological sensitivity of the area immediately surrounding the PDA remains high because of the location inside of the 80-meter high to medium potential watercourse buffer, the lack of prior ground disturbance outside of the PDA, and the PDA is situated on a Holocene or paleoshoreline (Appendix B: Figures 3 and 4). Archaeological Testing of the PDA was negative for significant cultural material. For this reason, the potential for significant cultural resources to be present within the PDA is low; as such, no further archaeological investigations are recommended before the commencement of this Project unless the areas where testing was avoided are to be impacted or the scope of work increases. Should the project plans expand beyond the use of the current construction limits (and areas tested), further AIA investigations may be required.



### 8.0 IMPACT IDENTIFICATION AND ASSESSMENT

#### 8.1 Direct Impact Identification and Assessment

As a result of the preliminary survey archaeological sub-surface testing of the PDA throughout 2021, there were no artifacts, features, or structures identified within the Project Areas. Additionally, there were no observed prior ground disturbances, outside of the areas identified in 2019, which would have likely disrupted and/or removed any significant cultural materials. Should artifacts be present within the PDA, they would likely be in in the undisturbed natural stratigraphy outside of the tested and provided construction footprints. Due to the results of the testing strategy, future Operation, Maintenance, and Rehabilitation (OMR) activities have negligible potential to impact significant cultural materials within the tested PDA.

### 8.2 Indirect Impact Identification and Assessment

There have been four documented archaeological sites within a 5-kilometer radius of the PDA (Table 1), all of which contain a pre-contact component. Additionally Isle de St. Croix is also federally protected and within the radius. None of these documented resources will be impacted by the proposed Project except the historic brick foundation within the PDA which has yet to be investigated for significance and the impact has yet to be determined by the Proponent (Table 2). Exploratory mitigation is required to determine the significance value of the foundation and consultation with the Proponent and AHB is required to determine the next steps once significance is known.

Borden No.	Site Name	Period	Direction from PDA & Distance	Impact Identification
BhDs-3	Hills Point Depression Site	Multi- component	NW 3.48-km	No Impact
BhDs-1	Oak Point Site	Precontact	NW 3.68-km	No Impact
BhDs-6	Sand Point Site	Precontact	S 2.05-km	No Impact
2019NB010- 1 (temporary)	St. Croix Foundation Site	Historic	Within PDA	Impact to be Determined
N/A	Isle de St. Croix International Historic Site	Historic	SW 2.5-km	No Impact

#### Table 2: Determination of Project's Impact on Archaeological Sources Outside of the PDA



# 9.0 CONCLUSION AND RECOMMENDATIONS

A preliminary investigation of PID 1235522 identified high archaeological potential for a portion of a water prospection project in Bayside, New Brunswick. Subsequent archaeological sub-surface testing of most of that PDA took place in July 2021, to determine the presence of archaeological resources and observe any significant prior ground disturbance within the PDA. Further sub-surface testing was requested at PID 15166184, which was surveyed by Colbr in May 2019 and determined to be high potential albeit previously disturbed by the installation of infrastructure and drilled wells, and testing occurred in two Blocks, once for the western portion of Terrace 2 and then the rest of Terrace 2 and all of Terrace 1. No significant cultural material was observed or recovered at either PID during testing. PID 15166184 has a registered historic brick foundation that will require further investigation to determine significance as well as additional testing should construction plans move ahead. The immediate area is still considered high archaeological sensitivity due to its distance away from watercourses, the presence of a paleoshoreline, and lack of prior ground disturbance. Any significant cultural materials could remain in areas undisturbed outside of the construction limits, and OMR activities can potentially impact cultural materials, if present, in the areas not tested in 2021 or identified in 2019. Should any land be disturbed or permanently covered during construction outside of the current project limits, additional AIA investigations will be required, especially at PID 1235522 where the well pads need testing and at PID 15166184 where Terraces 3 & 4 need tested if impacted (on 10-meter grids) and the historic foundation needs further AIA investigation. The outstanding work required for the projects associated with the well prospection and Post-Smolt Facility are as follows:

- Terrace 3 sub-surface testing (PID 15166184) 50 test pits on 10-meter grid
- Terrace 4 sub-surface testing (PID 15166184) 80 test pits on 10-meter grid
- SAP for Foundation (PID 15166184) 30-day consultation required by AHB
- Two foundation exploratory excavation units on Terrace 3 (PID 15166184)
- Five drill pad installations sub-surface testing (PID 1235522) about 31 test pits on 5-meter grid

No significant material culture was identified or recovered during the archaeological sub-surface testing strategy. Further archaeological investigation is required before the commencement of construction on areas where the testing was incomplete or not initiated as of yet. However, future work may require additional AIA investigations if work were to occur outside of the area provided, identified or tested.

Note: In alignment with the New Brunswick *Heritage Conservation Act* (2010), should any cultural resources be accidently identified during construction (including but not limited to, artifacts, structures, and/or features) all work must stop and ASB is to be contacted immediately to determine appropriate mitigation measures. Furthermore, in the event that human remains are accidently uncovered, all work must stop and the RCMP or municipal police force must be informed immediately in adherence to Section 182(b) of the *Criminal Code of Canada* and Section 11 of the *Heritage Conservation Act* (2010). Consultation with AHB, the Coroner's Office and the Chief Medical Officer of New Brunswick may also be required.



## 10.0 REFERENCES CITED

Abbe Museum. 2021. *About the Wabanaki Nations*. Electronic Document from: https://www.abbemuseum.org/about-the-wabanaki-nations, accessed March 15, 2021.

Archaeological and Heritage Services Branch (AHB). 2012. *Guidelines and Procedures for Conducting Professional Archaeological Assessments in New Brunswick*. Heritage and Archaeological Services Branch, Department of Tourism, Heritage and Culture. July 31, 2012.

Bonnichsen, R., G. L. Jacobson Jr., R. B. Davis, and H. W. Borns, Jr. 1985. *The Environmental Setting for Human Colonization of Northern New England and Adjacent Canadian Late Pleistocene Times*. In Late Pleistocene History of Northeastern New England and Adjacent Quebec, Special Paper 197, edited by H. W. Borns, Jr., P. LaSalle, and W. B. Thompson, pp. 151-159. Geological Society of America.

Canadian Heritage Information Network (CHIN) 2021. *BORDEN NUMBER – Humanities*. Electronic document from: https://app.pch.gc.ca/application/ddrcip-chindd/field\_detailler\_terme-term\_field\_detail.app?lang=en&qlang=en&rID=1025&fID=2&fl=GR&dd=sh-hs&tne=ARCHAEOLOGICAL+SITE+FIELDS&tnf=ZONES+RELATIVES+AUX+SITES+ARCH%C3%89OLOGIQUES &pID=1&pID1=1, accessed June 24, 2021.

Canadian Heritage River System (CHRS) 2021. St. Croix River. Electronic document from: St. Croix River, New Brunswick | Canadian Heritage Rivers System (chrs.ca), accessed January 18, 2022.

Cwynar, L. C., A. J. Levesque, F. E. Mayle, and I. Walker. 1994. *Wisconsinan Late-Glacial Environmental Change in New Brunswick: A Regional Synthesis*. In Journal of Quaternary Science 9(2):161-164.

Department of Natural Resources (DNR) 2008. *Bedrock Geology of New Brunswick. Minerals, Policy and Planning Division. Map NR-1* (2008 Edition) Scale 1:500 000 (Revised December 2008).

FB Environmental. 2008. St. Croix River. State of the Watershed Report. International St. Croix River Watershed Board, International Joint Commission. Accessed on 05 April 2018 at http://ijc.org/files/publications/watershed\_report.pdf.

Government of New Brunswick (GNB) (comp.). 2018. 1m\_utm19\_e\_17\_100. *NB 2018 LiDAR AOI 1*, 1st Edition [Geospatial Data, Remote-Sensing LiDAR]. Government 6of New Brunswick. Accessed on June 24th, 2021 at https://geonb.snb.ca/nbdem/.

Parks Canada. 2019. *Saint Croix Island International Historic Site*. Electronic Document from: https://www.pc.gc.ca/en/lhn-nhs/nb/stcroix, accessed March 29th, 2019.

Parks Canada 2021. *Canada's Historic Places: St. George Gorge at First Falls*. Electronic Document from: https://www.historicplaces.ca/en/rep-reg/place-lieu.aspx?id=6732, accessed March 15th, 2021.

Rayburn, A. 1975. *Geographical Names of New Brunswick*. Toponymy Study 2, Surveys and Mapping Branch, Department of Energy, Mines and Resources, Canadian Permanent Committee on Geographical Names, Ottawa.

Seaman, A.A. 2006. A New Interpretation of the Late Glacial History of Central New Brunswick: the Gaspereau Ice Centre as a Younger Dryas Ice Cap. In *Geological Investigations in New Brunswick for* 



2005, ed. G.L. Marin. New Brunswick Department of Natural Resources; Minerals, Policy and Planning Division, Mineral Resources Report 2006-3, pp. 1–36.

Suttie, B., M. A. Nicholas, J. S. Jeandron, G. R. Aylesworth, A. B. Brzezicki, and A. C. Hamilton. 2013. *Recent Research on Four Sites Spanning 13,000 years from Southwestern New Brunswick, Canada*. Canadian Archaeological Association Newsletter Vol. 31 Issue 1.

Wicklund, R. E. and K. K. Langmaid. 1953. *Soil Survey Report of Southwestern New Brunswick: Fourth Report of the New Brunswick Soil Survey*. Canada Department of Agriculture: Fredericton, NB.

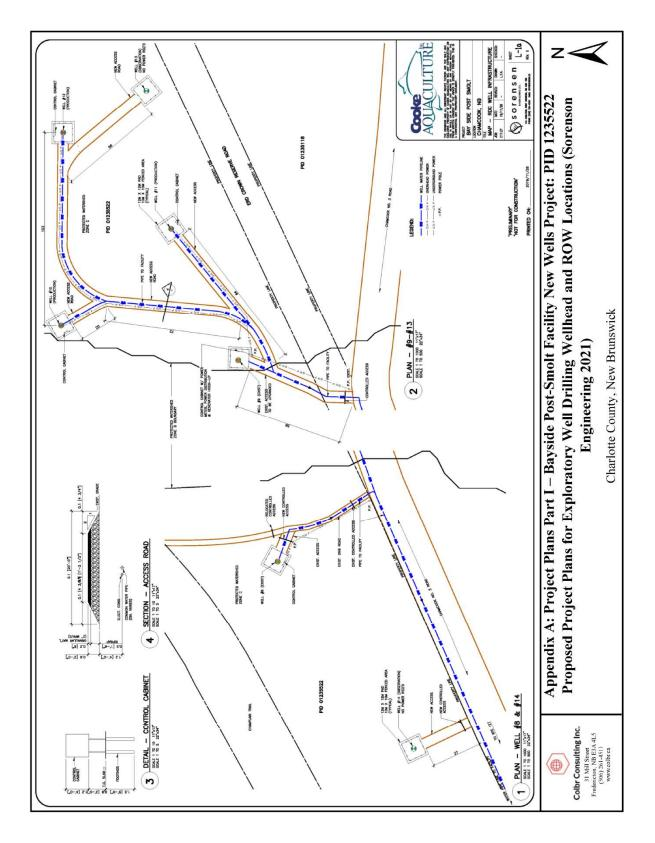
Zelazny, Vincent F. 2007. *Our Landscape Heritage: The Story of Ecological Land Classification in New Brunswick*. Department of Natural Resources, Province of New Brunswick: Fredericton.

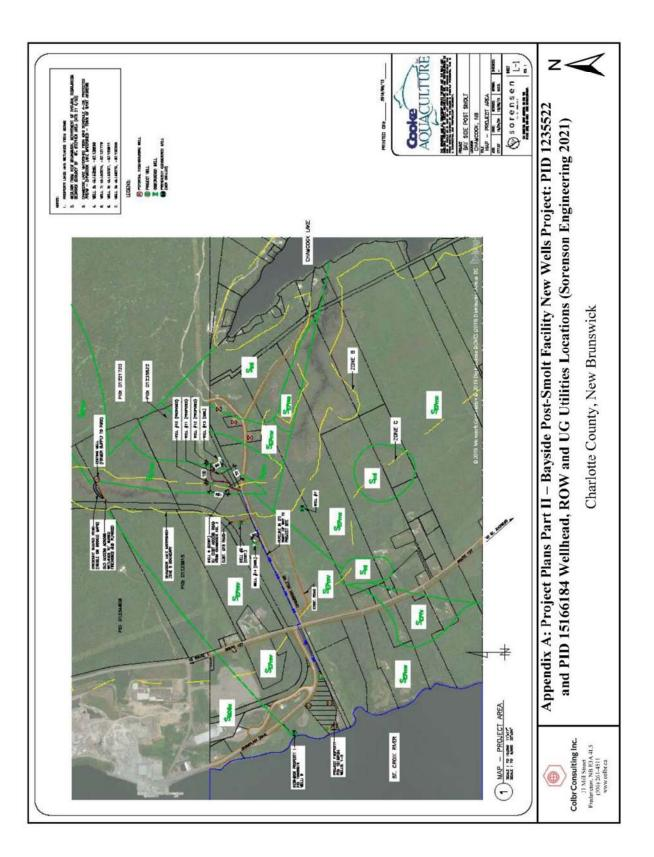


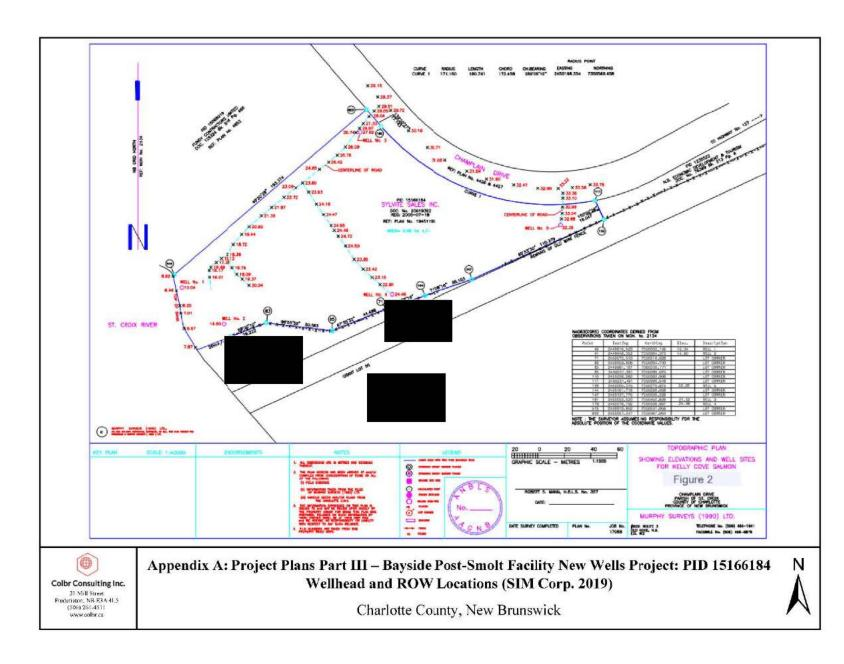



Appendix A: Project Plans





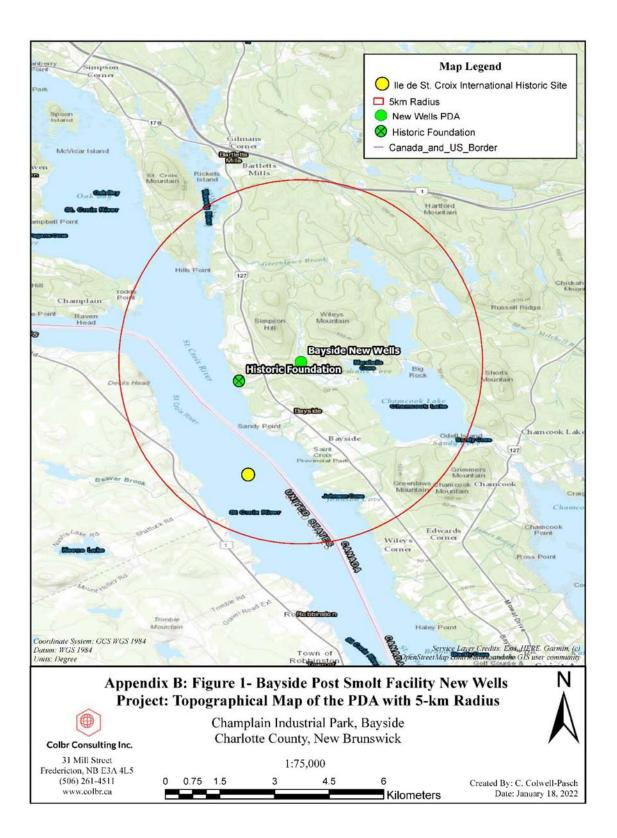


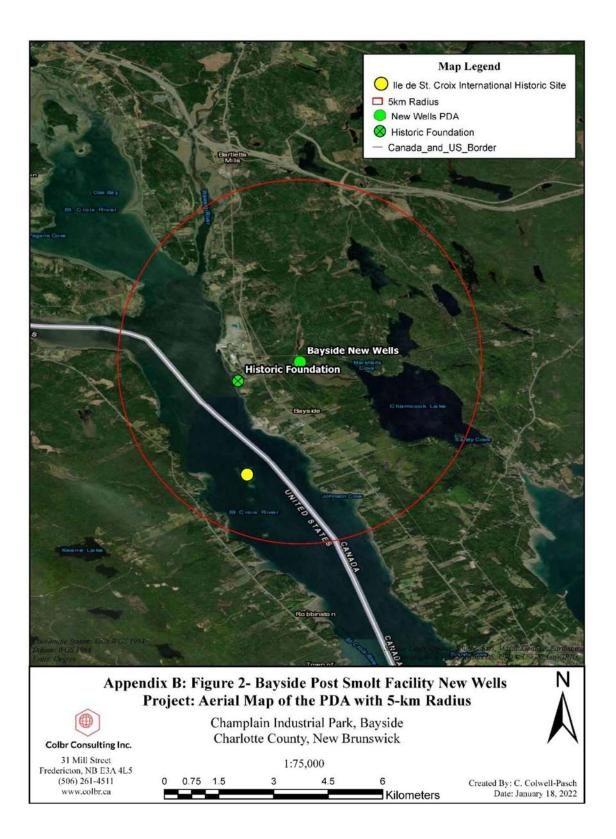




Appendix B: Figures

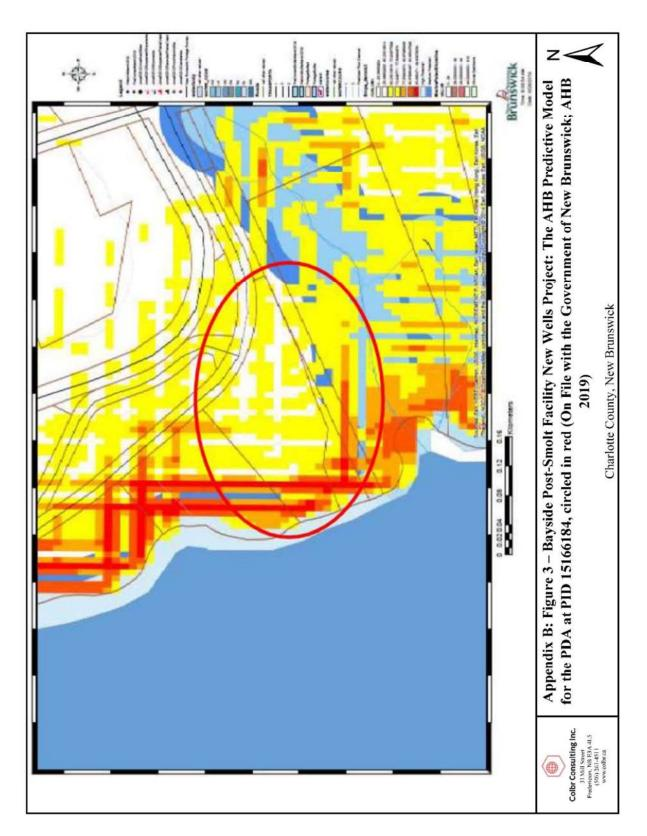


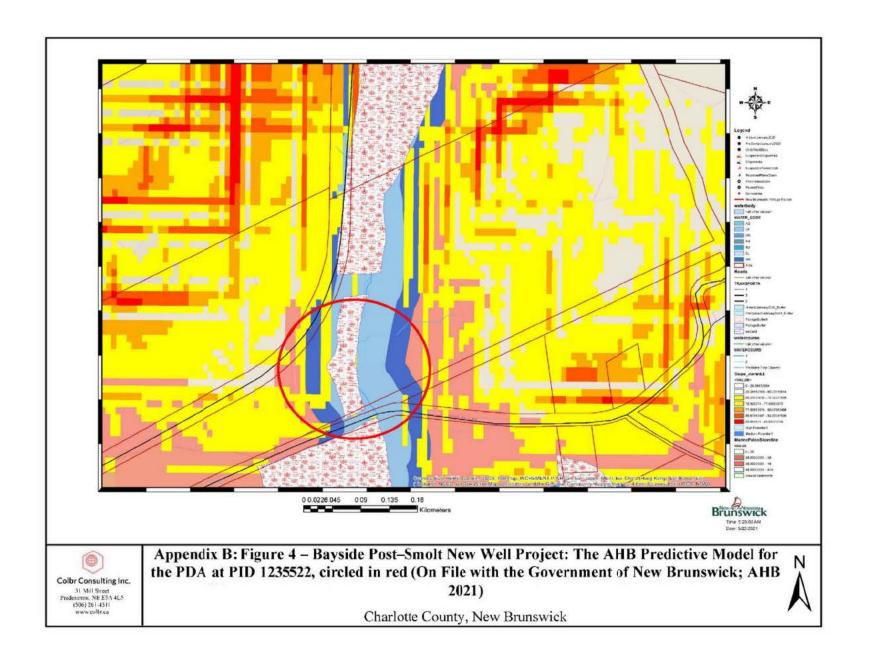












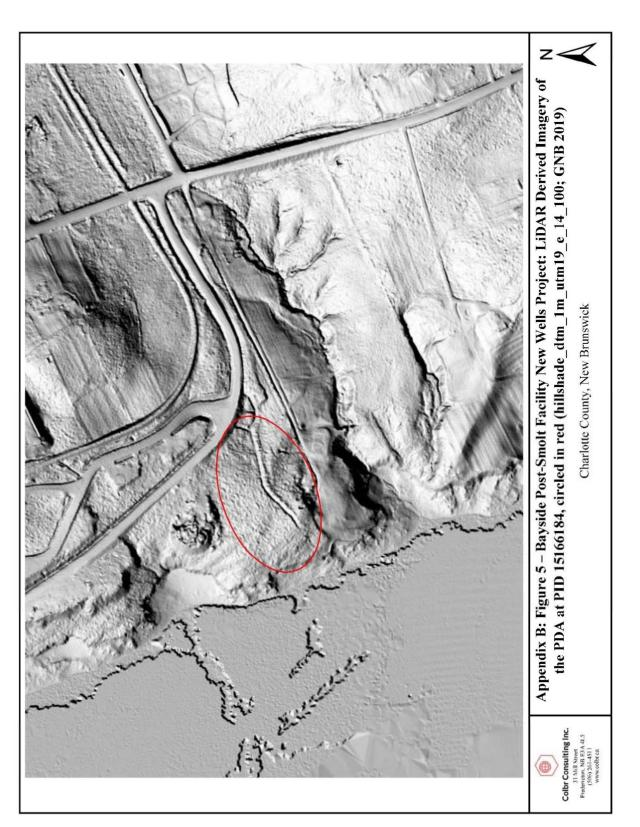
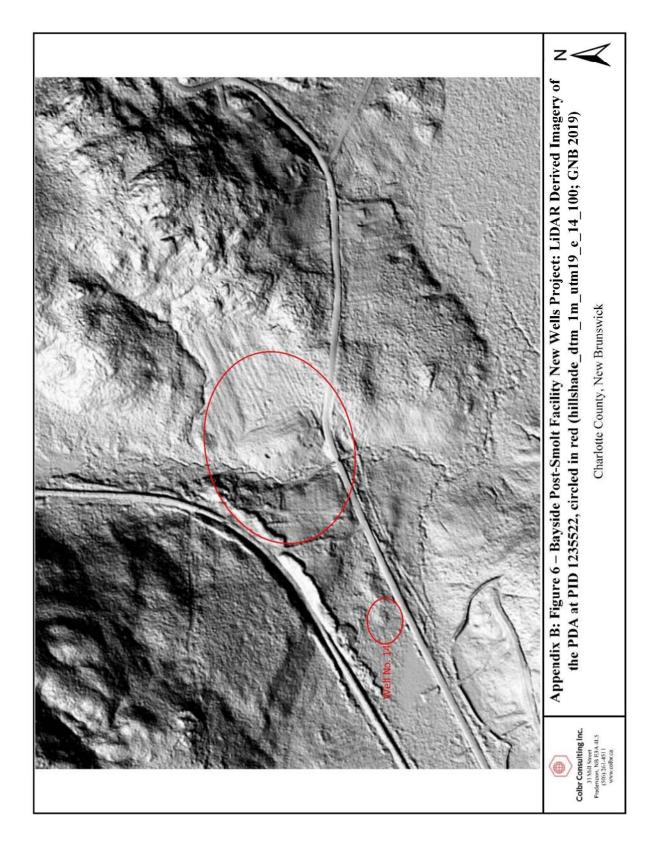


Figure 5: LiDAR Imagery of the PDA at PID 15166184



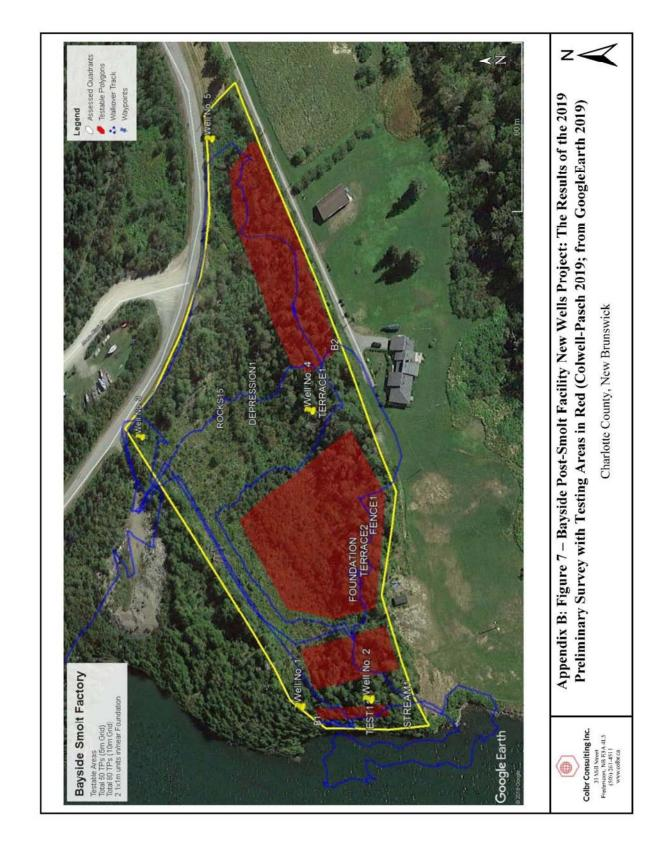
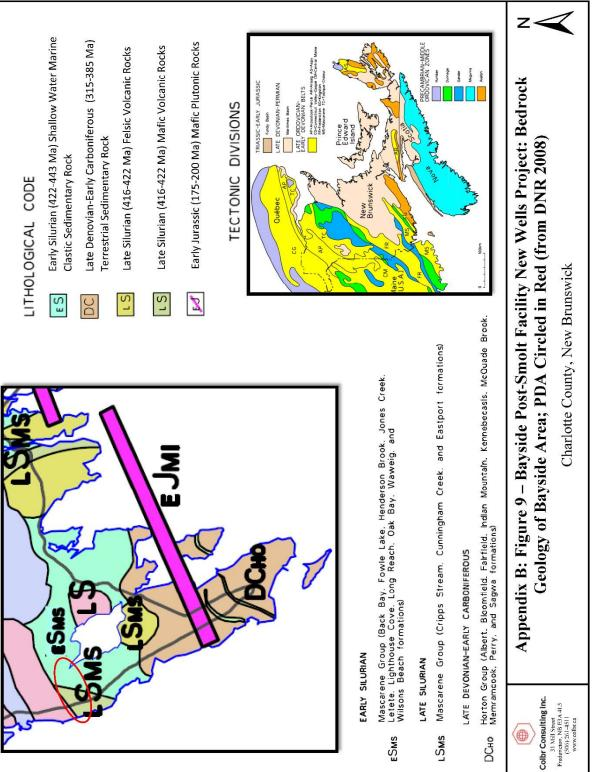



Figure 9: Bedrock Geology of the PDA







Archaeological Impact Assessment AFRP: 2021NB049 & 2021NB050





### Appendix B: Figure 11 – Bayside Post-Smolt New Wells Project: Historic Aerial Photograph of the PDA (red) and vicinity c. 1945 (1945-A8364-053 On file with Government of New Brunswick)



Bayside Charlotte County, New Brunswick


Colbr Consulting Inc. 31 Mill Street Fredericton, NB E3A 4L5 (506) 261-4511 www.colbr.ca

Scale 1:10,000

Created by: C. Colwell-Pasch Date: January 20, 2022

Figure 12: Historic Aerial Photo of the PDA c. 1976





Colbr Consulting Inc. 31 Mill Street Fredericton, NB E3A 4L5 (506) 261-4511 www.colbr.ca Bayside Charlotte County, New Brunswick

Scale 1:10,000

Created by: C. Colwell-Pasch Date: January 20, 2022

Figure 13: Archaeological Test Pit Results Map of PDA at PID 1235522

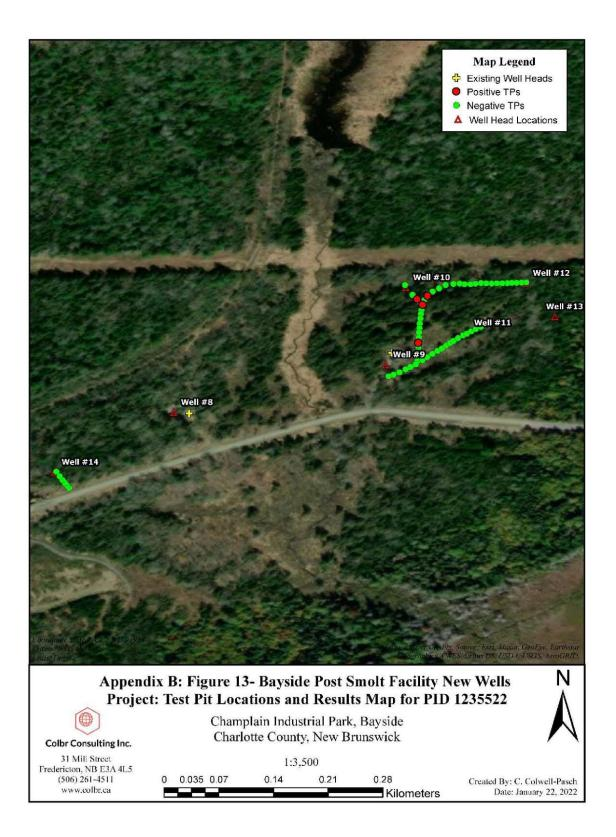
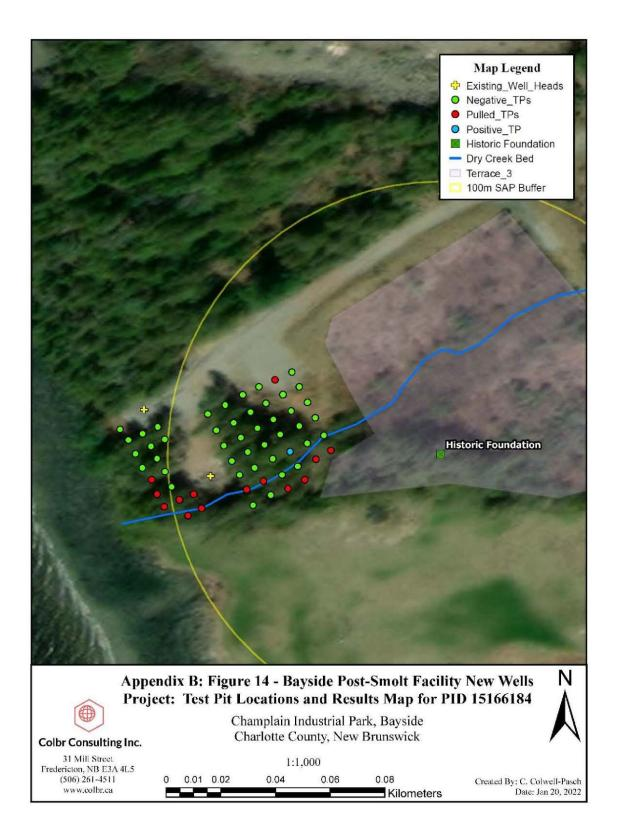



Figure 14: Archaeological Test Pit Results Map of PDA at PID 15166184





Appendix C: Photos





Photo 1: Terrace 1 identified during the 2019 preliminary survey of PID 15166184.



Photo 2: Terrace 2 identified during the 2019 preliminary survey of PID 15166184.





Photo 3: Terrace 3 identified during the 2019 preliminary survey of PID 15166184.



Photo 4: Historic foundation identiied on Terrace 3 during the 2019 preliminary survey of PID 15166184.





Photo 5: Terrace 4 identified during the 2019 preliminary survey of PID 15166184.



Photo 6: The existing Well No. 8 wellhead and pad on PID 1235522.



Photo 7: The existing Well No. 8 ROW on PID 1235522.





Photo 8: The existing Well No. 9 wellhead and pad on PID 1235522.



Photo 9: The existing Well No. 9 ROW on PID 1235522.



Photo 10: The PDA level conditions near Well No. 10 on PID 1235522.





Photo 11: The PDA level conditions near Well No. 11 on PID 1235522.



Photo 12: The PDA level conditions near Well No. 12 on PID 1235522.





Photo 13: The PDA sloped conditions near Well No. 12 on PID 1235522.



Photo 14: The PDA sloped conditions near Well No. 13 on PID 1235522.





Photo 15: The PDA level conditions near Well No. 14 on PID 1235522.



Photo 16: The ditch off Chamcook No. 3 Road near Well No. 14 on PID 1235522.





Photo 17: The Test Pit (TP) profile of the Well No. 12 wellhead TP.



Photo 18: The Project Soil Profile No. 1 from TP #02 at Well No. 12.



Photo 19: CAT #2 - White refined earthenware recovered from TP #18 at the Well No. 12 ROW PDA.



Photo 20: The Project Soil Profile No. 1 from TP #29 at Well No. 10.





Photo 21: CAT #1 - Blue glazed ceramic sherd recovered from TP #25 at the Well No. 10 PDA.



Photo 22: The Project Soil Profile No. 1 from TP #45 at Well No. 11.





Photo 23: The Project Soil Profile No. 2 from TP #61 at Well No. 14.



Photo 24: The Project Soil Profile No. 3 from TP #64 at Well No. 14.





Photo 25: Sub-surface testing during Block 2 AIA work at PID 15166184 Terrace 2.



Photo 26: The dry creek bed to the east/southeast of Terrace 2 on PID 15166184.





Photo 27: The Project Soil Profile No. 4 from TP # at Terrace 2 during Block 2 on PID 15166184.



Photo 28: The Project Soil Profile No. 5 from TP # at Terrace 2 during Block 2 of PID 15166184.





Photo 29: The portion of Terrace 1 durng Block 3 that is not testable on PID 15166184.



Photo 30: The portion of Terrace 2 durng Block 3 that is not testable on PID 15166184.





Photo 31: TP #T2-34 profile during Block 3 testing of PID 15166184.



Photo 32: The Project Soil Profile No. 6 from TP #T1-11 at Terrace 1 during Block 3 of PID 15166184.





Photo 33: The cliff at Terrace 1 from the St. Croix River shoreline.



This page has been intentionally left blank.

