## **APPENDIX A**

Figures

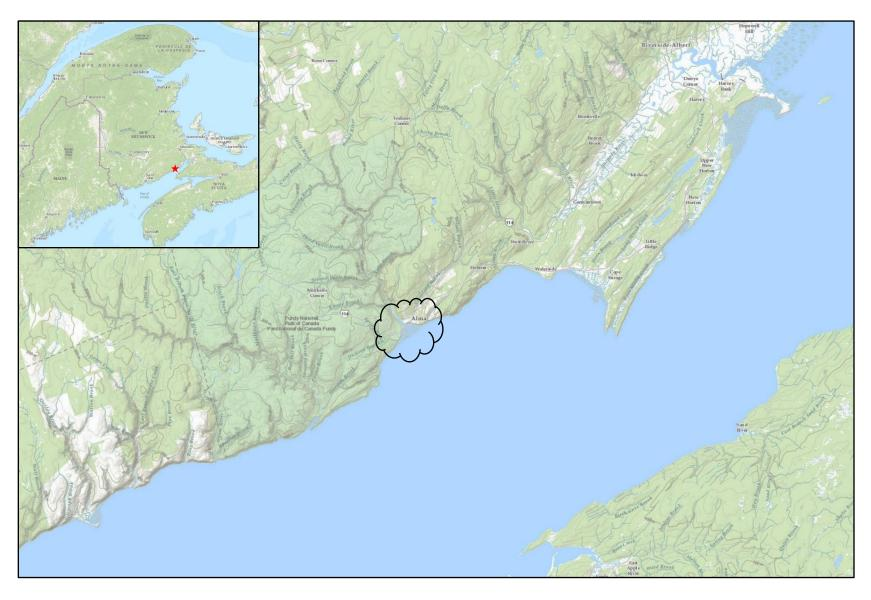


Figure 1: Topographic map indicating proposed project site, Alma DFO-SCH, Albert County, New Brunswick



Figure 2: South Breakwater at Alma DFO-SCH, Albert County, New Brunswick




Figure 3: South Breakwater at Alma DFO-SCH, Albert County, New Brunswick




Figure 4: East Breakwater at Alma DFO-SCH, Albert County, New Brunswick



Figure 5: East Breakwater at Alma DFO-SCH, Albert County, New Brunswick

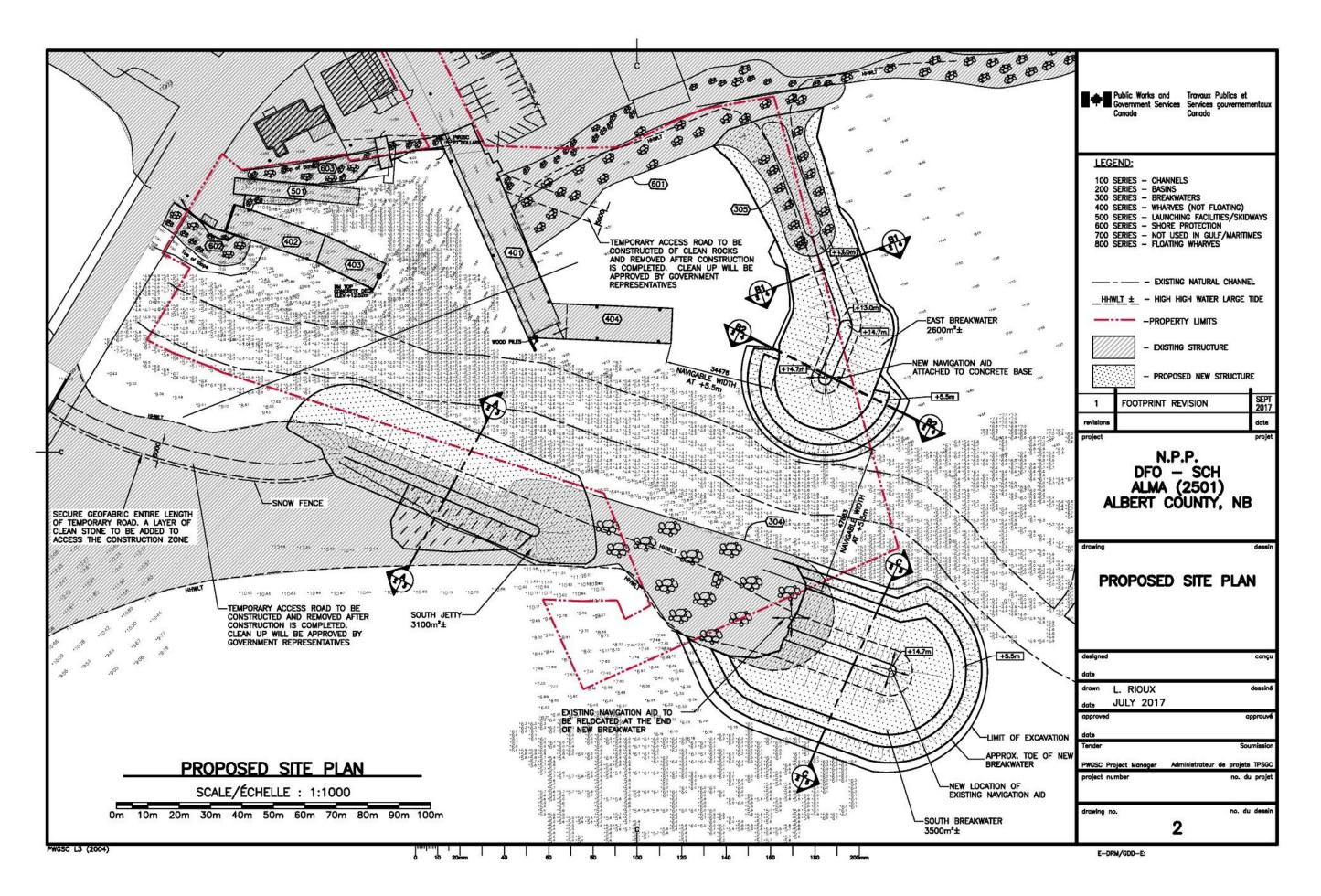


Figure 6: Site plan showing proposed breakwaters extentions at Alma DFO-SCH, Albert County, New Brunswick